











Roanoke Valley Area METROPOLITAN PLANNING ORGANIZATION

Transportation Improvement Program (TIP) FY 2006-2010









newva



APPROVED September 25, 2007

Amended

December 6, 2007

November 6, 2007 January 31, 2008 April 1, 2008 April 29, 2008 May 15, 2008 June 16, 2008

Adjusted

Disclaimer

This Transportation Improvement Program (TIP) was prepared by the Roanoke Valley-Alleghany Regional Commission (RVARC) on behalf of the Roanoke Valley Area Metropolitan Planning Organization (RVAMPO) in cooperation with the Federal Highway Administration (FHWA), the Federal Transit Administration (FTA), Virginia Department of Transportation (VDOT), the Virginia Department of Rail and Public Transit (VDRPT), the Greater Roanoke Transit Company (GRTC), and the United Human Transportation Services Inc. (RADAR). The contents of this report reflect the views of the staff of the Roanoke Valley Metropolitan Planning Organization (MPO). The MPO staff is responsible for the facts and accuracy of the data presented herein. The contents do not necessarily reflect the official views or policies of the FHWA, FTA, VDOT, VDRPT or RVARC. This report does not constitute a standard, specification, or regulation. FHWA, FTA, VDOT, or VDRPT acceptance of this report as evidence of fulfillment of the objectives of this planning study does not constitute endorsement/approval of the need for any recommended improvements nor does it constitute approval of their location and design or a commitment to fund any such improvements. Additional project level environmental impact assessments and/or studies of alternatives may be necessary.

RVAMPO FY 2006-10 Transportation Improvement Program (TIP)

Table of Contents

Purpose of the TIPP	age 1
Interstate ProjectsP	age 5
Primary Highway ProjectsPa	ge 28
Urban Roadway ProjectsPa	ge 37
Secondary Roadway ProjectsPa	ge 61
Miscellaneous ProjectsPa	.ge 77
Rail ProjectsPag	e 101
Transportation Enhancement ProjectsPag	e 109
Valley Metro (Greater Roanoke Transit Company)Pag	e 119
RADAR (United Human Services Transportation System, INC)Pag	e 120
FY 2009-2010 AddendumPag	e 122
Appendix	
Resolutions	e A-1
AmendmentsPag	e B-1
AdjustmentsPag	e C-1

Purpose of the TIP

What is the TIP?

The TIP is a list of all transportation projects receiving federal funding in Roanoke Valley Area Metropolitan Planning Organization (RVAMPO) region. The Transportation Improvement Program (TIP) represents the transportation priorities for implementing the region's RVAMPO Long-Range Transportation Plan 2025. The Long-Range Transportation Plan documents the future development of the transportation system. For a community or agency to receive federal highway or transit funds, the project must first be in the Long-Range Transportation Plan. To get in the TIP highway related projects usually pass through the Virginia Department of Transportation's (VDOT), Six Year Improvement Program. Public Transit related projects usually pass through the Virginia Department of Rail and Public Transit (VDRPT) and the respective transit providers.

Who approves the TIP?

The RVAMPO Policy Board approves the final TIP. In this way, the RVAMPO plays a role in a "Check and Balance" system concerning federal transportation funds. You may remember the term "Check and Balance" from your middle school or high school days referring to the interaction of the Legislative, Judicial and Executive branches of government. The "Check and Balance" system that the TIP participates in concerns the interaction of the Federal, State and Local/Regional levels of government. The Long-Range Transportation Plan constrains federal transportation funds to general categories such as "Primary Highways" and to general projects such as "Construction on Route 460". Funds can also be constrained to other general categories such as pedestrian improvements, spot improvements and/or intelligent transportation systems (ITS). When it comes time to spend (obligate) those funds the TIP programs the funds to specific projects over a three-year horizon. A shorthand way to think about this is that the Long-Range Plan sets aside funds over the long term, and the TIP spends some of those funds in the short-term. The MPO Policy board must approve both the Long-Range Transportation Plan and the TIP for the federal funds to be spent.

What's in the TIP? The TIP contains transportation projects for the years 2006 through 2010.

What's not in the TIP? The TIP database is limited in the amount of information available for each project. The database does not include engineering details or the exact location of all the projects. Some projects or programs are of such a general nature that specific locations are omitted. Specific construction schedules are not included. Please contact the project sponsor directly for more information. TIP is capital-improvement oriented; therefore, you will not find information on day-to-day operating and maintenance activities of the cities, county secondary systems or VDOT.

What are "Project Obligations"?

A good way to think of "obligations" is as setting up a checking account for a specific purpose and then making an initial deposit. In order to begin work on any phase of a transportation project, federal funds must be obligated. This means that the money is set aside for that particular piece of work, and then can be used to pay bills. The project expenses may be bills from a design consultant, a construction contractor, or payroll costs for Virginia Department of Transportation (VDOT) employees working on the project.

Do Project Obligations Mean the Work is Underway?

This is not always the case. Project accounts are set up, particularly for the initial phases of a project, to enable the work. It may take a while, for example, to select and hire a design consultant, and have them actually begin work.

Organization of this Document

The TIP is organized by listing one, two or three projects on a page in the following format.

ROUTE: 0081 UPC NO.: 16591 REPORT NOTE:		TO 8 LANE	FO S	,	PROGRAM Inters			PO Area oanoke
STREET NAME:							EST.	SCHEDULE
JURISDICTION:	Roanoke County					PE	10,578	Underway
DESCRIPTION:	FROM: 0.047 MILE NORTH O	F BUTT				RW	0	N/A
	HALLOW ROAD (ROUTE 641) MP 135.9	9;			CN	0	N/A
	TO: 0.200 MILE NORTH OF G AVENUE (ROUTE 635)MP 13					TO	10,578	
SCOPE OF WORK PROJECT LENGT	INFOOTO THE ETHING							
	H: 2.5660 MI							
PROJECT LENGT	H: 2.5660 MI SOURCE: IM/NH	JIRED ALL	OCATIOI	NS (000's)				REQ'D AFTER
PROJECT LENGT	H: 2.5660 MI SOURCE: IM/NH	JIRED ALL	<u>.OCATIOI</u> FY2008	NS (000's) FY2009	FY2010	FY2011	FY2012	REQ'D AFTER
PROJECT LENGT PRINCIPAL FUND	H: 2.5660 MI SOURCE: IM/NH				FY2010 0	FY2011 0	FY2012 0	REQ'D AFTER 2011
PROJECT LENGT PRINCIPAL FUND Fund Sources	H: 2.5660 MI) SOURCE: IM/NH REQU Prev. Alloc	FY2007 0	FY2008	FY2009 0				
PROJECT LENGT PRINCIPAL FUND Fund Sources Interstate	H: 2.5660 MI) SOURCE: IM/NH REQU Prev. Alloc	FY2007 0	FY2008 0	FY2009 0				
PROJECT LENGT PRINCIPAL FUND Fund Sources Interstate Fund Sources	H: 2.5660 MI) SOURCE: IM/NH REQU Prev. Alloc	FY2007 0	FY2008 0 TIONS (00	FY2009 0 00's)	0	0	0	
PROJECT LENGT PRINCIPAL FUND Fund Sources	H: 2.5660 MI SOURCE: IM/NH REQU Prev. Alloc 2,513	FY2007 0	FY2008 0 TIONS (00 Match	FY2009 0 00's) Previous	0 FY2006	0 FY2007	0 FY2008	

From time to time it will become necessary to amend or adjust the TIP to reflect changing costs or changing availability of federal funds. An *amendment* involves a significant (usually greater than 10%) change in a current project or the addition of a new project to

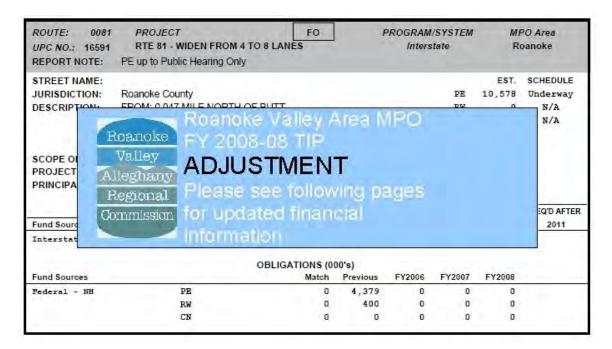
http://www.co.dutchess.ny.us/CountyGov/Departments/Planning/2004ProjectObligations.pdf

_

¹ This and other portions of narrative are based on: Poughkeepsie-Dutchess County Transportation Council "Where the Federal Transportation Dollars are Spent: Annual Listing of Project Obligations FFY 2004 October 1, 2003 to September 31, 2004.

the TIP. A TIP amendment follows a formal public involvement process including an advertised 30-day public comment period and an advertised public hearing. An **adjustment** involves a minor administrative or technical correction that is due to slight fluctuations in funding or costs. An adjustment can be handled by MPO staff following a procedure established and signed by FHWA, VDOT and RVAMPO and does not involve an advertised public comment period or advertised public hearings.

When a project is amended or adjusted the original project information will be overlaid with a stamp in the following manner:



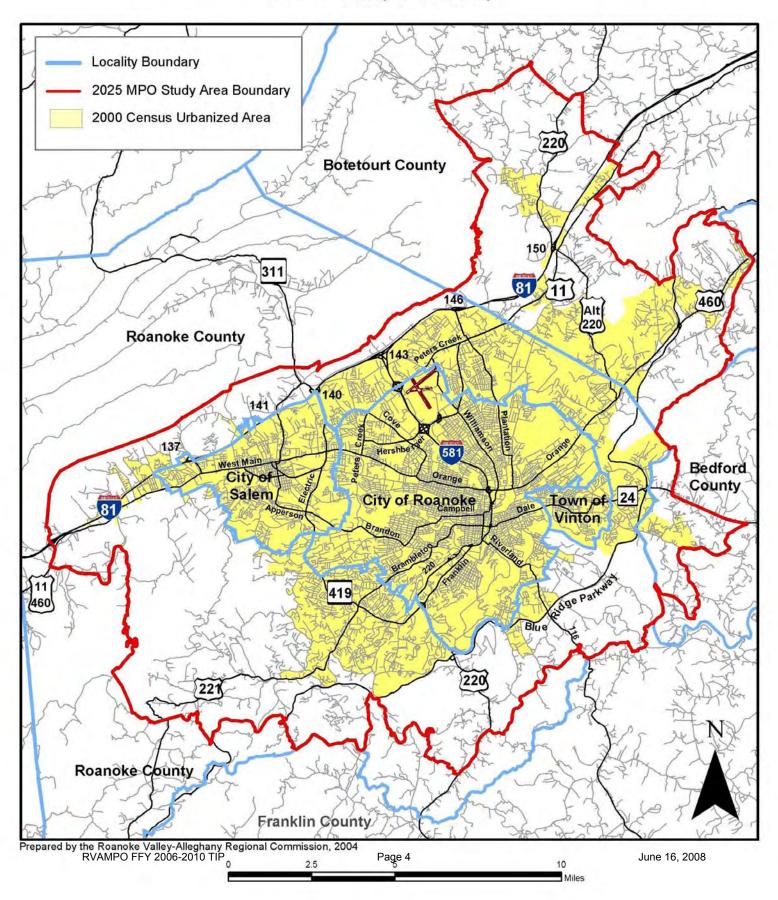
The updated project information will appear on the next page. If the original project appears on Page 6 of the TIP the updated information will appear on Page 6-A. If the same project is amended and/or adjusted several times the page numbers will follow the following pattern 6-A, 6-B, 6-C, 6-D etc. This way each project will retain the basic page number that it started with in the originally adopted TIP.

Geographic Area Covered by the TIP

(See Next Page)

Roanoke Valley Area Metropolitan Planning Organization (MPO)

2025 MPO Study Area Boundary



ROUTE: 0073 UPC NO.: 16596 REPORT NOTE:	ALIGNMEN	ROPOSED COR IT / - Development				PROGRAM Inters			PO Area oanoke
STREET NAME:								EST.	SCHEDULE
JURISDICTION:	Salem District-	wide					PE	11,900	Underway
DESCRIPTION:		OKE; TO: NORT	TH CAROL	INA			RW	0	N/A
	STATE LINE						CN	0	N/A
	07110150						TO	11,900	
SCOPE OF WORK: PROJECT LENGTH		INLY							
PRINCIPAL FUND	SOURCE: H	IPD/NH							
		REQU	JIRED ALL	OCATION	NS (000's)				REQ'D AFTER
Fund Sources		Prev. Alloc	FY2007	FY2008	FY2009	FY2010	FY2011	FY2012	2011
TEA-21 High Prior	rity Funds	12,621	0	0	0	0	0	0	
			OBLIGA ⁻	TIONS (00	0's)				
Fund Sources				Match	Previous	FY2006	FY2007	FY2008	
Federal - HPD	P	Έ		1,913	6,332	1,319	0	0	
	R	w.		0	0	0	0	0	
	C	!N		0	0	0	0	0	
Federal - NH	P	E		467	1,869	0	0	0	
	R	.W		0	0	0	0	0	
	С	'N		0	0	0	0	0	
Federal Total	P	Έ		2,380	8,201	1,319	0	0	
	R	W		0	0	0	0	0	
	-								

ROUTE: 0081 UPC NO.: 16591 REPORT NOTE:	PROJECT RTE 81 - WIDEN FROM 4 TO PE up to Public Hearing Only	TO 8 LANE	FO S		PROGRAM Inters			PO Area oanoke
STREET NAME:							EST.	SCHEDULE
JURISDICTION:	Roanoke County					PE	10,578	Underway
DESCRIPTION:	FROM: 0.047 MILE NORTH O	F BUTT				RW	0	N/A
	HALLOW ROAD (ROUTE 641) MP 135.9	9;			CN	0	N/A
	TO: 0.200 MILE NORTH OF G	OODWIN				TO	10,578	
	AVENUE (ROUTE 635)MP 13	8.6						
SCOPE OF WORK PROJECT LENGTI	. IIII IOON TINDENING							
PRINCIPAL FUND								
	SOURCE: IM/NH	JIRED ALI	_OCATION	NS (000's)				REQ'D AFTER
	SOURCE: IM/NH	JIRED ALI FY2007	OCATION	NS (000's) FY2009	FY2010	FY2011	FY2012	REQ'D AFTER
PRINCIPAL FUND	SOURCE: IM/NH				FY2010 0	FY2011 0	FY2012 0	
PRINCIPAL FUND Fund Sources	SOURCE: IM/NH REQU Prev. Alloc	FY2007 0	FY2008	FY2009 0				
PRINCIPAL FUND Fund Sources	SOURCE: IM/NH REQU Prev. Alloc	FY2007 0	FY2008 0	FY2009 0				
Fund Sources Interstate	SOURCE: IM/NH REQU Prev. Alloc	FY2007 0	FY2008 0 TIONS (00	FY2009 0	0	0	0	
Fund Sources Interstate Fund Sources	SOURCE: IM/NH REQU Prev. Alloc 2,513	FY2007 0	FY2008 0 TIONS (00 Match	FY2009 0 0's) Previous	0 FY2006	0 FY2007	0 FY2008	

ROUTE: 0081 UPC NO.: 16593 REPORT NOTE:	PROJECT RTE 81 - WID PE up to Public H		ΓΟ 8 LANE	FO S		PROGRAM Inters			PO Area panoke
DESCRIPTION:		OUTE 581 ME TH OF ROUT	P 144.5; TC				PE RW <u>CN</u> TO	EST. 9,853 0 0 9,853	SCHEDULE Underway N/A N/A
		REQU	JIRED ALL	OCATIO	NS (000's)				REQ'D AFTER
Fund Sources		Prev. Alloc	FY2007	FY2008	FY2009	FY2010	FY2011	FY2012	
TEA-21 High Prior	ity Funds	1,700	0	0	0	0	0	0	
Interstate		1,585	0	0	0	0	0	0	
Total		3,285	0	0	0	0	0	0	
			OBLIGAT	TIONS (00)0's)				
Fund Sources				Match	Previous	FY2006	FY2007	FY2008	
Federal - HPD	PE			0	0	0	0	0	
	RW			0	0	0	0	0	
	CN			0	0	0	0	0	
Federal - NH	PE			0	4,471	0	0	0	
	RW			0	365	0	0	0	
	CN			0	0	0	0	0	
Federal Total	PE			0	4,471	0	0	0	
	RW			0	365	0	0	0	
	CN			0	0	0	0	0	

ROUTE: 0081 UPC NO.: 53094 REPORT NOTE:	PROJECT RTE 81 - WIDEN FROM 4 TO PE up to Public Hearing Only	O 8 LANE	FO ES		PROGRAM Inters			PO Area Danoke
STREET NAME: EST. JURISDICTION: Roanoke County PE 10,374 DESCRIPTION: FROM: 0.20 MILE NORTH OF GOODWIN RW 0 AVENUE(ROUTE 635) MP 138.6; TO: 0.75 CN 0 MILE NORTH OF THOMPSON MEMORIAL DRIVE(RTE 311)MP 140.9 SCORE OF WORK: MA JOR WIDENING								
SCOPE OF WORK: PROJECT LENGTH PRINCIPAL FUND S	: 2.5000 MI							
	REQL	JIRED ALI	OCATIO	NS (000's)				REQ'D AFTER
Fund Sources	Prev. Alloc	FY2007	FY2008	FY2009	FY2010	FY2011	FY2012	2011
Interstate	1,354	0	0	0	0	0	0	
		OBLIGA	TIONS (00	00's)				
Fund Sources			Match	Previous	FY2006	FY2007	FY2008	
Federal - NH	PE	·	0	3,205	0	0	0	
	RW		0	0	0	0	0	
	CN		0	0	0	0	0	

ROUTE: 0081 UPC NO.: 53095 REPORT NOTE:	PROJECT ROUTE 81 - WIDEN FROM PE up to Public Hearing Only	[4 TO 8 LA	FO ANES	ı	PROGRAM Inters			PO Area Danoke
STREET NAME: JURISDICTION: DESCRIPTION: SCOPE OF WORK: PROJECT LENGTH PRINCIPAL FUND S	: 2.2000 MI	11)MP 140);			PE RW CN TO	EST. 10,913 0 0 10,913	SCHEDULE Underway N/A N/A
	REQU	JIRED ALL	OCATIO	NS (000's)				REQ'D AFTER
Fund Sources	Prev. Alloc	FY2007	FY2008	FY2009	FY2010	FY2011	FY2012	2011
Interstate	400	0	0	0	0	0	0	
FRAN Bond Proceed	ls 1,695	0	0	0	0	0	0	
Total	2,095	0	0	0	0	0	0	
		OBLIGA [*]	TIONS (00	00's)				
Fund Sources			Match	Previous	FY2006	FY2007	FY2008	
Federal - NH	PE		0	3,875	0	0	0	
	RW		0	0	0	0	0	
	CN		0	0	0	0	0	
Other	PE		0	1,695	0	0	0	
	RW		0	0	0	0	0	
	CN		0	0	0	0	0	
Federal Total	PE		0	3,875	0	0	0	
	RW		0	0	0	0	0	
	CN		0	0	0	0	0	

ROUTE: 0081 UPC NO.: 53096 REPORT NOTE:	PROJECT ROUTE 81 - WIDEN FROM PE up to Public Hearing Only	4 TO 8 L	FO ANES		PROGRAM Inters			PO Area oanoke
STREET NAME: JURISDICTION: DESCRIPTION:	Roanoke County FROM: 0.786 MILE SOUTH O INTERSTATE ROUTE 581 MF 0.881 MILE NORTH OF INTER ROUTE 581 MP 144.5	? 143.1; T0	D :			PE RW <u>CN</u> TO	EST. 14,813 0 0 14,813	SCHEDULE Underway N/A N/A
SCOPE OF WORKS PROJECT LENGTH PRINCIPAL FUND	1: 1.6670 MI							
				NS (000's)				REQ'D AFTER
Fund Sources	Prev. Alloc	FY2007	FY2008	FY2009	FY2010	FY2011	FY2012	2011
Interstate	2,545	0	0	0	0	0	0	
		OBLIGA	TIONS (00	0's)				
Fund Sources			Match	Previous	FY2006	FY2007	FY2008	
Federal - NH	PE		0	6,613	0	0	0	
	RW		0	0	0	0	0	
	CN		0	0	0	0	0	

ROUTE: 0081 UPC NO.: 53097 REPORT NOTE:	PROJECT ROUTE 81 - W PE up to Public He		4 TO 8 L	FO ANES		PROGRAM Inters			PO Area oanoke
DESCRIPTION:		79 MILE NO - MP 152.4 NING		648			PE RW <u>CN</u> TO	EST. 27,618 0 0 27,618	SCHEDULE Underway N/A N/A
		REQU	IRED ALI	LOCATION	NS (000's)				REQ'D AFTER
Fund Sources		Prev. Alloc	FY2007	FY2008	FY2009	FY2010	FY2011	FY2012	2011
Interstate		7,230	0	0	0	0	0	0	
			OBLIGA	TIONS (00)0's)				
Fund Sources				Match	Previous	FY2006	FY2007	FY2008	
Federal - NH	PE			0	9,276	0	0	0	
	RW			0	9,200	0	0	0	
	CN			0	0	0	0	0	
Federal - STP	PE			0	3,048	0	0	0	
	RW			0	0	0	0	0	
	CN			0	0	0	0	0	
Federal Total	PE			0	12,324	0	0	0	
	RW			0	9,200	0	0	0	
	CN			0	0	0	0	0	

	<i>ROJECT</i> TE 81 - WIDEN NBL & S	BL BRIDG	FO E		PROGRAM Inters			PO Area panoke
STREET NAME:							EST.	SCHEDULE
JURISDICTION: Bote	tourt County					PE	669	Complete
DESCRIPTION : FRO	M: 0.44 MILE SOUTH O	F EXIT 162	; TO:			RW	19	Complete
EXIT	162					CN	2,412	Complete
		UCTURE N	O .: 323	4, 3235	SUI	TO FFICIENCY	3,101 'RATING:	79, 79
	REC	UIRED ALL	OCATION	NS (000's)				REQ'D AFTER
Fund Sources	Prev. Alloc	FY2007	FY2008	FY2009	FY2010	FY2011	FY2012	2011
Priority Transportati	on 604	0	0	0	0	0	0	
Funds								
Interstate	5	0	0	0	0	0	0	
FRAN Bond Proceeds	2,492	0	0	0	0	0	0	
Total	3,101	0	0	0	0	0	0	
		OBLIGA	TIONS (00	00's)				
Fund Sources			Match	Previous	FY2006	FY2007	FY2008	
Federal - NH	PE		0	733	0	0	0	
	RW		0	12	0	0	0	
	CN		0	2,406	0	0	0	
Other	PE		0	0	0	0	0	
	RW		0	7	0	0	0	
	CN		0	7	0	0	0	
Federal Total	PE		0	733	0	0	0	
	RW		0	12	0	0	0	
	CN		0	2,406	0	0	0	

ROUTE: 0081 UPC NO.: 56189	PROJECT RTE 81-INSTL ITS SIGNS TROAD CONDITIONS, DELA		FO UNICATE		PROGRAM Inters			PO Area panoke
STREET NAME:							EST.	SCHEDULE
JURISDICTION: Sa	lem District-wide					PE	115	Complete
DESCRIPTION: FF	ROM: EXIT 89; TO: EXIT 168	3				RW	0	N/A
						CN	3,433	Complete
						TO	3,549	
SCOPE OF WORK:	SAFETY/TRAFFIC OPERS	S/TSM						
PROJECT LENGTH:								
PRINCIPAL FUND SOL	JRCE: NH							
				10 (000)				DEOID AFTED
F 10		JIRED ALL			E)/0040	E)/0044	FYOOAO	REQ'D AFTER
Fund Sources	Prev. Alloc	FY2007	FY2008	FY2009	FY2010	FY2011	FY2012	2011
Interstate	14	0	0	0	0	0	0	
FRAN Bond Proceeds	3,540	0	0	0	0	0	0	
Total	3,554	0	0	0	0	0	0	
		OBLIGA [*]	TIONS (00)0's)				
Fund Sources			Match	Previous	FY2006	FY2007	FY2008	
Federal - NH	PE		0	100	0	0	0	
	RW		0	0	0	0	0	
	CN		0	3,137	0	0	0	
Other	PE		0	15	0	0	0	
	RW		0	0	0	0	0	
	CN		0	297	0	0	0	
Federal Total	PE		0	100	0	0	0	
	RW		0	0	0	0	0	
	CN		0	3,137	0	0	0	

ROUTE: 0081 UPC NO.: 56191	PROJECT RTE 81 - CONTINUE HIGH RADIO INSTALLATIONS	WAY ADV	FO		PROGRAM Inters			PO Area panoke
STREET NAME:							EST.	SCHEDULE
JURISDICTION:	Salem District-wide					PE	2	Complete
DESCRIPTION:	FROM: ROCKBRIDGE/BOTE	TOURT				RW	0	N/A
	COUNTY LINE; TO: WYTHE/F	PULASKI				CN	567	Complete
	COUNTY LINE					TO	569	
SCOPE OF WORK: SAFETY/TRAFFIC OPERS/TSM PROJECT LENGTH: PRINCIPAL FUND SOURCE: NH								
	REQL	JIRED ALL	OCATION	NS (000's)				REQ'D AFTER
Fund Sources	Prev. Alloc	FY2007	FY2008	FY2009	FY2010	FY2011	FY2012	2011
FRAN Bond Proceeds	569	0	0	0	0	0	0	
		OBLIGA	TIONS (00	0's)				
Fund Sources			Match	Previous	FY2006	FY2007	FY2008	
Federal - NH	PE		0	10	0	0	0	
	RW		0	0	0	0	0	
	CN		0	567	0	0	0	

ROUTE: 0081 UPC NO.: 56193	<i>PROJECT</i> RTE 81 - REPA INSTL.RUMBL		OATING S	FO SHLDERS		PROGRAM Inters			PO Area panoke		
STREET NAME:								EST.	SCHEDULE		
JURISDICTION: S	alem District-wide	•					PE	0	N/A		
DESCRIPTION: F	ROM: WYTHE/P	JLASKI COI	UNTY LIN	E;			RW	0	N/A		
TO: ROCKBRIDGE/BOTETOURT COUNTY CN 1,553											
L	INE						TO	1,553			
SCOPE OF WORK: SAFETY/TRAFFIC OPERS/TSM											
PROJECT LENGTH:											
PRINCIPAL FUND SOURCE: NH											
REQUIRED ALLOCATIONS (000's)											
F 10						E)/0040	EVOCAL	E)/0040	REQ'D AFTER		
Fund Sources		Prev. Alloc	FY2007	FY2008	FY2009	FY2010	FY2011	FY2012	2011		
FRAN Bond Proceeds		1,553	0	0	0	0	0	0			
			OBLIGA	TIONS (00	0's)						
Fund Sources				Match	Previous	FY2006	FY2007	FY2008			
Federal - IM	PE			0	0	0	0	0			
	RW			0	0	0	0	0			
	CN			0	1,526	0	0	0			
Other	PE			0	0	0	0	0			
	RW			0	0	0	0	0			
	CN			0	9	18	0	0			
Federal Total	PE			0	0	0	0	0			
	RW			0	0	0	0	0			
	CN			0	1,526	0	0	0			

ROUTE: 0081 UPC NO.: 59173	PROJECT FO ROUTE 81 - UPGRADE SUBSTANDARD GUARDRAIL TERMINAL ON SBL					PROGRAM Inters		MPO Area Roanoke	
STREET NAME:								EST.	SCHEDULE
JURISDICTION:	Botetourt County						PE	8	Complete
DESCRIPTION:	FROM: 1.6 MILE	S NORTH RO	OUTE 220	(MP			RW	0	N/A
	151.6) SBL; TO:			`			CN	1,110	Complete
	BOTETOURT/ROCKBRIDGE COUNTY LINE TO 1,117 (MP 173.6) SBL								
SCOPE OF WORK:	J	FFIC OPERS	S/TSM						
PROJECT LENGTH	= =								
PRINCIPAL FUND	SOURCE: NH								
		REQU	JIRED ALL	OCATION	IS (000's)				REQ'D AFTER
Fund Sources		Prev. Alloc	FY2007	FY2008	FY2009	FY2010	FY2011	FY2012	2011
FRAN Bond Proceed	is	1,117	0	0	0	0	0	0	0
			OBLIGA [*]	TIONS (00	0's)				
Fund Sources				Match	Previous	FY2006	FY2007	FY2008	
Federal - NH	PE			0	10	0	0	0	
	RW			0	0	0	0	0	
	CN			0	548	0	0	0	
Other	PE			0	0	0	0	0	
	RW			0	0	0	0	0	
	CN			0	562	0	0	0	
Federal Total	PE			0	10	0	0	0	
	RW			0	0	0	0	0	
	RW			U	U	U	U	U	

Project Report Rec UPC NO.: 61726 REPORT NOTE:	n'd PROJECT DESIGN & INSTALL "LAN Does not include transfer of ac				PROGRAM Inters			PO Area panoke
JURISDICTION: DESCRIPTION:	Salem District-wide FROM: EXIT 140; TO: MILE N	IARKER 1	52					
PRINCIPAL FUND	SOURCE: NH							
	REQI	JIRED ALL	OCATIO	NS (000's)				REQ'D AFTER
Fund Sources	Prev. Alloc	FY2007	FY2008	FY2009	FY2010	FY2011	FY2012	2011
Interstate	142	0	0	0	0	0	0	
		OBLIGA	TIONS (00)0's)				
Fund Sources			Match	Previous	FY2006	FY2007	FY2008	
Federal - NH	PE		20	122	0	0	0	
	RW		0	0	0	0	0	
	CN		120	478	0	0	0	

ROUTE: 0081 UPC NO.: 63706	PROJECT RTE 81 - GUARDRAIL & TINSTALLATIONS IN MED	•	PROGRAM Inters		MPO Area Roanoke				
STREET NAME:							EST.	SCHEDULE	
JURISDICTION: S	alem District-wide					PE	32	Complete	
DESCRIPTION : F	ROM: MILEPOST 134.6; TO	: MILEPOS	ST			RW	0	N/A	
14	49.35					<u>CN</u> TO	1,785 1,817	Underway	
SCOPE OF WORK: PROJECT LENGTH: PRINCIPAL FUND SO	SAFETY/TRAFFIC OPER URCE: NH	S/TSM							
REQUIRED ALLOCATIONS (000's)									
Fund Sources	Prev. Alloc	FY2007	FY2008	FY2009	FY2010	FY2011	FY2012	2011	
FRAN Bond Proceeds	2,105	0	0	0	0	0	0	-288	
		OBLIGA [*]	TIONS (00)0's)					
Fund Sources			Match	Previous	FY2006	FY2007	FY2008		
Federal - NH	PE		0	15	0	0	0		
	RW		0	0	0	0	0		
	CN		0	0	0	0	0		
Other	PE		0	17	0	0	0		
	RW		0	0	0	0	0		
	CN		0	2,090	0	0	0		
Federal Total	PE		0	15	0	0	0		
	RW		0	0	0	0	0		
	CN		0	0	0	0	0		

ROUTE: 0081 UPC NO.: 63707	PROJECT RTE 81 - TURN LANE & SIGNALS			4	PROGRAM Inters		MPO Area Roanoke	
STREET NAME:							EST.	SCHEDULE
JURISDICTION:	Roanoke County					PE	127	Complete
DESCRIPTION:	FROM: 0.1 MILE SOUTH INT	ERSECTIO	N			RW	0	N/A
	ROUTES 419 AND 780; TO: 0	0.1 MILE				CN	1,505	Underway
	NORTH INTERSECTION ROUF-071	UTES 419	AND			TO	1,632	
SCOPE OF WORK: PROJECT LENGTH	: 0.4000 MI	S/TSM						
PRINCIPAL FUND S	SOURCE: NH							
	REQI	UIRED ALI	LOCATIO	NS (000's)				REQ'D AFTER
Fund Sources	Prev. Alloc	FY2007	FY2008	FY2009	FY2010	FY2011	FY2012	2011
Interstate	232	0	0	0	0	0	0	0
FRAN Bond Proceed	ls 1,400	0	0	0	0	0	0	0
Total	1,632	0	0	0	0	0	0	0
		OBLIGA	TIONS (00	00's)				
Fund Sources			Match	Previous	FY2006	FY2007	FY2008	
Federal - NH	PE		55	263	0	0	0	
	RW		0	0	0	0	0	
	CN		312	1,249	0	0	0	
Other	PE		0	0	0	0	0	
	RW		0	0	0	0	0	
	CN		0	7	0	0	0	
Federal Total	PE		55	263	0	0	0	
	RW		0	0	0	0	0	
	CN		312	1,249	0	0	0	

Project Report Req'd PROJECT FO PROGRAM/SYSTEM MPO Area
UPC NO.: 67588 ROUTE 81 - DEVELOPMENT OF NEPA Interstate Roanoke

DOCUMENT

REPORT NOTE: PE Only

JURISDICTION: Salem District-wide DISTRICTWIDE

PRINCIPAL FUND SOURCE: NH

REQUIRED ALLOCATIONS (000's)									
Fund Sources	Prev. Alloc	FY2007	FY2008	FY2009	FY2010	FY2011	FY2012	2011	
Interstate	9,559	200	0	0	0	0	0		

FY2006-2008 STIP SALEM DISTRICT

Project Report Req'd PROJECT FO PROGRAM/SYSTEM MPO Area
UPC NO.: 68718 ROUTE 81 - PPTA PROJECT DEVELOPMENT & Interstate Roanoke

MANAGEMENT

JURISDICTION: Salem District-wide
DESCRIPTION: SALEM DISTRICTWIDE

PRINCIPAL FUND SOURCE: NH

 REQUIRED ALLOCATIONS (000's)
 REQ'D AFTER

 Fund Sources
 Prev. Alloc
 FY2007
 FY2008
 FY2009
 FY2010
 FY2011
 FY2012
 2011

 Interstate
 700
 0
 0
 0
 0
 0
 0
 0

Project Report Req'd PROJECT FO PROGRAM/SYSTEM MPO Area

UPC NO.: 16595 RTE 581 - INTERCHANGE AND CD ROADS - Interstate Roanoke

PHASE II -- PE ONLY

REPORT NOTE: Federal Requirement for Previous Access Approval - PE to cover current expenditures only

JURISDICTION: Roanoke

DESCRIPTION: FROM: 0.881 MILE NORTH INTERSTATE

RTE 581 MP 144.5; TO: HERSHBERGER ROAD (FOR A LENGTH OF 3.90 MI)

PRINCIPAL FUND SOURCE: NH

REQUIRED ALLOCATIONS (000's)										
Fund Sources	Prev. Alloc	FY2007	FY2008	FY2009	FY2010	FY2011	FY2012	2011		
Interstate	1,002	0	0	0	0	0	0			
		OBLIGA	TIONS (00	00's)						
Frank Corners										
Fund Sources		%	Match	Previous	FY2006	FY2007	FY2008			
Fund Sources Federal - NH	PE	80	Match 76	Previous 500	FY2006 302	FY2007 0	FY2008 0	4,177		
	PE RW							4,177		
		80	76	500	302	0	0	4,177 0 0		

District-wide PROJECT PROGRAM/SYSTEM MPO Area
UPC NO.: T2318 DISTRICTWIDE SIGNS (ROANOKE MPO) Interstate Roanoke

REPORT NOTE: SYIP/STIP UPC 70627

JURISDICTION: Salem District-wide DESCRIPTION: DISTRICTWIDE

PRINCIPAL FUND SOURCE:

| REQUIRED ALL OCATION | FY2007 | FY2008 | FY2010 | FY2011 | FY2012 | FY2014 | FY201

District-wide PROJECT PROGRAM/SYSTEM MPO Area
UPC NO.: T2304 DISTRICTWIDE SIGNALS (ROANOKE MPO) Interstate Roanoke

REPORT NOTE: SYIP/STIP UPC 70626

JURISDICTION: Salem District-wide DESCRIPTION: DISTRICTWIDE

PRINCIPAL FUND SOURCE:

 REQUIRED ALLOCATIONS (000's)
 REQ'D AFTER

 Fund Sources
 Prev. Alloc
 FY2007
 FY2008
 FY2009
 FY2010
 FY2011
 FY2012
 2011

 0
 0
 0
 0
 0
 0
 0
 0

PROGRAM NOTE: show districtwide allocations in TIP

District-wide PROJECT PROGRAM/SYSTEM MPO Area
UPC NO.: T2290 DISTRICTWIDE RUMBLE STRIPS (ROANOKE Interstate Roanoke

MPO)

REPORT NOTE: SYIP/STIP UPC 16841

JURISDICTION: Salem District-wide DESCRIPTION: DISTRICTWIDE

PRINCIPAL FUND SOURCE:

 REQUIRED ALLOCATIONS (000's)
 REQ'D AFTER

 Fund Sources
 Prev. Alloc
 FY2007
 FY2008
 FY2009
 FY2010
 FY2011
 FY2012
 2011

0 0 0 0 0 0

PROGRAM NOTE: show districtwide allocations in TIP

District-wide PROJECT PROGRAM/SYSTEM MPO Area

UPC NO.: T2276 DISTRICTWIDE PAVEMENT MARKERS Interstate Roanoke (ROANOKE MPO)

REPORT NOTE: SYIP/STIP UPC 70624

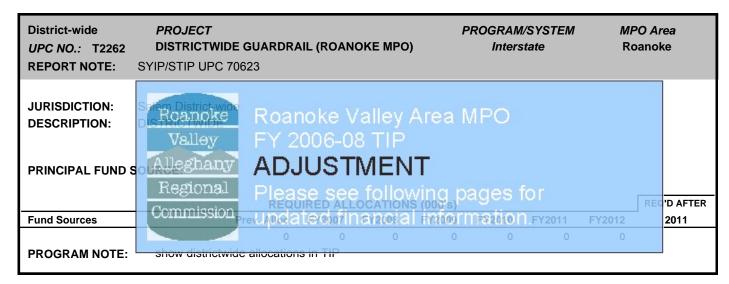
JURISDICTION: Salem District-wide DISTRICTWIDE

PRINCIPAL FUND SOURCE:

 REQUIRED ALLOCATIONS (000's)
 REQ'D AFTER

 Fund Sources
 Prev. Alloc
 FY2007
 FY2008
 FY2009
 FY2010
 FY2011
 FY2012
 2011

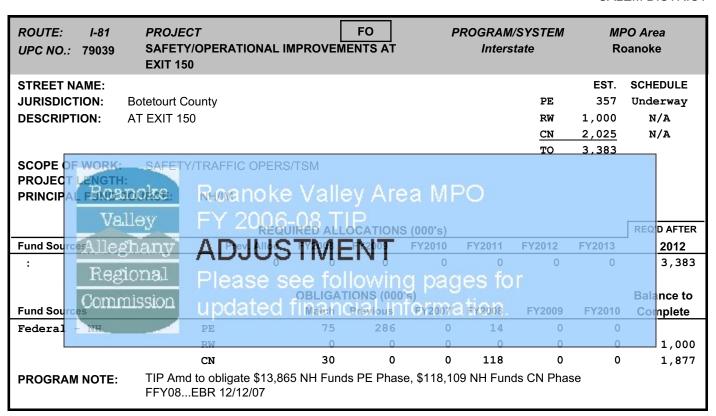
0 0 0 0 0 0 0 PROGRAM NOTE: show districtwide allocations in TIP



District-wide UPC NO.: T2234 REPORT NOTE:	PROJECT 511 VIRGINIA TRAVEL INFORMATION (ROANOKE MPO) SYIP/STIP UPC T287				PROGRAN Inters		PO Area oanoke	
JURISDICTION: DESCRIPTION: PRINCIPAL FUND	Salem District-wide DISTRICTWIDE SOURCE:							
		REQUIRED						REQ'D AFTER
Fund Sources	Prev. A					FY2011	FY2012	2011
PROGRAM NOTE:	show districtwide allo	0 ocations in TIF	0	0 0	0	0	0	

ROUTE: UPC NO.: 70623 REPORT NOTE:	PROJECT SALEM INTERSTATE DI GUARDRAIL Previous funds reflect all trar			F	PROGRAM, Inters			Area e MPO's			
STREET NAME:							EST. S	CHEDULE			
JURISDICTION:	Salem District-wide				1	PE	0	N/A			
DESCRIPTION:	VARIOUS ROUTES				I	₹₩	0	N/A			
					9	CN	3,971	N/A			
					7	ľO	3,971				
SCOPE OF WORK: PROJECT LENGTH: 0.0000 MI STRUCTURE NO.: SUFFICIENCY RATING: PRINCIPAL FUND SOURCE:											
	REC	QUIRED ALI	LOCATIONS	S (000's)				REQ'D AFTER			
Fund Sources	Prev. Alloc	FY2008	FY2009	FY2010	FY2011	FY2012	FY2013	2012			
Interstate : Fe	deral 2,425	0	0	0	0	0	0	1,277			
Interstate : St	ate Match 269	0	0	0	0	0	0	1,277			
Total	2,694	. 0	0	0	0	0	0	1,277			
		OBLIGA	TIONS (000	's)				Balance to			
Fund Sources		Match	Previous	FY2007	FY2008	FY2009	FY2010	Complete			
Federal - IM	PE	0	0	0	0	0	0	0			
	RW	0	0	0	0	0	0	0			
	CN	269	1,174	0	1,251	0	0	1,276			

ROUTE: I-81 PROJECT UPC NO.: 79039 SAFETY EXIT 15	//OPERATIONAL IMPROVE	FO MENTS AT	-	PROGRAM Inters			PO Area panoke
STREET NAME:						EST.	SCHEDULE
JURISDICTION: Botetourt C	ounty				PE	357	Underway
DESCRIPTION:					RW	1,000	N/A
				_	CN	2,025	N/A
Roanoke	Roanoke Valle	ey Are	a WP		TO	3,383	
SCOPE OF WORK: SAFET	(/TRAFFIC OPERS/TSM T	ID .					
PROJECT LENGTH:							
PRINCIPAL FUNDES HEST	ADJUSTME	ENT					
Regional	PleasRequiredal	LOCATION	(S (000's)	es for			REQ'D AFTER
Fund Sources Commission	Prev. Alloc FY2007	FY2008	FY2009	FY2010	FY2011	FY2012	2011
Interstate	upda,983 iman			uon. ₀	0	0	0
Fund Sources	UBLIGA	TIONS (00 Match	Previous	FY2006	FY2007	FY2008	
Federal - NH	PE	71	0	286	0	0	
	RW	0	0	0	0	0	
	CN	0	0	0	0	0	

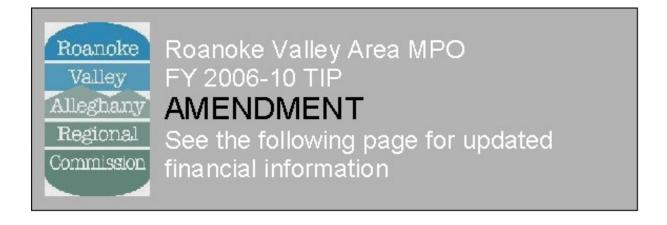


UPC NO.: 79039	<i>PROJECT</i> SAFETY/OPE EXIT 150	RATIONAL II	MPROVEN	FO MENTS AT	1	PROGRAM Inters			<i>Area</i> noke
STREET NAME:								EST. S	CHEDULE
JURISDICTION: Bot	etourt County						PE	375 t	Inderway
DESCRIPTION : AT	EXIT 150						RW	0	N/A
							CN	3,172	N/A
							TO	3,547	
	SAFETY/TRA								
	0.0000 MI		ICTURE N	0.:		SUF	FICIENCY	RATING:	
PRINCIPAL FUND SOUI	RCE: IM/	NH							
				OCATIONS					REQ'D AFTER
Fund Sources		Prev. Alloc	FY2008	FY2009	FY2010	FY2011	FY2012	FY2013	2012
Priority Transporta		1,053	0	0	0	0	0	0	0
Interstate : Federa		1,945	0	50	0	0	0	0	0
Interstate : State	Match	486	0	13	0	0	0	0	0
Total		3,484	0	63	0	0	0	0	0
				TIONS (000	•				Balance to
Fund Sources			Match	Previous	FY2007	FY2008	FY2009		Complete
Federal - AC	PE		0	0	0	0	0	0	
	RW		0	0	0	0	0	0	
	CN		0	0	0	1,053	0	0	
Federal - NH	PE		75	286	0	14	0	0	
	RW		0	0	0	0	0	0	
	CN		424	0	0	1,695	0	0	
Federal Total	PE		75	286	0	14	0	0	0
	RW		0	0	0	0	0	0	0
	CN		424	0	0	1,695	0	0	1,053
	TIP Amd to me and \$1,052,99						ate \$1,577,	180 NH Fun	ds

ROUTE: 0081 UPC NO.: 67184	PROJECT RTE 81 - SALEM DISTRICT TRAVEL CENTER	WIDE SM	FO IART		PROGRAM Inters			PO Area panoke			
STREET NAME:							EST.	SCHEDULE			
JURISDICTION: S	alem District-wide					PE	117	Complete			
DESCRIPTION:						RW	0	N/A			
						CN	4,423	Underway			
						TO	4,540				
SCOPE OF WORK: SAFETY/TRAFFIC OPERS/TSM PROJECT LENGTH:											
PRINCIPAL FUND SO	URCE: NH										
REQUIRED ALLOCATIONS (000's)											
Fund Sources	Prev. Alloc	FY2007	FY2008	FY2009	FY2010	FY2011	FY2012	2011			
Interstate	3,550	1,000	0	0	0	0	0	-10			
		OBLIGA	TIONS (00)0's)							
Fund Sources			Match	Previous	FY2006	FY2007	FY2008				
Federal - AC	PE		0	0	0	0	0				
	RW		0	0	0	0	0				
	CN		118	0	474	0	0				
Federal - NH	PE		0	0	0	0	0				
	RW		0	0	0	0	0				
	CN		506	0	2,025	0	0				
Other	PE		0	120	0	0	0				
	RW		0	0	0	0	0				
	CN		0	0	1,300	0	0				
Federal Total	PE		0	0	0	0	0				
	RW		0	0	0	0	0				
	CN		506	0	2,025	0	0				

UPC NO.: 80056	PROJECT RTE 73 - ENGINEERING & ROANOKE COUNTY	RIGHT O	NFO F WAY -		PROGRAM Inters			PO Area panoke
STREET NAME:							EST.	SCHEDULE
JURISDICTION: Roan	noke County					PE	413	FY2007
DESCRIPTION:						RW	2338	FY2009
						CN	0	N/A
						TO	2750	
PROJECT LENGTH:	R/W OR ENG							
PRINCIPAL FUND SOUR	RCE: DEMO							
	REQU	JIRED ALL	OCATIO	NS (000's)				REQ'D AFTER
Fund Sources	Prev. Alloc	FY2007	FY2008	FY2009		FY2011	FY2012	2010
SAFETEA-LU Earmarks	0	1,244	491	491	117	0	0	406
		OBLIGA [*]	TIONS (00)0's)				Balance to
Fund Sources			Match	Previous	FY2005	FY2006	FY2007	Complete
SAFETEA-LU Earmarks	PE		83	0	0	0	330	0
	RW		0	0	0	0	0	2337
	CN		0	0	0	0	0	0
PROGRAM NOTE:	TIP Amd to obligate \$330,0	00 of SAF	ETEA-LU	Funds PE	Phase FFY	07 - EBR 0	7/14/06	

NFO ROUTE: 0581 **PROJECT** PROGRAM/SYSTEM MPO Area RTE 581 - INTERUM SAFETY & OPERATIONAL Roanoke Interstate UPC NO.: 80518 **IMPRVMNTS AT ELM AVE** STREET NAME: EST. **SCHEDULE** JURISDICTION: 1,350 FY2007 Roanoke PE FY2012 **DESCRIPTION:** FROM: SB RAMP ACCESSING ELM RW 500 AVENUE; TO: 6TH STREET TO 9,000 FY2015 CN 10,850 JEFFERSON ON ELM AVENUE SCOPE OF WORK: SAFETY/TRAFFIC OPERS/TSM **PROJECT LENGTH:** PRINCIPAL FUND SOURCE: STP **REQUIRED ALLOCATIONS (000's) Fund Sources** Prev. Alloc FY2011 FY2012 FY2013 FY2008 FY2009 Interstate 500 500 0 0 0 **OBLIGATIONS (000's)** FY2008 FY2006 **Fund Sources** Match Previous FY2007 FY2009 Federal - AC 170 0 0 0 0 PE 680 RW 0 0 0 0 0 0 0 n n O n n CNFederal - NH PE 100 0 0 400 0 0 RW 0 0 0 0 0 0 0 0 0 0 0 0 CN Federal - AC CONVERSION PΕ 100 0 0 0 400 0 RW 0 0 0 0 0 0 0 0 0 0 0 CN **Federal Total** PΕ 200 0 0 400 400 0 0 n 0 RW 0 0 n 0 0 CNTIP Amd to obligate \$400,000 of NH Funds, \$680,000 of AC-NH Funds PE Phase FFY07 and **PROGRAM NOTE:** \$400,000 of AC-Conversion PE Phase FFY08...EBR 01/27/07

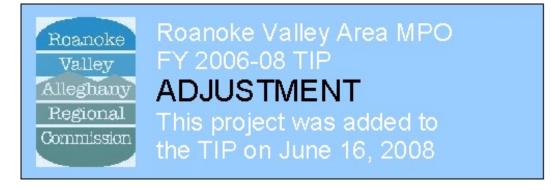


	<i>ROJECT</i> TE 581 - VALLEY V	IEW INTERCHA	FO NGE PHAS	-	PROGRAM Inters	I/SYSTEM state		PO Area panoke
REPORT NOTE: Fede	eral Requirement for	Previous Acces	s Approval	- PE to co	ver current	expenditu	res only	
STREET NAME:							EST.	SCHEDULE
JURISDICTION: Roan	noke					PE	5,892	Underway
DESCRIPTION : FRO	M: 0.881 MILE NOF	RTH INTERSTAT	ΤE			RW	0	FY2011
RTE	581 MP 144.5; TO:	HERSHBERGE	R			CN	0	FY2013
ROA	D					TO	5,892	
	EW CONSTRUCTION							
		STRUCTURE N	0.:		SU	FFICIENC	Y RATING:	
PRINCIPAL FUND SOUR	CE: NH							
				- (
- IO		REQUIRED ALI			E)/0044	EV0040	E)/0040	_
Fund Sources	Prev. A		FY2009	FY2010	FY2011	FY2012	FY2013	
Interstate : Federa	•	044 400	400	4,466	,	17,763	17,712	
Interstate : State		511 100 0 0	100 0	1,117 1,000	1,937 1,000	4,441 2,000	4,428 2,000	
Bond Proceeds : Sta				•				
Total	2,	555 500	500	6,583	10,683	24,204	24,141	
		OBLICA	TIONS (00)	\ <u>'</u> -\				
Fund Sources		OBLIGA Match	TIONS (000 Previous	FY2007	FY2008	FY2009	FY2010	
Federal - AC	PE	592	0	0	2,370	0	0	
	RW	0	0	0	0	0	0	
	CN	0	0	0	0	0	0	
Federal - NH	PE	486	802	0	1,642	0	0	
	RW	0	0	0	0	0	0	
	CN	0	0	0	0	0	0	
Federal - AC CONVER	SION PE	592	0	0	0	400	1,970	
	RW	0	0	0	0	0	0	
	CN	0	0	0	0	0	0	
Federal Total	PE	1,078	802	0	1,642	400	1,970	
	RW	0	0	0	0	0	0	
	CN	0	0	0	0	0	0	
	IP Amd FFY08 to ob FY08;\$400,000 AC-							e

Interstate FY2007-2009 STIP STATEWIDE DISTRICT

NFO ROUTE: PROJECT PROGRAM/SYSTEM MPO Area Interstate **Multiple MPOs SMART TRAVEL & TRAFFIC MANAGEMENT** UPC NO.: 82093 SYSTEM STREET NAME: EST. **SCHEDULE** PΕ 500 Complete Statewide JURISDICTION: RW 0 N/A **DESCRIPTION:** FROM: SALEM & STAUNTON DISTRICT; TO: FY07 SAFETEALU EARMARK CN 0 N/A **PROJECT** то 500 SCOPE OF WORK: SAFETY/TRAFFIC OPERS/TSM **PROJECT LENGTH:** 0.0000 MI **STRUCTURE NO.: SUFFICIENCY RATING:** DEMO PRINCIPAL FUND SOURCE: **REQ'D AFTER REQUIRED ALLOCATIONS (000's)** FY2009 FY2011 FY2012 FY2013 **Fund Sources** Prev. Alloc FY2008 FY2010 2012 53 -149 Interstate : Federal 0 13 0 0 0 0 0 -149 Interstate : State Match 279 74 68 0 0 0 0 -149 SAFETEA-LU Earmarks : Federal 43 22 0 0 0 22 22 -149 SAFETEA-LU Earmarks : State Match 162 0 0 -149 375 Total **OBLIGATIONS (000's)** Balance to FY2008 **Fund Sources** Match **Previous** FY2007 FY2009 FY2010 Complete Federal - NH 13 0 53 0 PΕ 0 0 0 0 0 0 RW 0 0 0 0 0 0 CN 87 0 279 68 Federal - SAFETEA-LU PΕ 0 O ٥ O ٥ O RW 0 0 0 0 0 0 CN 100 0 0 332 68 0 PΕ **Federal Total** ٥ 0 ٥ 0 0 O 0 RW 0 CN TIP amendment to obligate \$53,360 NH Funds, \$278,640 SAFETEA-LU Funds PE Phase **PROGRAM NOTE:**

FFY08 and \$68,000 AC-NH Funds PE Phase FFY08; \$68,000 AC-Conv FFY09...EBR 04/11/08



ROUTE: 0011 UPC NO.: 17698	PROJECT RTE 11/460 - WIDEN TO 5	LANES	NFO	ı	PROGRAM Prim			<i>PO Area</i> oanoke	
STREET NAME:	W.MAIN ST.						EST.	SCHEDULE	
JURISDICTION:	Roanoke County					PE	4296	Underway	
DESCRIPTION:	FROM: WCL SALEM; TO: 0.1	0 MILE WE	EST			RW	6090	FY2007	
	ROUTE 830					CN	18285	FY2010	
SCOPE OF WORK: PROJECT LENGTH: PRINCIPAL FUND S						TO	28671		
	REQI	JIRED ALI	_OCATIOI	NS (000's)				REQ'D AFTE	
Fund Sources	Prev. Alloc	FY2007	FY2008	FY2009	FY2010	FY2011	FY2012	2010	
General Fund	625	0	0	0	0	0	0		
Minimum Guarantee	0	0	0	0	7,309	0	0		
Priority Transpor	tation 2,202	0	0	0	0	0	0		
Funds									
Formula - Primary		2,786	2,977	1,542	1,827	0	0		
FRAN Bond Proceed	•	0	0	0	0	0	0		
Total	10,628	2,786	2,977	1,542	9,136	0	0		
		OBLIGA	TIONS (00	00's)				Balance to	
Fund Sources			Match	Previous	FY2005	FY2006	FY2007	Complete	
Federal - STP	PE		0	1,080	0	0	0	(
	RW		996	0	0	3,983	0	- (
	CN 		0	0	0	0	0	1828	
Other	PE		0	3,216	0	0	0		
	RW		0	0	0	1,111 0	0	1020	
	CN							1828	
Federal Total	PE		0	1,080	0	0	0		
	RW		996	0	0	3,983	0	-	
	CN		0	0	0	0	0	1828	

ROUTE: 0081 UPC NO.: 75910	PROJECT RELOCATE ROUTE 11 AT	EXIT 150	FO					PO Area panoke
STREET NAME:							EST.	SCHEDULE
JURISDICTION: B	otetourt County					PE	9,075	Underway
DESCRIPTION:						RW	97,109	N/A
						CN	59,741	N/A
						TO	165,925	
SCOPE OF WORK:	RELOCATION							
PROJECT LENGTH:	1.6500 MI							
PRINCIPAL FUND SO	URCE: NH							
	REQU	JIRED ALL	OCATIO	NS (000's)				REQ'D AFTER
Fund Sources	Prev. Alloc	FY2007	FY2008	FY2009	FY2010	FY2011	FY2012	2011
Interstate	8,223	0	0	0	9,321	27,500	0	120,881
		OBLIGA ⁻	TIONS (00	00's)				
Fund Sources			Match	Previous	FY2006	FY2007	FY2008	
Federal - NH	PE		1,815	0	7,260	0	0	
	RW		0	0	0	0	0	
	CN		0	0	0	0	0	
PROGRAM NOTE:	TIP AMD TO ADD \$7,260,0	000. for FF	Y06 PE P	hase				

District-wide PROJECT PROGRAM/SYSTEM MPO Area
UPC NO.: T2248 DISTRICTWIDE BRIDGE STRENGTHENING & Primary Roanoke

WIDENING (ROANOKE MPO)

REPORT NOTE: SYIP/STIP UPC 4000

JURISDICTION: Salem District-wide DESCRIPTION: DISTRICTWIDE

PRINCIPAL FUND SOURCE:

REQUIRED ALLOCATIONS (000's)

REQ'D AFTER

 Fund Sources
 Prev. Alloc
 FY2007
 FY2008
 FY2009
 FY2010
 FY2011
 FY2012
 2011

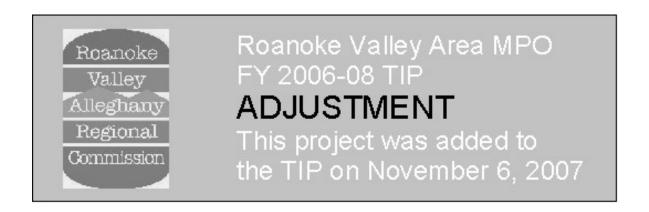
 0
 0
 0
 0
 0
 0
 0
 0

PROGRAM NOTE: show districtwide allocations in TIP

ROUTE: 0221 UPC NO.: 717					PO Area oanoke			
STREET NAME:							EST.	SCHEDULE
JURISDICTION: R	oanoke County					PE	2,861	Underway
DESCRIPTION:						RW	0	N/A
						CN	0	N/A
						TO	2,861	
SCOPE OF WORK: PROJECT LENGTH: PRINCIPAL FUND SO	RECONSTRUCTION 3.5200 KM URCE: S							
	REQUIRED ALLOCATIONS (000's)							
Fund Sources	Prev. Alloc	FY2007	FY2008	FY2009	FY2010	FY2011	FY2012	2011
Formula - Primary	2,505	0	0	0	0	0	0	356

ROUTE: 0221 PROJE UPC NO.: 50006 RTE 22 CN	ECT 21 - RECONSTRUCT	TO 4 LAN	NFO NES - RW		PROGRAN Prim			PO Area panoke
STREET NAME:							EST.	SCHEDULE
JURISDICTION: Roanoke (County					PE	0	N/A
DESCRIPTION:						RW	2,954	Underway
						CN	16,728	FY2007
						TO	19,681	
SCOPE OF WORK: RECON	NSTRUCTION							
PROJECT LENGTH: 1.3250		ICTURE N	O. : 149	48, 14949	SU	FFICIENCY	RATING:	78, 78
PRINCIPAL FUND SOURCE:	BR/STP							
		JIRED ALL						REQ'D AFTER
Fund Sources	Prev. Alloc	FY2007	FY2008	FY2009	FY2010	FY2011	FY2012	2011
Formula - Primary	5,028	2,235	2,501	3,387	0	0	0	6,531
		001104	TIONIO (00					
Found Common		OBLIGA	TIONS (00	•	EVOCC	EV0007	EV0000	
Fund Sources			Match	Previous	FY2006	FY2007	FY2008	
Federal - AC	PE		0	0	0	0	0	
	RW CN		2,701	0	0	10,803	0	
Todowal PD			2,701	0	0	10,803	0	
Federal - BR	PE RW		0	0	0	0	0	
	RW CN		364	0	0	1,456	0	
Federal - STP	PE		0	0	0	0	0	
redetat - bir	RW		0	0	0	0	0	
	CN		281	0	0	1,124	0	
Federal - AC CONVERSION	PE		0	0	0	0	0	
- Caral III Continue	RW		0	0	0	0	0	
	CN		500	0	0	0	2,000	
Federal Total	PE		0	0	0	0	0	
. odolai iotai	RW		0	0	0	0	0	
	CN		1,145	0	0	2,580	2,000	
			-			-	-	

ROUTE: 0011 UPC NO.: 87694	PROJECT RTE. 11 - DEMOLITION		NFO	,	PROGRAM Prim			PO Area panoke
STREET NAME:	W. Main						EST.	SCHEDULE
JURISDICTION:	Roanoke County					PE	0	N/A
DESCRIPTION:	Parcel 57 at int. Rte. 11 and 7	77				RW	35	FY2008
	This project is being separa	ated from	the parent	project (UPC 1769	98) cn	0	N/A
	in order for demolition to od		•			TO	35	
SCOPE OF WORK:		•			J			
PROJECT LENGTH		JCTURE N			SUI	FFICIENCY	RATING:	
PRINCIPAL FUND S	SOURCE: STP							
	REQ	UIRED ALI	OCATIONS	S (000's)				
Fund Sources	Prev. Alloc	FY2008	FY2009	FY2010	FY2011	FY2012	FY2013	_
Primary Formula	: State 0	35	0	0	0	0	0	
		OBLIGA	TIONS (000	's)				
Fund Sources		Match	Previous	FY2007	FY2008	FY2009	FY2010	
Federal - AC	PE	0	0	0	0	0	0	
	RW	7	0	0	28	0	0	
	CN	0	0	0	0	0	0	
PROGRAM NOTE:	TIP Amd to obligate \$28,0	00 AC-STF	Funds RW	Phase FF	FY08EBR	10/29/07		



FY2007-2009 STIP Primary
SALEM DISTRICT

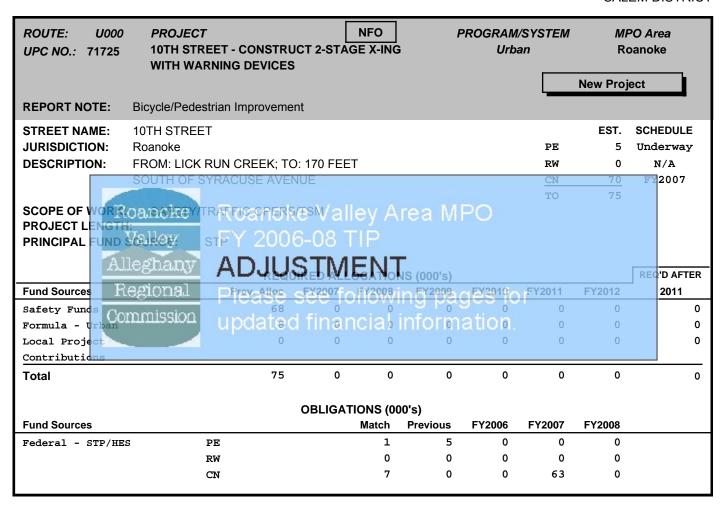
ROUTE: 0011 PROJECT UPC NO.: 77300 RTE 11 - R CREEK (S'	EPLACE STRU(CTURE O	NFO VER TINKE		PROGRAN Prim	N/SYSTEM nary		Area MPO
STREET NAME:							EST. S	CHEDULE
JURISDICTION: Botetourt Court	nty					PE	301	FY2008
DESCRIPTION: 0.15 MILE EAS	ST ROUTE 1039)				RW	86	FY2011
						CN	2,022	FY2012
						TO	2,408	
	EPLACEMENT							
PROJECT LENGTH: 0.0900 MI STRUCTURE NO.: SUFFICIENCY RATING:								
PRINCIPAL FUND SOURCE: BR								
							_	
	REQL	JIRED ALI	LOCATION	S (000's)				REQ'D AFTER
Fund Sources	Prev. Alloc	FY2008	FY2009	FY2010	FY2011	FY2012	FY2013	2012
Bridge Replacement :	0	0	0	348	763	894	573	-1,878
Federal								
Primary Formula : State	0	0	0	0	0	850	212	-1,878
Bond Match : State Bond	0	0	0	87	191	224	143	-1,878
Match								
Total	0	0	0	435	954	1,968	929	-1,878
		OBLIGA	TIONS (000)'s)				Balance to
Fund Sources		Match	Previous	FY2007	FY2008	FY2009	FY2010	
Federal - BR	 PE	60	0	0	241	0	0	0
,	RW	0	0	0	0	0	0	85
	CN	0	0	0	0	0	0	2,021
PROGRAM NOTE: TIP amd to obligate \$240,596 in BR Funds PE Phase FFY08EBR 05/06/08								

FY2007-2009 STIP Primary
SALEM DISTRICT

ROUTE: 0011 UPC NO.: 77302	PROJECT RTE 11 - REPLACE STRU CREEK (STR# 1013)	CTURE O	NFO /ER TINKE	-	PROGRAM/S Prima		•	<i>Area</i> noke	
STREET NAME:							EST. S	CHEDULE	
JURISDICTION:	Botetourt County				P	E	298	FY2008	
DESCRIPTION:	0.38 MILE EAST ROUTE 822				R	W	88	FY2011	
					<u>C</u> :	N	1,666	FY2013	
					T	0	2,052		
SCOPE OF WORK: BRIDGE REPLACEMENT PROJECT LENGTH: 0.0900 MI STRUCTURE NO.: SUFFICIENCY RATING: PRINCIPAL FUND SOURCE: BR									
	REQ	UIRED ALI	OCATIONS	S (000's)				REQ'D AFTER	
Fund Sources	Prev. Alloc	FY2008	FY2009	FY2010	FY2011	FY2012	FY2013	2012	
:	0	0	0	0	0	0	0	2,052	
		OBLIGA	TIONS (000	's)				Balance to	
Fund Sources		Match	Previous	FY2007	FY2008	FY2009	FY2010	Complete	
Federal - BR	PE	60	0	0	238	0	0	С	
	RW	0	0	0	0	0	0	87	
		0	0	0	0	0	0	1,666	
	CN	U	· ·	·	·	Ū	Ū	1,666	

FY2007-2009 STIP Primary
SALEM DISTRICT

0/ 0 / 0 / 0 / 0 / 0 / 0 / 0 / 0 / 0 /	<i>T</i> 220 - BRIDGE OVE URE #1039	ER BACK	NFO CREEK -	P	ROGRAM Prim			Area MPO
STREET NAME:							EST. S	CHEDULE
JURISDICTION: Roanoke Co	unty				:	PE	387	FY2008
DESCRIPTION: FROM: 4.45	MI ROUTE 419; T	ГО: 3.68 M	11		;	RW	336	FY2011
FRANKLIN (COUNTY LINE					CN	3,356	FY2012
					1	TO	4,079	
	RIDGE REHAB							
PROJECT LENGTH: 0.0000 M	00	ICTURE N	O.:		SUI	FFICIENCY	RATING:	
PRINCIPAL FUND SOURCE: BR								
REQUIRED ALLOCATIONS (000's) REQ'D							REQ'D AFTER	
Fund Sources	Prev. Alloc	FY2008	FY2009	FY2010	FY2011	FY2012	FY2013	2012
Priority Transportation	48	0	0	0	0	0	0	458
Funds : State								
Bridge Replacement :	0	0	0	926	481	481	442	458
Federal								
Primary Formula : State	0	0	0	0	0	331	331	458
Bond Match : State Bond	0	0	0	232	120	120	111	458
Match								
Total	48	0	0	1,158	601	932	883	458
		OBLIGA	TIONS (000)'s)				Balance to
Fund Sources		Match	Previous	FY2007	FY2008	FY2009	FY2010	Complete
Federal - BR	PE	77	0	0	310	0	0	0
	RW	0	0	0	0	0	0	335
	CN	0	0	0	0	0	0	3,356



ROUTE: U000 UPC NO.: 71725	PROJECT 10TH STREET - CONST		NFO GE X-ING	P	ROGRAM/ Urba		<i>MPO</i> Roai	<i>Area</i> noke
						1	New Projec	t
REPORT NOTE:	Bicycle/Pedestrian Improve	ement						
STREET NAME:	10TH STREET						EST. S	CHEDULE
JURISDICTION:	Roanoke					PE	5 C	complete
DESCRIPTION:	FROM: LICK RUN CREEK	; TO: 170 FEE	ΕT			RW	0	N/A
	SOUTH OF SYRACUSE A	VENUE				CN	70 C	complete
						TO	75	
PROJECT LENGTH: PRINCIPAL FUND S		OBLIGA [.]	TIONS (000	's)				Balance t
Fund Sources		Match	Previous	FY2007	FY2008	FY2009	FY2010	Complete
	S PE	0	0	0	0	0	0	
eccerai - STP/HE								
ederal - STP/HE	RW	0	0	0	0	0	0	
ederai - STP/HE	RW CN	0 7	0 0	0 0	0 63	0 0	0	
Federal - STP/HE Federal - MG	=	•	•	•	•	•	•	
	CN	7	0	0	63	0	0	
	CN PE	7 1	0	0	63 0	0	0	
Federal - MG	CN PE RW	7 1 0	0 5 0	0 0	63 0 0	0 0 0	0 0	
	CN PE RW CN	7 1 0	0 5 0	0 0 0 0	63 0 0	0 0 0 0	0 0 0	

ROUTE: U000 UPC NO.: 71740	PROJECT CITY OF ROANOKE - SIG	SNAL IMPR	NFO OVEMENT		PROGRAM Urb			PO Area panoke ect
REPORT NOTE:	City administered project.							
STREET NAME: JURISDICTION: DESCRIPTION:	CITYWIDE Roanoke CITYWIDE					PE RW <u>CN</u> TO	EST. 143 0 1,001 1,144	SCHEDULE Underway N/A FY2006
SCOPE OF WORK: PROJECT LENGTH PRINCIPAL FUND S	: SOURCE: STP	S/TSM	OCATION	Je (NNN) 21.				REQ'D AFTER
Fund Sources	Prev. Alloc	FY2007	FY2008	FY2009	FY2010	FY2011	FY2012	2011
Formula - Urban	859	263						
Local Project Contributions	18	263 5	0	0	0	0	0	0
Local Project			-	•	•	•	•	_
Local Project Contributions	18	268	0	0	0	0	0	0
Local Project Contributions Total	18	268	0 0 TIONS (00	0 0 00's)	0	0	0	0

ROUTE: U000 PROJECT NFO PROGRAM/SYSTEM MPO Area
UPC NO.: 72794 FIRST STREET - APPROACHES & BRIDGE Urban Roanoke

OVER NS RAILWAY YARDS

New Project

REPORT NOTE: Includes FY04 Federal Omnibus Bill allocation; Complete estimate and schedule to be determined

at project scoping.

SCHEDULE STREET NAME: JURISDICTION: Roanoke PΕ 3 Complete **DESCRIPTION:** N/A RW0 N/A CN 2,119 2,121 то

SCOPE OF WORK: BRIDGE REPLACEMENT

PROJECT LENGTH: 0.1000 MI **PRINCIPAL FUND SOURCE:** BRDP

REQUIRED ALLOCATIONS (000's)									
Fund Sources	Prev. Alloc	FY2007	FY2008	FY2009	FY2010	FY2011	FY2012	2010	
Federal Demonstration	497	0	0	0	0	0	0		
Funds									
Formula - Urban	1,200	0	0	0	0	0	0		
Local Project	424	0	0	0	0	0	0		
Contributions									
Total	2,121	0	0	0	0	0	0		

		OBLIGATIONS (00	00's)				Balance	e to
Fund Sources		Match	Previous	FY2005	FY2006	FY2007	Comple	ete
Federal - DEMO	PE	2	290	207	-487	0	-	9
	RW	0	0	0	0	0		0
	CN	124	0	0	497	0		0
Federal - STP	PE	0	0	0	0	0	-	9
	RW	0	0	0	0	0		0
	CN	299	0	0	1,198	0		0
Other	PE	0	0	0	0	0	-	9
	RW	0	0	0	0	0		0
	CN	0	0	0	0	0		0
Federal Total	PE	2	290	207	-487	0	-	9
	RW	0	0	0	0	0		0
	CN	424	0	0	1,695	0		0

PROGRAM NOTE: TIP Amd to obligate an additional \$9,900 of DEMO Funds and to obligate \$1,197,700 of STP

Funds for the CN Phase for FFY06 - ebr

ROUTE: U000 UPC NO.: 688	PROJECT 13TH STREET AND HOLL	.INS ROAD	NFO - 4 LANE		PROGRAM Urb			PO Area panoke
STREET NAME:	HOLLINS RD. EXT.						EST.	SCHEDULE
JURISDICTION:	Roanoke					PE	1,008	Underway
DESCRIPTION:	FROM: ORANGE AVENUE; 1	O: DALE				RW	5,400	FY2007
	AVENUE (INCLUDES BRIDG	E OVER N	&W			CN	9,090	FY2009
	RR AND LICK RUN)					TO	15,498	
SCOPE OF WORKS PROJECT LENGTH PRINCIPAL FUND	I: 1.3000 KM	D CAPACI	TY					
	REQ	UIRED ALI	OCATION	NS (000's)				REQ'D AFTER
Fund Sources	Prev. Alloc	FY2007	FY2008	FY2009	FY2010	FY2011	FY2012	2011
Formula - Urban	9,429	4,522	1,237	0	0	0	0	0
Local Project	192	92	25	0	0	0	0	0
Contributions								
Total	9,621	4,614	1,262	0	0	0	0	0
		OBLIGA	TIONS (00	0's)				
Fund Sources			Match	Previous	FY2006	FY2007	FY2008	
Federal - STP	PE		145	580	0	0	0	
	RW		1,080	0	0	4,320	0	
	CN		0	0	0	0	0	
Other	PE		0	283	0	0	0	
	RW		0	0	0	0	0	
	CN		0	0	0	0	0	
Federal Total	PE		145	580	0	0	0	
	RW		1,080	0	0	4,320	0	
			0					

ROUTE: U000 UPC NO.: 709	PROJECT TENTH STREET - RECON	STRUCTIO)N		PROGRAM Urb			PO Area panoke	
JURISDICTION: DESCRIPTION:	TENTH STREET Roanoke FROM: GILMER AVENUE; TO NORTH ANDREWS ROAD (S AVENUE)					PE RW <u>CN</u>	EST. 1,715 1,254 4,990	SCHEDULE Underway Underway FY2007	
SCOPE OF WORK: PROJECT LENGTH:	AVENUE) TO 7,959 SCOPE OF WORK: NEW CONSTRUCTION PROJECT LENGTH: 0.7830 MI PRINCIPAL FUND SOURCE: S								
Fund Sources			OCATION FY2008	FY2009	FY2010	FY2011	FY2012	REQ'D AFTER	
	Prev. Alloc	FY2007						2011	
Formula - Urban	7,800	0	0	0	0	0	0	0	
Local Project Contributions	159	0	0	0	0	0	0	0	
Total	7,959	0	0	0	0	0	0	0	
PROGRAM NOTE:	U000-128-V12, P102, R20	2, C503							

NFO ROUTE: U000 **PROJECT** PROGRAM/SYSTEM MPO Area **RIVERLAND ROAD - INTERSECTION** Urban UPC NO.: 71741 Roanoke **IMPROVEMENT New Project REPORT NOTE:** City administered project. EST. **SCHEDULE** STREET NAME: RIVERLAND ROAD PΕ JURISDICTION: 120 Underway Roanoke **DESCRIPTION:** AT BENNINGTON STREET RW 100 FY2008 CN800 FY2009 1,020 SCOPE OF WORK: SAFETY/TRAFFIC OPERS/TSM PROJECT LENGTH: PRINCIPAL FUND SOURCE: STP REQ'D AFTER **REQUIRED ALLOCATIONS (000's)** FY2011 **Fund Sources** Prev. Alloc FY2008 FY2009 FY2010 FY2012 FY2013 2011 0 Formula - Urban: Federal: 62 0 0 0 0 STP - Roanoke 62 0 0 0 0 0 0 Formula - Urban: Federal: MG Formula - Roanoke 0 0 0 143 0 0 0 Formula - Urban: State: Match Regd - Roanoke 604 0 0 0 0 O Formula - Urban: State: 0 State Funds - Roanoke 0 53 0 0 0 0 0 Formula - Urban: Federal: Formula STP - Roanoke Formula - Urban: STP 77 0 0 ٥ 0 O 0 Converted from IM: STP Converted from IM -Roanoke 5 0 0 0 0 0 0 Local Project Contributions: Local Match: Formula Local State Match - Roanoke 16 0 0 Local Project Contributions: Local Match: Formula Local Match - Roanoke 1,020 0 0 0 0 0 0 Total **OBLIGATIONS (000's) Fund Sources** Match **Previous** FY2006 FY2007 FY2008 FY2009 Federal - STP: FMIS: 24 96 0 0 0 0 0 0 SURFACE TRANS PROG, UNDERRW 0 0 0 0 0 0 0 0 0 0 200 (H200) CN Federal - STP: FMIS: PΕ 0 0 0 0 0 0 PROJECTED 20 0 n 80 0 0 RW CN 0 0 0 0 0 0

24

PE

Federal Total

96

n

0

0

0

ROUTE: U000 UPC NO.: 11908	PROJECT 10TH STREET - 4 LANES, SIDEWALK	CURB, GI	JTTER, &	ı	PROGRAM Urb			O Area panoke
STREET NAME: JURISDICTION: DESCRIPTION:	TENTH STREET Roanoke FROM: 0.042 MILE NORTH A ROAD: TO: WILLIAMSON RO					PE RW	EST. 527 852 3,165	SCHEDULE Underway Underway FY2007
SCOPE OF WORK: PROJECT LENGTH PRINCIPAL FUND:	I: 1.5000 KM SOURCE: S	IIRED ALI	OCATION.	S (000%)		то	4,544	REO'D AFTER
Fund Sources	Prev. Alloc	FY2007	FY2008	FY2009	FY2010	FY2011	FY2012	2011
Formula - Urban	4,649	0	0	0	0	0	0	-200
Local Project	95	0	0	0	0	0	0	-200
Contributions								
Total	4,744	0	0	0	0	0	0	-200
PROGRAM NOTE:	U000-128-V12, P103, R20	3, C504						

ROUTE: U000 UPC NO.: 19029	PROJECT WONJU STREET EXTENS CURB,GUTTER,SIDEWAL		NFO NES;		PROGRAM Urb			PO Area panoke	
STREET NAME:	WONJU STREET						EST.	SCHEDULE	
JURISDICTION:	Roanoke					PE	635	Underway	
DESCRIPTION:	FROM: COLONIAL AVENUE;	TO:				RW	0	FY2006	
I	BRANDON AVENUE					CN	2741	FY2009	
						TO	3376		
SCOPE OF WORK: SAFETY/TRAFFIC OPERS/TSM PROJECT LENGTH: 0.3000 MI PRINCIPAL FUND SOURCE: STP									
REQUIRED ALLOCATIONS (000's) REQ'D AFTER									
Fund Sources	Prev. Alloc	FY2007	FY2008	FY2009	FY2010	FY2011	FY2012	2010	
Formula - Urban	3,308	0	0	0	0	0	0	0	
Local Project	68	0	0	0	0	0	0	0	
Contributions									
Total	3,376	0	0	0	0	0	0	0	
		OBLIGA	TIONS (00	0's)				Balance to	
Fund Sources			Match	Previous	FY2005	FY2006	FY2007	Complete	
Federal - STP	PE		32	490	1,082	0	0	- 969	
	RW		0	0	0	0	0	0	
	CN		548	0	0	2,193	0	0	
PROGRAM NOTE: TIP Amd to reduce RW obligation to zero (\$0.0) based on revised estimate. To Add CN Phase obligating \$2,192,800 of STP Funds FFY06 -EBR 07/20/06									

ROUTE: 0011 UPC NO.: 52076 REPORT NOTE:	PROJECT RTE 11 - APPERSON DR - IMPROVEMENTS (PE ONL AC STP FY05 - PE \$628,000.	LY)			PROGRAM Urb			PO Area panoke
KEI OKI HOTE.	Αθ στι 1100 1 Ε ψυ20,000.	I L OIII,	acciuing i	und for 137	V & OIV.			
STREET NAME:	APPERSON DRIVE						EST.	SCHEDULE
JURISDICTION:	Salem					PE	2,465	Underway
DESCRIPTION:	AT ROUTE 419 (ELECTRIC R	ROAD)				RW	0	N/A
						CN	0	N/A
						TO	2,465	
SCOPE OF WORK:								
PROJECT LENGTH		JCTURE NO	O. : 217	70, 21771	SU	FFICIENCY	RATING:	34, 27
PRINCIPAL FUND	SOURCE: STP							
		UIRED ALL						REQ'D AFTER
Fund Sources	Prev. Alloc	FY2007	FY2008	FY2009	FY2010	FY2011	FY2012	2011
Formula - Urban	2,755	1,328	1,309	1,331	1,222	1,268	0	
Local Project	56	27	27	27	25	26	0	
Contributions								
Total	2,811	1,355	1,336	1,358	1,247	1,294	0	
i		OBLIGAT	TIONS (00)0's)				
Fund Sources			Match	Previous	FY2006	FY2007	FY2008	
Federal - BR	PE		80	318	0	0	0	_
	RW		0	0	0	0	0	
	CN		0	0	0	0	0	
Federal - STP	PE		413	1,510	144	0	0	
	RW		0	0	0	0	0	
	CN		0	0	0	0	0	
Federal Total	PE		493	1,828	144	0	0	
	RW		0	0	0	0	0	
	CN		0	0	0	0	0	

ROUTE: 0460 UPC NO.: 8753	PROJECT RTE 460 (EAST MAIN STR	PROJECT RTE 460 (EAST MAIN STREET)			PROGRAM/SYSTEM Urban			PO <i>Area</i> panoke
STREET NAME:	EAST MAIN STREET						EST.	SCHEDULE
JURISDICTION:	Salem					PE	2,017	Underway
DESCRIPTION:	FROM: INTERSECTION OF L	YNCHBUF	RG			RW	1,082	FY2006
	TURNPIKE; TO: 0.05MILE EA	ST				CN	4,222	FY2009
	INTERSECTION KESSLER M	ILL ROAD				TO	7,321	
SCOPE OF WORK:	MINOR WIDENING							
PROJECT LENGTH	I: 0.8220 MI							
PRINCIPAL FUND	SOURCE: S							
	REQU	JIRED ALI	OCATION	IS (000's)				REQ'D AFTER
Fund Sources	Prev. Alloc	FY2007	FY2008	FY2009	FY2010	FY2011	FY2012	2011
Formula - Urban	7,363	0	0	0	0	0	0	-193
Local Project	150	0	0	0	0	0	0	-193
Contributions								_
Total	7,513	0	0	0	0	0	0	-193
PROGRAM NOTE:	0460-129-106, PRC							

ROUTE: 0460 UPC NO.: 12532	PROJECT RTE 460 - WIDEN TO 4 LN SWLK, REPLACE BR	S, CURB,	GUTTER,	ı	PROGRAM Urb			PO Area panoke
STREET NAME:	EAST MAIN STREET						EST.	SCHEDULE
JURISDICTION:	Salem					PE	1,898	Complete
DESCRIPTION:	FROM: 0.013 MILE EAST OF	KESSLER				RW	742	Complete
	MILL ROAD; TO: 0.145 MILE	EAST ROU	JTE			CN	4,382	Complete
	419 (NORTH) (ELECTRIC RO	AD)				TO	7,021	
SCOPE OF WORK: PROJECT LENGTH PRINCIPAL FUND	: 0.3800 MI STRU	ICTURE N	O. : 2178	30	SUI	FFICIENCY	RATING:	25
	REQU	JIRED ALI	OCATION	S (000's)				REQ'D AFTER
Fund Sources	Prev. Alloc	FY2007	FY2008	FY2009	FY2010	FY2011	FY2012	2011
Formula - Urban	6,881	0	0	0	0	0	0	0
Local Project	140	0	0	0	0	0	0	0
Contributions								
Total	7,021	0	0	0	0	0	0	0
PROGRAM NOTE:	0460-129-105, P102, R202	, C502, B6	604					

ROUTE: 0311 UPC NO.: 56531	PROJECT RTE 311 - EXT LEFT TURN FR CLEVELAND ST	N LANES 8	& ADD RTL	-	PROGRAM Urb			PO Area panoke
STREET NAME:	THOMPSON MEM BLV						EST.	SCHEDULE
JURISDICTION:	Salem					PE	92	Underway
DESCRIPTION:	THOMPSON MEMORIAL DRI	VE &				RW	33	FY2006
	CLEVELAND AVENUE					CN	389	FY2007
						TO	514	
SCOPE OF WORKS PROJECT LENGTH PRINCIPAL FUND	l:	S/TSM						
	REQU	JIRED ALI	OCATION	S (000's)				REQ'D AFTER
Fund Sources	Prev. Alloc	FY2007	FY2008	FY2009	FY2010	FY2011	FY2012	2011
Formula - Urban	569	0	0	0	0	0	0	-67
Local Project	12	0	0	0	0	0	0	-67
Contributions								_
Total	581	0	0	0	0	0	0	-67
PROGRAM NOTE:	0311-129-101, PRC							

ROUTE: U000 PROJECT PROGRAM/SYSTEM MPO Area
UPC NO.: 11911 HARDY ROAD - WIDEN TO 5 LANES Urban Roanoke

DEFICIT PAYOFF*

REPORT NOTE: CN end date and deficit based on original completion date. New completion date FY04.

STREET NAME: HARDY ROAD EST. SCHEDULE 772 JURISDICTION: Vinton PΕ Complete **DESCRIPTION:** RW FROM: NIAGARA ROAD; TO: ECL VINTON 1,419 Complete CN3,574 Complete

TO 5,765

SCOPE OF WORK: MAJOR WIDENING

PROJECT LENGTH: 1.6090 KM **PRINCIPAL FUND SOURCE:** S

	REQU	JIRED ALI	OCATION	IS (000's)				REQ'D AFTER
Fund Sources	Prev. Alloc	FY2007	FY2008	FY2009	FY2010	FY2011	FY2012	2011
Formula - Urban	5,342	0	0	0	0	0	0	-344
Payout Deficit - Urban	658	0	0	0	0	0	0	-344
Local Project	109	0	0	0	0	0	0	-344
Contributions								
Total	6,109	0	0	0	0	0	0	-344
PROGRAM NOTE: U000-1	49-107, PRC							

	ECT ADE CORRIDOR WI ANES & SIDEWALI		NFO GUTTER		PROGRAM Urb			PO Area panoke
STREET NAME: WALNUT	AVENUE						EST.	SCHEDULE
JURISDICTION: Vinton						PE	597	Underway
DESCRIPTION:						RW	3,657	FY2009
						CN	3,580	FY2014
						TO	7,834	
SCOPE OF WORK: RECO PROJECT LENGTH: PRINCIPAL FUND SOURCE:	NSTRUCTION STP							
Fund Courses		JIRED ALL			EV2246	EV0044	EV0040	REQ'D AFTER
Fund Sources	Prev. Alloc	FY2007	FY2008	FY2009	FY2010	FY2011	FY2012	2011
Formula - Urban	460	416	410	417	383	397	0	5,299
Local Project	9	8	8	9	8	8	0	5,299
Contributions	150	405	410	406	201	406	0	
Total	469	425	419	426	391	406	U	5,299
		OBLIGA [®]	TIONS (00	0's)				
Fund Sources			Match	Previous	FY2006	FY2007	FY2008	
Federal - AC	PE		119	0	478	0	0	
	RW		0	0	0	0	0	
	CN		0	0	0	0	0	
Federal - STP	PE		0	0	0	0	0	
	RW		0	0	0	0	0	
	CN		0	0	0	0	0	
Federal - AC CONVERSION	PE		104	0	0	416	0	
	RW		0	0	0	0	0	
	CN		0	0	0	0	0	
Federal Total	PE		104	0	0	416	0	
	RW		0	0	0	0	0	
	CN		0	0	0	0	0	

ROUTE: U000 UPC NO.: 80554 REPORT NOTE:	PROJECT DEVELOP ELM AVENUE T Estimates & schedule requi	O URBAN 6	NFO S LANES	PR	OGRAMISY Urban		<i>MPO</i> ew Projec	Area t
STREET NAME: JURISDICTION: DESCRIPTION: SCOPE OF WORK: PROJECT LENGTH:	Roanoke RECONSTRUCTION				ESTIMATI PE RW CN TO	ED COST (0	000's) S 0 0 0 0	CHEDULE N/A N/A N/A
T KOOLOT ELNOTH.	REQUIRED A	LLOCATIO	NS (000's)					REQ'D AFT
Fund Sources	Prev. Alloc	FY2007	FY2008	FY2009	FY2010	FY2011	FY2012	2012
Formula: Federal	697	0	0	0	0	172	257	
Formula: State	180	0	0	0	0	39	58	
Formula: Federal	103	0	0	0	0	0	0	
Local Project Contributions:	Local Match 20	0	0	0	0	4	6	
Total	1,000	0	0	0	0	216	321	-1,536

Urban FY2006-2008 SALEM DISTRICT

ROUTE: U000 UPC NO.: 80555	PROJECT DEVELOP CAMPBELL AVE	DEVELOP CAMPBELL AVENUE TO URBAN 3				/STEM	MPC	Area
REPORT NOTE:	Estimates & schedule requir	ed.				Ne	ew Projec	t
STREET NAME:					ESTIMAT	ED COST (0	00's) S	CHEDULE
JURISDICTION:	Roanoke				PE		0	N/A
DESCRIPTION:					RW		0	N/A
					CN		0	N/A
SCOPE OF WORK: PROJECT LENGTH:	RECONSTRUCTION				ТО		0	
	REQUIRED AL	LOCATIO	NS (000's)					REQ'D AFT
Fund Sources	Prev. Alloc	FY2007	FY2008	FY2009	FY2010	FY2011	FY2012	2012
Formula: Federal	1,440	0	0	0	0	172	257	
Formula: State	324	0	0	0	0	39	58	
Formula: Federal	0	0	0	0	0	0	0	
Local Project Contributions:	Local Match 36	0	0	0	0	4	6	
Total	1,800	0	0	0	0	216	321	-2,336

ROUTE: U000 UPC NO.: 80556	PROJECT DEVELOP COLONIAL AVI	EVELOP COLONIAL AVENUE TO URBAN 3 & 4						Area
REPORT NOTE:	Estimates & schedule requ	ired.						
STREET NAME:					ESTIMAT	ED COST (0	00's) S	CHEDULE
JURISDICTION:	Roanoke				PE	•	0	N/A
DESCRIPTION:					RW		0	N/A
					CN		0	N/A
SCOPE OF WORK: PROJECT LENGTH:	RECONSTRUCTION				ТО		0	
	REQUIRED A	LLOCATIO	NS (000's)					REQ'D AFT
Fund Sources	Prev. Alloc	FY2007	FY2008	FY2009	FY2010	FY2011	FY2012	2012
Formula: Federal	1,200	0	0	0	0	172	257	
Formula: State	270	0	0	0	0	39	58	
Formula: Federal	0	0	0	0	0	0	0	
Local Project Contributions:	Local Match 30	0	0	0	0	4	6	
Total	1,500	0	0	0	0	216	321	-2,036

ROUTE: U000 UPC NO.: 80557	PROJECT MISC. INTERSECTION IMPINCLUDE TURN LANES, ET	ROVEMEN	NFO TS TO	PR	OGRAM/S\ Urban	/STEM	MPC) Area
REPORT NOTE:	Estimates & schedule requir	ed.				Ne	ew Projec	et
STREET NAME:					ESTIMAT	ED COST (0	00's) S	CHEDULE
JURISDICTION:	Roanoke				PE		0	N/A
DESCRIPTION:					RW		0	N/A
					CN		0	N/A
SCOPE OF WORK: PROJECT LENGTH:	SAFETY/TRAFFIC OPERS/	TSM			ТО		0	
	REQUIRED A	LLOCATIO	NS (000's)					REQ'D AFT
Fund Sources	Prev. Alloc	FY2007	FY2008	FY2009	FY2010	FY2011	FY2012	2012
Formula: Federal	2,400	0	0	0	0	172	257	
Formula: State	540	0	0	0	0	39	58	
Formula: Federal	0	0	0	0	0	0	0	
Local Project Contributions:	Local Match 60	0	0	0	0	4	6	
Total	3,000	0	0	0	0	216	321	-3,536

ROUTE: U000 UPC NO.: 80558	PROJECT CORRIDOR IMPROVEMENT HERSHBERGER ROAD	S ON	О	PROGI	RAM/SYS Urban			Area
REPORT NOTE:	Estimates & schedule require	ed.				Ne	w Projec	t
STREET NAME:				Е	STIMATE	D COST (0	00's) S	CHEDULE
JURISDICTION: DOK	Roanoke Voanoke	/allev	Area	MPOF	Έ		0	N/A
DESCRIPTION:	- Roalloke	valley.	Aica	IVII O	W		0	N/A
Valley					N		0	N/A
SCOPE OF WORK: PROJECT LENGTH:	SAFETY/TRAFFIC OPERS/IV ADJUST REQUIRED AL	MEN LOCATIONS	(000's)	Т	O		0	REQ'D AFT
Fund Sources	Pleaprev. Alloc	a follo	Mina	FY2009 F	Y2010	FY2011	FY2012	2012
Formula: Federal missi	on update 600	nan <mark>¢</mark> ia	1 0 -	rmatic	0	172	257	
Formula: State	upualeq ₁₈₀	I allola	l inofo	111102110	0	39	58	
Formula: Federal	0	0	0	0	0	0	0	
Local Project Contributions: L	ocal Match 20	0	0	0	0	4	6	
Total	1,000	0	0	0	0	216	321	-1,536

ROUTE: U000 UPC NO.: 80558	PROJECT CORRIDOR IMPROVEME HERSHBERGER ROAD	ENTS ON	NFO	,	PROGRAM Urb			PO Area panoke
DESCRIPTION:	Roanoke FROM: COVE ROAD; TO: W ROAD	'ILLIAMSON	N			PE RW CN TO	EST. 100 100 1,800 2,000	SCHEDULE Underway FY2008 FY2012
SCOPE OF WORK: PROJECT LENGTH: PRINCIPAL FUND S	: SOURCE: STP REG		LOCATION					
Fund Sources	Prev. Alloc	FY2008	FY2009	FY2010	FY2011	FY2012	FY2013	
Urban Formula :	Federal 800	0	0	0	0	0	0	
Urban Formula :	State 180	0	0	0	39	58	0	
Match								
Urban Formula :	Federal 0	0	0	0	0	0	0	
Local Project	20	0	0	0	4	6	0	
Contributions :	Local							
Match								
Federal Formula	STP : 0	0	0	0	172	257	0	
Federal								
Total	1,000	0	0	0	216	321	0	
		OBLIGA	TIONS (000)'s)				
Fund Sources		Match	Previous	FY2007	FY2008	FY2009	FY2010	
Federal - STP	PE	21	80	0	5	0	0	
	RW	21	0	0	85	0	0	
	CN	0	0	0	0	0	0	
PROGRAM NOTE:	TIP Amd to obligate \$4,98 FFY08EBR 01/16/08	36 STP Fun	ds PE Phas	e;\$84,986	STP Fund	s RW Phas	e	

June 16, 2008

	PROJECT NFO PROGRAM/SYSTEM MPO TRANSIT CORRIDOR IMPROVEMENTS Urban							O Area
						Ne	w Proje	ct
REPORT NOTE: E	stimates & schedule require	ed.						
STREET NAME:	20 			ES	STIMATE	D COST (00	00's)	SCHEDULE
JURISDICTION: R	toanoke			P P	E		0	N/A
DESCRIPTION: Oanol	Roanoke \	zaliey z	trea i	VIPO R	VV		0	N/A
Velley				C	Ν		0	N/A
SCOPE OF WORK: S	AFETY/TRAFFIC OPERS/1	ΓSM		T	С		0	
PROJECT LENGTH:	W ADJUST	MEN.	Т					
Danian	REQUIRED AL	LOCATIONS	(000's)					REQ'D AFT
Fund Sources	Please Alloc	FY2007	Y2008	FY2009 F	/2010	FY2011	FY2012	2012
Formula: Federal OMMISS	updated92ii	nancial	in O	mation.	0	0	0	
Formula: State	21	0	0	0	0	0	0	
Formula: Federal	0	0	0	0	0	0	0	
Local Project Contributions: Loc	al Match 2	0	0	0	0	0	0	
Total	115	0	0	0	0	0	0	-115

ROUTE: U000 UPC NO.: 80560	PROJECT DEVELOP NORFOLK AVE LANES	EVELOP NORFOLK AVENUE TO URBAN 3					MPO Area		
REPORT NOTE:	Estimates & schedule requi	red.							
STREET NAME:					ESTIMAT	ED COST (0	000's) S	CHEDULE	
JURISDICTION:	Roanoke				PE		0	N/A	
DESCRIPTION:					RW		0	N/A	
					CN		0	N/A	
SCOPE OF WORK: PROJECT LENGTH:	RECONSTRUCTION				ТО		0		
	REQUIRED A	LLOCATIO	NS (000's)					REQ'D AFT	
Fund Sources	Prev. Alloc	FY2007	FY2008	FY2009	FY2010	FY2011	FY2012	2012	
Formula: Federal	400	0	0	0	0	101	257		
Formula: State	90	0	0	0	0	39	58		
Formula: Federal	0	0	0	0	0	71	0		
Local Project Contributions:	Local Match 10	0	0	0	0	4	6		
Total	500	0	0	0	0	216	321	-1,036	

ROUTE: UPC NO.: 80559	PROJECT TRANSIT CO	RRIDOR IMP	ROVEMEN	NFO NTS	P	PROGRAM Urb	/SYSTEM an		O Area panoke
STREET NAME:								EST.	SCHEDULE
JURISDICTION: F	Roanoke						PE	15	FY2008
DESCRIPTION:	CITYWIDE						RW	0	N/A
							CN	100	FY2009
							TO	115	
SCOPE OF WORK:	SAFETY/TRA			_					
PROJECT LENGTH: PRINCIPAL FUND SC			ICTURE N	O.:		SUI	FFICIENCY	RATING:	
				LOCATIONS					
Fund Sources		Prev. Alloc	FY2008	FY2009	FY2010	FY2011	FY2012	FY2013	
Urban Formula : 1	Federal	92	0	0	0	0	0	0	
Urban Formula :	State	21	0	0	0	0	0	0	
Match									
Local Project		2	0	0	0	0	0	0	
Contributions : 1	Local								
Match									
Total		115	0	0	0	0	0	0	
			OBLIGA	TIONS (000	's)				
Fund Sources			Match	Previous	FY2007	FY2008	FY2009	FY2010	
Federal - STP	PE		3	0	0	12	0	0	
	RW		0	0	0	0	0	0	
	CN		0	0	0	0	0	0	
Federal - EB	PE		0	0	0	0	0	0	
	RW		0	0	0	0	0	0	
	CN		20	0	0	0	80	0	
Federal Total	PE		3	0	0	12	0	0	
	RW		0	0	0	0	0	0	
	CN		20	0	0	0	80	0	
PROGRAM NOTE:	TIP Amd to ol FFY09EBR		00 of STP I	Funds PE P	hase FFY	08 and \$80),000 EB F	unds CN P	hase

Urban FY2006-2008 SALEM DISTRICT

ROUTE: U000 UPC NO.: 80561	PROJECT DEVELOP ORANGE AVEN LANES	PR	PROGRAM/SYSTEM Urban) Area		
REPORT NOTE:	Estimates & schedule requi	red.				Ne	ew Projec	et
STREET NAME:					ESTIMAT	ED COST (0	00's) S	SCHEDULE
JURISDICTION:	Roanoke				PE		0	N/A
DESCRIPTION:					RW		0	N/A
					CN		0	N/A
SCOPE OF WORK: PROJECT LENGTH:	RECONSTRUCTION				TO		0	
	REQUIRED A	LLOCATIO	NS (000's)					REQ'D AFT
Fund Sources	Prev. Alloc	FY2007	FY2008	FY2009	FY2010	FY2011	FY2012	2012
Formula: Federal	4,709	0	0	0	0	40	221	
Formula: State	1,122	0	0	0	0	48	138	
Formula: Federal	0	0	0	0	0	172	35	
Local Project Contributions:	Local Match 119	0	0	0	0	5	8	
Total	5,950	0	0	0	0	265	402	-6,618

ROUTE: U000 UPC NO.: 80562	PROJECT SIGNALS & ITS - PHASE II		NFO	PR	OGRAM/SY Urban	MPC	Area	
						Ne	ew Projec	t
REPORT NOTE:	Estimates & schedule requi	red.						
STREET NAME:					ESTIMATI	ED COST (0	000's) S	CHEDULE
JURISDICTION:	Roanoke				PE		0	N/A
DESCRIPTION:					RW		0	N/A
					CN		0	N/A
SCOPE OF WORK:	SAFETY/TRAFFIC OPERS	/TSM			TO		0	
PROJECT LENGTH:								
	REQUIRED A	LLOCATIO	NS (000's)					REQ'D AFT
Fund Sources	Prev. Alloc	FY2007	FY2008	FY2009	FY2010	FY2011	FY2012	2012
Formula: Federal	400	0	0	0	0	0	0	
Formula: State	90	0	0	0	0	119	58	
Formula: Federal	0	0	0	0	0	93	257	
Local Project Contributions:	Local Match 10	0	0	0	0	4	6	
Total	500	0	0	0	0	216	321	-1,036

07 0 110 10101	ECT 1 - CITY OF SALEM ACEMENT	- BRIDGE	FO	P	PROGRAM Urb		<i>MPO Area</i> Roanoke		
STREET NAME:							EST.	SCHEDULE	
JURISDICTION: Salem						PE	98	Underway	
DESCRIPTION : COLORAI	DO STREET OVER	ROANOKI	=			RW	0	N/A	
RIVER						CN	4,202	FY2008	
						TO	4,300		
SCOPE OF WORK: BRIDG PROJECT LENGTH: 0.0000 PRINCIPAL FUND SOURCE:	GE REPLACEMENT) MI STRU STP/REVS	ICTURE N	O.:		SUI	FFICIENCY	'RATING:		
	REQU	JIRED ALI	OCATIONS	S (000's)				REQ'D AFTER	
Fund Sources	Prev. Alloc	FY2008	FY2009	FY2010	FY2011	FY2012	FY2013	2012	
Revenue Sharing Funds	1,490	0	0	0	0	0	0	-525	
.Formula - Urban	727	68	0	0	0	0	0	-525	
.Local Project	24	8	0	0	0	0	0	-525	
Contributions									
Locally Administered and	d 218	0	0	0	0	0	0	-525	
Funded									
.SAFETEA-LU Earmarks	792	334	314	76	0	0	0	-525	
.Federal STP	396	377	0	0	0	0	0	-525	
Total	3,647	787	314	76	0	0	0	-525	
		OBLIGA	TIONS (000	's)				Balance to	
Fund Sources		Match	Previous	FY2007	FY2008	FY2009	FY2010	Complete	
Federal - STP	PE	0	0	0	0	0	0		
	RW	0	0	0	0	0	0		
	CN	259	0	0	1,036	0	0		
Other	PE	0	2	0	0	0	0		
	RW	0	0	0	0	0	0		
	CN	0	0	0	1,488	0	0		
Federal - SAFETEA-LU	PE	19	0	77	0	0	0		
	RW	0	0	0	0	0	0		
	CN	284	0	0	1,135	0	0		
Federal Total	PE	19	0	77	0	0	0	0	
	RW	0	0	0	0	0	0	C	

ROUTE: 0000 UPC NO.: 86672	PROJECT HSIP Proactive Safety Pro Roanoke	jects City	of		PROGRAM Urb			PO Area panoke			
STREET NAME:							EST.	SCHEDULE			
JURISDICTION: R	Roanoke					PE	46	FY2008			
DESCRIPTION:						RW	0	N/A			
22001						CN	340	FY2009			
						TO	387				
SCOPE OF WORK:											
PROJECT LENGTH:	_ STRU		SU	FFICIENCY	RATING:						
PRINCIPAL FUND SOURCE:											
REQUIRED ALLOCATIONS (000's)											
Fund Sources	Prev. Alloc	FY2008	FY2009	FY2010	FY2011	FY2012	FY2013	-			
Highway Safety	0	39	0	0	0	0	0				
Improvements : St	ate Match										
Highway Safety	0	348	0	0	0	0	0				
Improvements : Fe	ederal										
Total	0	387	0	0	0	0	0	_			
		OBLIGA	TIONS (000)'s)							
Fund Sources		Match	Previous	FY2007	FY2008	FY2009	FY2010				
Federal - HSIP	PE	5	0	0	42	0	0				
	RW	0	0	0	0	0	0				
	CN	34	0	0	0	306	0				
PROGRAM NOTE:	TIP Amd to obligate \$41,77 FFY09EBR 10/24/07	Ό HSIP Fι	unds PE Ph	ase FFY0	8 & \$306,3	22 HSIP Fu	ınds CN P	hase			

ROUTE: 0000 UPC NO.: 87187	PROJECT ROANOAKE CITY - SRTS	PROJECT	NFO - ADDISON	-	PROGRAM Urb		MPO Area Roanoke			
	MIDDLE SCHOOL									
STREET NAME:							EST.	SCHEDULE		
JURISDICTION:	Roanoke					PE	33	FY2008		
DESCRIPTION:	FROM: Area within 1.2 miles of	f Addison	MS;			RW	0	N/A		
	TO: Area within 1.2 miles of Addison MS						293	FY2009		
						TO	326			
SCOPE OF WORK: SAFETY/TRAFFIC OPERS/TSM										
PROJECT LENGTH: _ STRUCTURE NO.: SUFFICIENCY RATING:										
PRINCIPAL FUND S	SOURCE:									
			OCATIONS					REQ'D AFTER		
Fund Sources	Prev. Alloc	FY2008	FY2009	FY2010	FY2011	FY2012	FY2013	2012		
Safe Routes to	School: 0	326	0	0	0	0	0	0		
Federal										
		OBLIGA	TIONS (000	•				Balance to		
Fund Sources		Match	Previous	FY2007	FY2008	FY2009	FY2010	Complete		
Federal - SRS	PE	0	0	0	33	0	0	0		
	RW	0	0	0	0	0	0	0		
	NN									
	CN	0	0	0	0	293	0	0		

ROUTE: 0000	E: 0000 PROJECT NFO PROGRAM/SYSTEM MP								
UPC NO.: 87188	ROANOKE CITY - SRTS P PARK ELEMENTARY SCH		FOREST		Urb	an	Ro	panoke	
STREET NAME:							EST.	SCHEDULE	
JURISDICTION:	Roanoke					PE	22	FY2008	
DESCRIPTION:	DESCRIPTION: FROM: Area within 1.5 miles of Forest Park						0	N/A	
			CN	197	FY2009				
	ES; TO: Area within 1.5 miles of Forest Park ES TO 219								
SCOPE OF WORK: SAFETY/TRAFFIC OPERS/TSM									
PROJECT LENGTH:	PROJECT LENGTH: _ STRUCTURE NO.:						Y RATING:		
PRINCIPAL FUND S	OURCE:								
	REQ	JIRED ALL	OCATIONS	S (000's)				REQ'D AFTER	
Fund Sources	Prev. Alloc	FY2008	FY2009	FY2010	FY2011	FY2012	FY2013	2012	
Safe Routes to S	chool: 0	219	0	0	0	0	0	0	
Federal									
			TIONS (000	,				Balance to	
Fund Sources		Match	Previous	FY2007	FY2008	FY2009	FY2010	Complete	
Federal - SRS	PE	0	0	0	22	0	0	0	
	RW	0	0	0	0	0	0	0	
	CN	0	0	0	0	197	0	0	
PROGRAM NOTE:	TIP Amd to obligate \$21,86 FFY09EBR 03/12/08	67 in SRS I	PE Phase F	FY08 and	\$196,804	in SRS CN	N Phase		

ROUTE: 0605 UPC NO.: 15194 REPORT NOTE:	PROJECT ROUTE 605 Cougar Lane					PROGRAM Secon			PO Area panoke
STREET NAME: JURISDICTION: DESCRIPTION:	COUGAR LANE Botetourt County						PB RW <u>CN</u> TO	EST. 525 426 2,298 3,249	SCHEDULE Complete Complete Complete
SCOPE OF WORK: PROJECT LENGTH PRINCIPAL FUND	I: 0.9900 MI		IIPED ALI	_OCATION	IS (000's)				REQ'D AFTER
Fund Sources		Prev. Alloc	FY2007	FY2008	FY2009	FY2010	FY2011	FY2012	2011
Formula - Seconda	ary	3,249	0	0	0	0	0	0	0

	CT 2 - RECONSTRUCT /EMENTS)	FION (CUR	NFO RVE	P	ROGRAM Secon	/SYSTEM idary		PO Area panoke	
	TION IMPROVEMI	ENTS ON	RTE 652 M	OUNTAIN	PASS RD	@ INT RTE	∃ 658		
STREET NAME: MOUNTAIN	I PASS RD						EST.	SCHEDULE	
JURISDICTION: Botetourt C	ounty					PE	188	Complete	
DESCRIPTION: FROM: 0.09	9 MILE WEST ROL	JTE 658				RW	190	Underway	
SOUTH; TO	D: 0.06 MILE EAST	ROUTE 6	658			CN	995	FY2008	
SOUTH						TO	1,373		
SCOPE OF WORK: RECON PROJECT LENGTH: 0.1500 M	STRUCTION MI								
PRINCIPAL FUND SOURCE:	STP								
	REQU	JIRED ALI	LOCATION	S (000's)					
Fund Sources	Prev. Alloc	FY2008	FY2009	FY2010	FY2011	FY2012	FY2013		
Formula - Secondary	770	200	72	0	0	0	0		
		OBLIGA	TIONS (000)'s)					
Fund Sources		Match	Previous	FY2007	FY2008	FY2009	FY2010		
Federal - AC	PE	0	0	0	0	0	0		
	RW	0	0	0	0	0	0		
	CN	61	0	0	243	0	0		
Federal - STP	PE	18	53	18	0	0	0		
	RW	38	0	152	0	0	0		
	CN	138	0	0	553	0	0		
Federal - AC CONVERSION	PE	0	0	0	0	0	0		
	RW	0	0	0	0	0	0		
	CN	14	0	0	0	57	0		
Other	PE	0	88	0	0	0	0		
	RW	0	0	0	0	0	0		
	CN		-						
		18	53	18	0	0	0		
Federal Total	PE RW	38	0	152	0	0	0		

ROUTE: 0652 PROJECT NFO PROGRAM/SYSTEM MPO Area
UPC NO.: 18721 RTE 652 - RECONSTRUCTION (CURVE Secondary Roanoke

IMPROVEMENTS)

REPORT NOTE: INTERSECTION IMPROVEMENTS ON RTE 652 MOUNTAIN PASS ROAD @INT RT 653

(HUMBERT ROAD)

STREET NAME: EST. **SCHEDULE** JURISDICTION: **Botetourt County** PΕ 191 Complete **DESCRIPTION:** FROM: 0.06 MILE WEST ROUTE 653; TO: RW184 Underway 0.07 MILE EAST ROUTE 653 621 FY2008 CN

996

TO

SCOPE OF WORK: RECONSTRUCTION

PROJECT LENGTH: 0.1300 MI **PRINCIPAL FUND SOURCE**: STP

REQUIRED ALLOCATIONS (000's)										
Fund Sources Prev. Alloc FY2008 FY2009 FY2010 FY2011 FY2012 FY2013										
Formula - Secondary	315	30	32	0	0	0	0	250		
Federal STP	120	120	129	0	0	0	0	250		
Total	435	150	161	0	0	0	0	250		

		OBLIGA	TIONS (000	's)				Balance to
Fund Sources		Match	Previous	FY2007	FY2008	FY2009	FY2010	Complete
Federal - AC	PE	0	0	0	0	0	0	
	RW	0	0	0	0	0	0	
	CN	82	0	0	329	0	0	
Federal - STP	PE	24	84	12	0	0	0	
	RW	37	142	4	0	0	0	
	CN	42	0	0	168	0	0	
Federal - AC CONVERSION	PE	0	0	0	0	0	0	
	RW	0	0	0	0	0	0	
	CN	32	0	0	0	129	0	
Other	PE	0	71	0	0	0	0	
	RW	0	0	0	0	0	0	
	CN	0	0	0	0	0	0	
Federal Total	PE	24	84	12	0	0	0	0
	RW	37	142	4	0	0	0	0
	CN	74	0	0	168	129	0	250

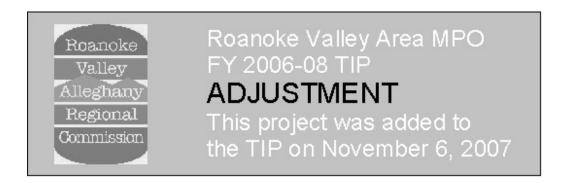
PROGRAM NOTE: TIP Amd FFY07 to obligate \$12,000 of STP PE Phase, \$4,480 of STP RW FFY07; \$168,240

STP and \$328,925 AC-STP CN Phase FFY08 and \$128,880 AC-Conv FFY09. EBR 05/21/07

07 0 77011 17000	ECT E 738 & 62' LONG.	NFO		PROGRAM Secon			<i>MPO Area</i> Roanoke		
STREET NAME: WEBSTE	R ROAD							EST.	SCHEDULE
JURISDICTION: Botetourt	County						PE	150	Underway
DESCRIPTION:							RW	43	FY2006
							CN	778	FY2008
SCOPE OF WORK: RELO PROJECT LENGTH: 0.1450	CATION 0 MI	STRU	CTURE N	O.: 331	5	SUI	TO FFICIENCY	971 (RATING :	80
PRINCIPAL FUND SOURCE:	BROS								
Fund Sources	Danie			OCATION		FY2010	FV0044	EV0040	REQ'D AFTER
	Prev.	675	FY2007 85	FY2008 90	FY2009 123	F Y 2010 0	FY2011 0	FY2012 0	2011
Formula - Secondary		6/5	85	90	123	U	U	U	-2
			OBLIGA	TIONS (00	0's)				
Fund Sources				Match	Previous	FY2006	FY2007	FY2008	
Federal - AC	PE			0	0	0	0	0	
	RW			0	0	0	0	0	
	CN			55	0	0	221	0	
Federal - BR	PE			12	48	0	0	0	
	RW			9	0	34	0	0	
	CN			100	0	0	402	0	
Federal - AC CONVERSION	PE			0	0	0	0	0	
	RW			0	0	0	0	0	
	CN			8	0	0	0	30	
Other	PE			0	90	0	0	0	
	RW			0	0	0	0	0	
	CN			0	0	0	0	0	
Federal Total	PE			12	48	0	0	0	
	RW			9	0	34	0	0	
	CN			108	0	0	402	30	

IN	PROJECT ROUTE 779 C STP FY06-CN NTERSECTION eatawba Road		ENTS AT I	NFO	672.	PROGRAM Secon			PO Area panoke	
•	ATAWBA RD otetourt County						PE RW <u>CN</u> TO	EST. 456 545 2,459 3,460	SCHEDULE Underway Underway FY2007	
SCOPE OF WORK: PROJECT LENGTH: PRINCIPAL FUND SO	RECONSTRU 0.4100 MI URCE: STF	STRU	JCTURE N			SU	FFICIENCY	' RATING:		
					NS (000's)				REQ'D AFTER	
Fund Sources		Prev. Alloc	FY2007	FY2008	FY2009	FY2010	FY2011	FY2012	2011	
-	Formula - Secondary 2,381 510 420 419 0 0 0 -271 OBLIGATIONS (000's)									
Fund Sources				Match	Previous	FY2006	FY2007	FY2008		
Federal - AC	PE			0	0	0	0	0		
	RW			0 138	0	0	0	0		
Talamal amp	CN			138	0	551 0	0	0		
Federal - STP	PE RW			109	436	0	0	0		
	RW CN			354	430	0	1,416	0		
Federal - AC CONVER				0	0	0	0	0		
- Jaciai Mc CONVER	RW			0	0	0	0	0		
	CN			112	0	0	152	297		
Other	PE			0	456	0	0	0		
	RW			0	0	0	0	0		
	CN			0	0	0	0	0		
Federal Total	PE			0	0	0	0	0		
	RW			109	436	0	0	0		
	CN			466	0	0	1,568	297		

OUTE: 0779 PC NO.: 87698	PROJECT RTE. 779 - DEMOLIT	NFO	FO PROGRAM/SYSTEM Secondary				<i>MPO Area</i> Roanoke	
REET NAME:	Catawba Road						EST.	SCHEDULE
IRISDICTION:	Botetourt County					PE	0	N/A
ESCRIPTION:	Parcel 4 at the int. Rte. 7	779 and 672				RW	18	FY2008
-	This project is being s	eparated from	the parent	project (UPC 5280)3) <u>cn</u>	0	N/A
	n order for demolition					TO	18	
OPE OF WORK:	DEMOLITION OF BL	•			Ü			
ROJECT LENGTH:		STRUCTURE N			SUI	FFICIENCY	RATING:	
RINCIPAL FUND S	OURCE: STP							
		REQUIRED AL	LOCATIONS	S (000's)				
nd Sources	Prev. A	Alloc FY2008	FY2009	FY2010	FY2011	FY2012	FY2013	
condary Formul	.a :	18 0	0	0	0	0	0	
deral/State								
		OBLIGA	TIONS (000	's)				
nd Sources		Match	Previous	FY2007	FY2008	FY2009	FY2010	
deral - STP	PE	0	0	0	0	0	0	
	RW	4	0	0	14	0	0	
	CN	0	0	0	0	0	0	
ROGRAM NOTE:	=	0	0	0	0	0	•	•



 ROUTE:
 0601
 PROJECT
 PROGRAM/SYSTEM
 MPO Area

 UPC NO.:
 3672
 HOLLINS ROAD
 Secondary
 Roanoke

 REPORT NOTE:
 S.R. = 76.5 & 96 FEET LONG.

Fed. No. 14973

EST. **SCHEDULE** STREET NAME: **HOLLINS ROAD** JURISDICTION: Roanoke County PΕ 2,300 Complete **DESCRIPTION:** RW 1,863 Complete CN 7,501 Complete

TO 11,663

SCOPE OF WORK: RECONSTRUCTION

PROJECT LENGTH: 2.5700 KM STRUCTURE NO.: 26085 SUFFICIENCY RATING: --

PRINCIPAL FUND SOURCE: S

REQ'D AFTER REQUIRED ALLOCATIONS (000's) Prev. Alloc FY2008 FY2009 FY2010 FY2011 FY2012 **Fund Sources** FY2007 2011 1,890 954 1,036 0 7,783 Formula - Secondary

ROUTE: 0613 **PROJECT NFO** PROGRAM/SYSTEM MPO Area **MERRIMAN ROAD** Roanoke UPC NO.: 18723 Secondary EST. **SCHEDULE** STREET NAME: MERRIMAN ROAD JURISDICTION: Roanoke County PΕ 909 Underway **DESCRIPTION:** RW 3,122 FY2008 N/A CN 6,178 10,209 SCOPE OF WORK: RECONSTRUCTION PROJECT LENGTH: 1.3100 MI PRINCIPAL FUND SOURCE: REQ'D AFTER **REQUIRED ALLOCATIONS (000's) Fund Sources** Prev. Alloc FY2007 FY2008 FY2009 FY2010 FY2011 FY2012 2011 Formula - Secondary 450 0 239 9,520 **OBLIGATIONS (000's) Previous** Match FY2006 FY2008 **Fund Sources** FY2007 Federal - STP PΕ 24 96 0 0 0 0 0 0 0 0 RW 0 0 0 O 0 CN0 330 0 0 Other 0 PE 0 0 0 0 0 RWn 0 0 n ٥ CN**Federal Total** 24 96 0 0 0 PΕ RW 0 0 0 0 0 CN0 0 0 0 0

ROUTE: 0679 PROJ. UPC NO.: 58279 BUCK REPORT NOTE: \$122,000	NFO 01	F	PROGRAM Secon		<i>MPO Area</i> Roanoke		
STREET NAME: BUCK MC						EST.	SCHEDULE
JURISDICTION: Roanoke	County				PE	571	Underway
DESCRIPTION:					RW	1,330	Underway
					CN	3,655	FY2006
SCOPE OF WORK: RELOGISTATION OF THE NAME O	CATION O MI				TO	5,556	
PRINCIPAL FUND SOURCE:	STP						
Roanoke	Roanedure	D ALLOCATION	S (000's)	PO			REQ'D AFTER
Fund Sources Valley	Prev. Alloc FY		FY2009	FY2010	FY2011	FY2012	2011
Revenue Sharing Funds	-2_{122}	0 0	0	0	0	0	890
Formula - Secondeghan		IMENT	585	762	1,120	0	890
Total Regional	Please se	e followii	1g pa	ges fo	1,120	0	890
Fund Sources Commission	updated if	BLIGATIONS (DCC Match)'s) Previous	ation.	FY2007	FY2008	
Federal - STP	PE	57	157	70	0	0	
	RW	266	Ū	Ū	Ū	1,064	
	CN	0	0	0	0	0	
Other	PE	0	288	0	0	0	
	RW	0	0	0	0	0	
	CN	0	0	0	0	0	
Federal Total	PE	57	157	70	0	0	
	RW	266	0	0	0	1,064	
	CN	0	0	0	0	0	

FY2007-2009 STIP SALEM DISTRICT

ROUTE: 0679 UPC NO.: 58279 REPORT NOTE:	PROJECT RTE 679 - RE \$122,000 Supp.			NFO	ı	PROGRAM Secon		•	<i>Area</i> noke
STREET NAME: JURISDICTION: DESCRIPTION:	BUCK MOUNTAL Roanoke County FROM: ROUTE 7 ROUTE 678		MILE EAS	ST			PE RW <u>CN</u> TO	-	CHEDULE Inderway FY2009 FY2013
SCOPE OF WORK: RELOCATION PROJECT LENGTH: 0.3100 MI STRUCTURE NO.: SUFFICIENCY RATING: PRINCIPAL FUND SOURCE: STP									
		REQ	JIRED ALI	OCATIONS	S (000's)			ſ	REQ'D AFTER
Fund Sources		Prev. Alloc	FY2008	FY2009	FY2010	FY2011	FY2012	FY2013	2012
Revenue Sharing	Funds : Stat	61	0	0	0	0	0	0	-1,766
Revenue Sharing	Funds : Loca	61	0	0	0	0	0	0	-1,766
Secondary Formul	la : Federal	39	39	54	0	0	18	20	-1,766
Secondary Formul	la : State Ma	38	38	13	0	0	5	5	-1,766
Secondary Formul	la : Federal	1,758	111	225	210	210	300	301	-1,766
Federal Formula	STP : Federa	398	398	468	313	978	751	658	-1,766
Total		2,355	586	761	523	1,188	1,074	984	-1,766
			OBLIGA	TIONS (000	'e)				Balance to
Fund Sources			Match	Previous	FY2007	FY2008	FY2009	FY2010	Complete
Federal - AC	PE		0	0	0	0	0	0	
	RW		77	0	0	308	0	0	
	CN		0	0	0	0	0	0	
Federal - STP	PE		69	280	0	-5	0	0	
	RW		489	0	0	1,954	0	0	
	CN		0	0	0	0	0	0	
Other	PE		0	288	0	0	0	0	
	RW		0	0	0	0	0	0	
	CN		0	0	0	0	0	0	
Federal Total	PE		69	280	0	-5	0	0	0
	RW		489	0	0	1,954	0	0	384
	CN		0	0	0	. 0	0	0	2,244
PROGRAM NOTE:	TIP amd FFY \$307,521 AC-								

UPC NO.: 15190 C	ROJECT OTTON HILL ROAD 90,180 2002-03 Supple	mental Re	NFO	Secondary			<i>MPO Area</i> Roanoke		
STREET NAME: COT	TON HILL RD						EST.	SCHEDULE	
JURISDICTION: Roan	oke County					PE	303	Underway	
DESCRIPTION:						RW	316	Underway	
						CN	1,522	FY2007	
						TO	2,141		
	ECONSTRUCTION 6100 MI CE: STP								
	REQU	JIRED ALI	OCATION	NS (000's)				REQ'D AFTER	
Fund Sources	Prev. Alloc	FY2007	FY2008	FY2009	FY2010	FY2011	FY2012	2011	
Revenue Sharing Funds	190	0	0	0	0	0	0	463	
Formula - Secondary	1,022	61	28	97	120	160	0	463	
Total	1,212	61	28	97	120	160	0	463	
		OBLIGA	TIONS (00	0's)					
Fund Sources			Match	Previous	FY2006	FY2007	FY2008		
Federal - STP	PE		36	132	12	0	0		
	RW		63	0	0	253	0		
	CN		0	0	0	0	0		
Other	PE		0	122	0	0	0		
	RW		0	0	0	0	0		
	CN		0	0	0	0	0		
Federal Total	PE		36	132	12	0	0		
	RW		63	0	0	253	0		
	CN		0	0	0	0	0		

ROUTE: 0720 PROJEC UPC NO.: 15189 COLONIA	T AL AVENUE	NFO	F	PROGRAM Secon			PO Area oanoke
STREET NAME: COLONIAL A JURISDICTION: Roanoke Co DESCRIPTION:	-				PE RW <u>CN</u> TO	EST. 517 547 2,762 3,826	SCHEDULE Underway Underway FY2006
SCOPE OF WORK: RECONS PROJECT LENGTH: 0.5800 M PRINCIPAL FUND SOURCE:	STRUCTION I STP				10	3,820	
Roanoke	Roansequ	IRED ALLOCATION	IS (000's)	0			REQ'D AFTER
Fund Sources	Prev. Alloc	FY2007 FY2008	FY2009	FY2010	FY2011	FY2012	2011
Formula - secondary Alleghany	ADJUS	TMENT OBLIGATIONS (00	900 (0's)	567	0	0	-493
Fund Sources Regional	Please s	ee fol Matchir	Previous	FY2006	FY2007	FY2008	
Federal - STPCommission			246	0 110437	0	0 0	
	CN	250	0	0	0	1,000	
Other	PE RW	0	302 0	0	0	0	
	CN	0	0	0	0	0	
Federal Total	PE	62	246	0	0	0	
	RW	109	0	437	0	0	
	CN	250	0	0	0	1,000	

	AM/SYSTEM condary		PO Area oanoke
STREET NAME: JOHN RICHARDSON		EST.	SCHEDULE
JURISDICTION: Roanoke County	PE	330	Underway
DESCRIPTION:	RW	143	FY2007
	CN	809	FY2008
	TO	1,282	
SCOPE OF ROSINO REIDGE REPLACEMENT Valley Area MPO	NIEFIOIENO	V D A TINIO	40
PROJECT LENGTH: 0.1000 MI STRUCTURE NO. 15098	SUFFICIENC	Y KATING:	18
PRINCIPAL FUNDINGUECE: FBROS2006-08 TIP			
Alleghany AD.II.ISTMENTANS (000's)			DEGIN AFTER
		= 1/00/40	REQ'D AFTER
Fund Source Positional Prev. Alloc FY2007 FY2008 FY2009 FY201 Formula - Secondary Please23800 To low ng pagges 5		FY2012	2:011
Formulasecondary Please_see Tollowing pages i	295	0	670
Commission updated financial information			
Fund Sources Match Previous FY200	6 FY2007	FY2008	
Federal - BR PE 89 354	0 0	0	
RW 0 0	0 0	0	
CN 0 0	0 0	0	

ROUTE: 0743 UPC NO.: 58280	PROJECT JOHN RICHARD	SON ROA	D	NFO	F	ROGRAM, Secon		<i>MPO</i> Roai	
STREET NAME: JO	HN RICHARDSO	N						EST. S	CHEDULE
JURISDICTION: Ro	anoke County						PE	420 C	omplete
DESCRIPTION: FR	OM: 0.04 MILE F	ROM ROU	TE 625; T	Ō:			RW	205 C	omplete
0.3	0 MILE FROM R	OUTE 115					CN	961 U	nderway
SCOPE OF WORK: PROJECT LENGTH: PRINCIPAL FUND SOU	BRIDGE REPLA 0.1000 MI IRCE: BROS	STRU	CTURE N	O .: 1509	8	SUF	TO FICIENCY F	1,586 RATING:	0
		REQU	IRED ALI	OCATIONS	S (000's)				REQ'D AFTE
Fund Sources		rev. Alloc	FY2008	FY2009	FY2010	FY2011	FY2012	FY2013	2012
Secondary Formula	: Federal	40	40	0	103	110	80	80	19
Secondary Formula	: State Ma	10	10	0	26	27	20	20	19
Secondary Formula	: Federal,	238	0	100	105	0	0	0	19
Bridge Replacement		0	0	0	63	80	80	80	19
Bond Match : State		0	0	0	16	20	20	20	19
Federal Formula ST	P : State	0	0	0	0	0	0	0	19
Total		288	50	100	313	237	200	200	19
			OBLIGA	TIONS (000	's)				Balance to
Fund Sources			Match	Previous	FY2007	FY2008	FY2009	FY2010	Complete
Federal - AC	PE		0	0	0	0	0	0	
	RW		0	0	0	53	0	0	
	CN		0	0	0	0	0	0	
Federal - BR	PE		84	354	0	-18	0	0	
	RW		5	0	0	18	0	0	
	CN		0	0	0	0	0	0	
Federal - STP	PE		0	0	0	0	0	0	
	RW		6	0	0	25	0	0	
	CN		0	0	0	0	0	0	
			0	0	0	0	0	0	
Federal - EB	PE			0	0	78	0	0	
Federal - EB	RW		20						
Federal - EB			0	0	0	0	0	0	
Federal - EB Federal Total	RW				0	-18	0	0	_
	RW CN		0	0					5

TIP amd to release \$18,080 BR Funds PE Phase FFY08; to obligate \$54,282 STP Funds, \$78,423 EB and \$18,080 BROS Funds \$53,320 AC-Other Funds RW Phase FFY08...EBR PROGRAM NOTE:

04/18/08

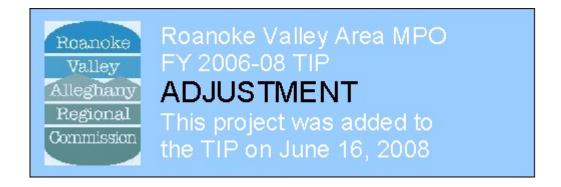
ROUTE: 0720 PROJE UPC NO.: 15189 RTE 720	<i>CT</i> 0 - RECONSTRUC	ΓΙΟΝ	NFO	F	PROGRAM Secon	/SYSTEM dary		PO Area panoke
STREET NAME: COLONIAL Roanoke Control Rounds of ROUTE 41	ounty 5 MILE WEST ROU	JTE 687; 1	ГО:			PE RW <u>CN</u> TO	EST. 731 1,904 4,687 7,322	SCHEDULE Complete Underway FY2009
SCOPE OF WORK: RECON PROJECT LENGTH: 0.5800 PRINCIPAL FUND SOURCE:	ISTRUCTION MI STRU STP	JCTURE N	0.:		SU	FFICIENCY	RATING:	
	REQI	JIRED ALI	LOCATIONS	S (000's)				
Fund Sources	Prev. Alloc	FY2008	FY2009	FY2010	FY2011	FY2012	FY2013	_
Secondary Formula : Stat Match		16	0	0	0	0	0	
Secondary Formula : Federal	982	65	0	0	0	0	0	
Federal Formula STP : Federal	1,110	967	966	750	0	0	0	
Total	2,370	1,048	966	750	0	0	0	
		OBLIGA	TIONS (000)'s)				
Fund Sources		Match	Previous	FY2007	FY2008	FY2009	FY2010	
Federal - AC	PE	0	0	0	0	0	0	
	RW	0	0	0	0	0	0	
	CN	260	0	0	0	1,042	0	
Federal - STP	PE	92	199	0	171	0	0	
	RW	381	437	0	1,086	0	0	
	CN	677	0	0	0	2,708	0	
Federal - AC CONVERSION	PE	0	0	0	0	0	0	
	RW CN	150	0	0	0	0	600	
Other	CN PE	150	269	0	0	0	0	
Other	PE RW	0	269	0	0	0	0	
	CN	0	0	0	0	0	0	
Federal Total	PE	92	199	0	171	0	0	
	RW	381	437	0	1,086	0	0	
	CN	827	0	0	0	2,708	600	
	d to add \$171,200 3 nds, \$1,041,933 A0 8							

STREET NAME: MCVITTY ROA JURISDICTION: Roanoke County DESCRIPTION:	_					EST.	SCHEDULE
	y						SCHEDULE
DESCRIPTION:					PE	1,078	Underway
					RW	749	Underway
					CN	2,506	FY2007
SOOR OF WORK DESCRIPTO	LICTION				TO	4,333	
PRINCIPAL FUND SOURCE: BF	STRUCTURE ROS/S	NO.: 15142	2	SUF	FICIENCY	RATING:	49
	REQUIRED AL	LOCATIONS	(000's)				REQ'D AFTER
Fund Sources Roanoke	Prev. Alloc = FY2007	⊕\FY2008∋ 8	FY2009	FY2010	FY2011	FY2012	2011
Formula - Secondary ley	Y 2006-08 6	70	286	582	656	0	-201
Alleghany	DJUSTM	H 3 (000'	s)	EVOCCO	EV0007	EVOCA	
Fund Sources Regional	lleace cee fo	-	Previous	FY2006	FY2007	FY2008	
	lease see to		0.5990	SIOD	0	0	
Commission	Įpdated finan	icial info	ormåt	ion. $^{\circ}_{0}$	0	0	
Other		0	358	0	0	0	
RV	ī	0	0	0	0	0	
CI	ī	0	0	0	0	0	
Federal Total PE		150	599	0	0	0	
RV	ī	0	0	0	0	0	
CN	ī	0	0	0	0	0	

ROUTE: 1662 UPC NO.: 15187	PROJECT RTE 1662 - RE BRIDGE OVEI			NFO		PROGRAM Secon			PO Area panoke
•	MCVITTY ROAD							EST.	SCHEDULE
JURISDICTION:	Roanoke County						PE	1,186	Underway
	FROM: INT. OF F	OUTE 1663	; TO: INT.	OF			RW	1,121	FY2009
	ROUTE 419						CN	3,368	FY2013
	DECONOTRU	071011					TO	5,675	
SCOPE OF WORK: PROJECT LENGTH: PRINCIPAL FUND S			ICTURE N	I O .: 1514	2	SU	FFICIENC	Y RATING:	51
		REQU	JIRED ALI	LOCATIONS	S (000's)				REQ'D AFTER
Fund Sources		Prev. Alloc	FY2008	FY2009	FY2010	FY2011	FY2012	FY2013	2012
Secondary Formul	.a :	2,940	70	286	582	656	0	0	1,141
Federal/State									
			001104	TIONO (000	N - N				Dalaman
Fund Sources			Match	TIONS (000 Previous	FY2007	FY2008	FY2009	FY2010	Balance to Complete
Federal - BR	PE		166	599	0		0	0	Complete
rederar - bk	PE RW		224	0	0		0	0	
	CN		0	0	0		0	0	
Other	PE		0	358	0	•	0	0	
o cinc i	RW		0	0	0	-	0	0	
	CN		0	0	0	-	0	0	
Federal Total	PE		166	599	0	63	0	0	0
i odciai i otai	RW		224	0	0		0	0	0
	CN		0	0	0	0	0	0	3,367
PROGRAM NOTE:	TIP Amd to ob		'4 of BRO	S Funds PE	Phase, \$	896,844 BF	ROS Funds	s RW Phas	·

June 16, 2008

ROUTE: 0738 UPC NO.: 90086	PROJECT RTE. 738 - BRIDGE REPLA & 6142)	ACEMENT	NFO (STRS. 614		PROGRAM Secon) <i>Area</i> noke
STREET NAME:							EST. §	CHEDULE
JURISDICTION: Bo	otetourt County				;	PE	442	FY2008
DESCRIPTION:					1	RW	475	FY2011
						CN	2,281	FY2012
						TO	3,199	
SCOPE OF WORK:	BRIDGE REPLACEMENT							
PROJECT LENGTH:	_ STRU	CTURE N	0.:		SUF	FICIENCY	RATING:	
PRINCIPAL FUND SO	URCE:							
	REQL	JIRED ALL	OCATIONS	6 (000's)				REQ'D AFTER
Fund Sources	Prev. Alloc	FY2008	FY2009	FY2010	FY2011	FY2012	FY2013	2012
:	0	0	0	0	0	0	0	3,199
		OBLIGA [*]	TIONS (000	's)				Balance to
Fund Sources		Match	Previous	FY2007	FY2008	FY2009	FY2010	Complete
Federal - BR	PE	88	0	C	354	0	0	
	RW	0	0	C	0	0	0	475
	CN	0	0	C	0	0	0	2,281
PROGRAM NOTE:	STIP Amd FFY08 #11 to ob	oligate \$35	3,924 BR F	unds PE	Phase FFY	08.		



ROUTE: HPEN UPC NO.: 50538 REPORT NOTE:	PROJECT HISTORIC RESTORA Additional Matching Fund		NFO		PROGRAN Miscella			PO Area panoke
STREET NAME: JURISDICTION: DESCRIPTION:	Roanoke ROANOKE PASSENGE	R STATION				PE RW <u>CN</u> TO	EST. 315 0 310 625	SCHEDULE Complete N/A Complete
SCOPE OF WORK: PROJECT LENGTH PRINCIPAL FUND S	: Bource: HPD	Y RELATED REQUIRED A	LLOCATIO	NS (000's)				REQ'D AFTER
Fund Sources	Prev. A	Alloc FY200	7 FY2008	FY2009	FY2010	FY2011	FY2012	2011
TEA-21 High Prion	rity Funds		0 0	0	0	0	0	125
		OBLIG	ATIONS (0	•				
Fund Sources			Match	Previous	FY2006	FY2007	FY2008	
Federal - HPD	PE		63	252	0	0	0	
	RW		0	0	0	0	0	
	CN		62	248	0	0	0	

District-wide UPC NO.: 52417	PROJECT MOTORIST A DISTRICTWID		UNIT -		I	PROGRAM Miscella			PO Area oanoke
JURISDICTION: DESCRIPTION: PRINCIPAL FUND	Salem District-wid DISTRICTWIDE	de							
				OCATION					REQ'D AFTER
Fund Sources		Prev. Alloc	FY2007	FY2008	FY2009	FY2010	FY2011	FY2012	2011
Formula - All Sy	stems	147	0	0	0	0	0	0	

ROUTE: SBVA UPC NO.: 72658 REPORT NOTE:	PROJECT MASON CREEK GREENWA BICYCLE/PEDESTRIAN TR ncludes FY04 Federal Omnibu	RAIL	ı	PROGRAM Miscella			PO Area panoke
STREET NAME:						EST.	SCHEDULE
JURISDICTION:	Roanoke County				PE	0	Underway
DESCRIPTION:					RW	0	N/A
					CN	0	N/A
					TO	0	
SCOPE OF WORK: PROJECT LENGTH: PRINCIPAL FUND SO	NEW CONSTRUCTION DURCE: SB						
	REQU	IRED ALLOCATIO	NS (000's)				REQ'D AFTER
Fund Sources	Prev. Alloc	FY2007 FY2008	FY2009	FY2010	FY2011	FY2012	2011
Federal Demonstrat Funds	ion 1,243	0 0	0	0	0	0	
Fund Sources		OBLIGATIONS (00	00's) Previous	FY2006	FY2007	FY2008	
Federal - DEMO	PE	249	994	0	0	0	
1 cacrar Dimo	RW	0	0	0	0	0	
	CN	0	0	0	0	0	

Budget Item UPC NO.: T2077 REPORT NOTE:	PROJECT ROANOKE MPO - PREVE & SYSTEM PRESERVATIONS) - NH, IM, a Preventive maintenance and s extending the service life of extending theys; included are	ON (SYSTE nd STP system pre kisting pave	EM servation p ements, BR	E rojs. that a	Miscella re cost-effe tial hwy ap	ective strat	Ro egies for	PO Area oanoke	
JURISDICTION: DESCRIPTION:	Salem District-wide See STIP (T2129) for Obligati	Salem District-wide See STIP (T2129) for Obligations							
PRINCIPAL FUND		JIRED ALI	LOCATION	S (000's)				REQ'D AFTER	
Fund Sources	Prev. Alloc	FY2007	FY2008	FY2009	FY2010	FY2011	FY2012	2011	
PROGRAM NOTE:	0	0	0	0	0	0	0		

Budget Item PROJECT PROGRAM/SYSTEM MPO Area
UPC NO.: T2076 ROANOKE MPO - TRAFFIC AND SAFETY Miscellaneous Roanoke

OPERATIONS (SYSTEM OPERATIONS) - NH,

IM, STP Funded

REPORT NOTE: Traffic and Safety Operations

JURISDICTION: Salem District-wide

DESCRIPTION: See STIP (T2129) for Obligations

PRINCIPAL FUND SOURCE:

 REQUIRED ALLOCATIONS (000's)
 REQ'D AFTER

 Fund Sources
 Prev. Alloc
 FY2007
 FY2008
 FY2009
 FY2010
 FY2011
 FY2012
 2011

 0
 0
 0
 0
 0
 0
 0
 0

PROGRAM NOTE:

Budget Item PROJECT PROGRAM/SYSTEM MPO Area
UPC NO.: T2075 ROANOKE MPO - BRIDGE (SYSTEM Miscellaneous Roanoke

OPERATIONS) - BR FUNDED

REPORT NOTE: Bridge system preservation/preventive maintenance, bridge safety inspections on NBI bridges,

minor and major bridge rehabilitation, and bridge replacements.

JURISDICTION: Salem District-wide

DESCRIPTION: See STIP (T2129) for Obligations

PRINCIPAL FUND SOURCE:

 REQUIRED ALLOCATIONS (000's)
 REQ'D AFTER

 Fund Sources
 Prev. Alloc
 FY2007
 FY2008
 FY2009
 FY2010
 FY2011
 FY2012
 2011

 0
 0
 0
 0
 0
 0
 0
 0

PROGRAM NOTE:

District-wide PROJECT PROGRAM/SYSTEM MPO Area
UPC NO.: T2336 ROUTE 81 - PPTA PROJECT DEVELOPMENT Miscellaneous Roanoke

AND MANAGEMENT (ROANOKE MPO)

REPORT NOTE: SYIP/STIP UPC 70673

JURISDICTION: Salem District-wide DESCRIPTION: DISTRICTWIDE

PRINCIPAL FUND SOURCE:

 REQUIRED ALLOCATIONS (000's)
 REQ'D AFTER

 Fund Sources
 Prev. Alloc
 FY2007
 FY2008
 FY2009
 FY2011
 FY2012
 2011

0 0 0 0 0 0 0

PROGRAM NOTE: show districtwide allocations in TIP

District-wide PROJECT PROGRAM/SYSTEM MPO Area **ROUTE 81 - DEVELOPMENT OF NEPA** Miscellaneous Roanoke UPC NO.: T2331

DOCUMENT (ROANOKE MPO)

REPORT NOTE: SYIP/STIP UPC 68718

JURISDICTION: Salem District-wide **DESCRIPTION: DISTRICTWIDE**

PRINCIPAL FUND SOURCE:

REQUIRED ALLOCATIONS (000's) REQ'D AFTER FY2008 FY2009 FY2010 FY2011 **Fund Sources** Prev. Alloc FY2007 FY2012 2011

0

0

0

PROGRAM NOTE: show districtwide allocations in TIP

District-wide PROJECT PROGRAM/SYSTEM MPO Area

ITS MODEL SAFETY CORRIDOR (ROANOKE Roanoke Miscellaneous UPC NO.: T2326

0

0

0

MPO)

REPORT NOTE: SYIP/STIP UPC 67588

JURISDICTION: Salem District-wide **DESCRIPTION: DISTRICTWIDE**

PRINCIPAL FUND SOURCE:

REQ'D AFTER REQUIRED ALLOCATIONS (000's) FY2012 **Fund Sources** Prev. Alloc FY2007 FY2008 FY2009 FY2010 FY2011 2011

0

0

0

0

0

0

PROGRAM NOTE: show districtwide allocations in TIP

FY2006-2008 STIP Miscellaneous DISTRICT-WIDE DISTRICT

ROUTE: RS00 PROJECT UPC NO.: 77585 STATEWIDE MILLIN STRIPS	G OF SHOULD	NFO ER RUMBL	_	PROGRAM Miscella		МІ	PO Area
STREET NAME:						EST.	SCHEDULE
JURISDICTION: Statewide					PE	100	FY2006
DESCRIPTION:					RW	0	N/A
					CN	1,900	N/A
					TO	2,000	
SCOPE OF WORK: SAFETY/TRAFFIC C PROJECT LENGTH:	PERS/TSM						
PRINCIPAL FUND SOURCE: STP							
	REQUIRED AL	LOCATION	S (000's)				REQ'D AFTER
Fund Sources Prev.	Alloc FY2007	FY2008	FY2009	FY2010	FY2011	FY2012	2011
Safety Funds 2,	000 0	0	0	0	0	0	0

FY2006-2008 STIP Miscellaneous DISTRICT-WIDE DISTRICT

ROUTE: DS00 PROJECT NFO UPC NO.: 77584 STATEWIDE UPGRADE OF FONT AND DIRECTIONAL SIGN SHEETING	PROGRAM/SYSTEM Miscellaneous	MF	PO Area
STREET NAME:		EST.	SCHEDULE
JURISDICTION: Statewide	PE	58	FY2006
DESCRIPTION:	RW	0	N/A
	CN	1,093	N/A
	TO	1,150	
SCOPE OF WORK: SAFETY/TRAFFIC OPERS/TSM PROJECT LENGTH:			
PRINCIPAL FUND SOURCE: STP			
REQUIRED ALLOCATIONS (000)'s)		REQ'D AFTER
Fund Sources Prev. Alloc FY2007 FY2008 FY20	009 FY2010 FY2011	FY2012	2011
Safety Funds 1,150 0 0	0 0 0	0	0

FY2006-2008 STIP Miscellaneous DISTRICT-WIDE DISTRICT

ROUTE: RS00 PROJECT NFO UPC NO.: 77583 STATEWIDE MILLING OF CENTERLINE RUMBLE STRIPS	PROGRAM/SYSTEM Miscellaneous	МІ	PO Area
STREET NAME:		EST.	SCHEDULE
JURISDICTION: Statewide	PE	100	FY2006
DESCRIPTION:	RW	0	N/A
	CN	1,900	N/A
	TO	2,000	
SCOPE OF WORK: SAFETY/TRAFFIC OPERS/TSM PROJECT LENGTH:			
PRINCIPAL FUND SOURCE: STP			
REQUIRED ALLOCATIONS (000's)			REQ'D AFTER
Fund Sources Prev. Alloc FY2007 FY2008 FY2009	FY2010 FY2011	FY2012	2011
Safety Funds 2,000 0 0 0	0 0	0	0

ROUTE: TR00 UPC NO.: 77060	PROJECT TRAFFIC RECORDS ELECTORY SYSTEM (TREDS)	TRONIC I	NFO DATA	ı	PROGRAM Miscella		МІ	PO Area
STREET NAME:							EST.	SCHEDULE
JURISDICTION:						PE	5,000	Underway
DESCRIPTION:						RW	0	N/A
						CN	0	N/A
						TO	5,000	
SCOPE OF WORK: PROJECT LENGTH: PRINCIPAL FUND SOI	SAFETY/TRAFFIC OPERS	s/TSM						
	REQU	JIRED ALL	OCATION	S (000's)				REQ'D AFTER
Fund Sources	Prev. Alloc	FY2007	FY2008	FY2009	FY2010	FY2011	FY2012	2011
Open Container Fund	s 3,000	0	0	0	0	0	0	0
Safety Funds	2,000	0	0	0	0	0	0	0
Total	5,000	0	0	0	0	0	0	0

ROUTE: PM00 UPC NO.: 77586	PROJECT STATEWIDE UPGRADE O MARKINGS TO B6 TAPE	F PAVEMI	NFO ENT		PROGRAM Miscella		MI	PO Area
STREET NAME: JURISDICTION: SI DESCRIPTION:	ratewide					PE RW <u>CN</u> TO	EST. 58 0 1,093 1,150	SCHEDULE FY2006 N/A N/A
SCOPE OF WORK: PROJECT LENGTH: PRINCIPAL FUND SO			_OCATIOI	NS (000's)				REQ'D AFTER
Fund Sources	Prev. Alloc	FY2007	FY2008	FY2009	FY2010	FY2011	FY2012	2011
Safety Funds	1,150	0	0	0	0	0	0	0
		OBLIGA	TIONS (00)0's)				
Fund Sources			Match	Previous	FY2006	FY2007	FY2008	
Federal - STP/HES	PE		6	0	52	0	0	
	RW		0	0	0	0	0	
	CN		0	0	0	0	0	

ROUTE: \$B05 UPC NO.: 80552	PROJECT VIRGINIA SCENIC BYWAY	(NFO	F	PROGRAM Miscella		MF	O Area
STREET NAME: JURISDICTION:	Statewide				ESTI PE	MATED CO	ST (000's) 95	SCHEDULE Underway
	MARKETING & PROMOTION	ALS FOR	BYWAYS		RW		0	•
					CN		0	
SCOPE OF WORK: PROJECT LENGTH: PRINCIPAL FUND SOURCE: STP								
	REQU	JIRED ALI	OCATION	S (000's)				REQ'D AFTER
	Prev. Alloc	FY2007	FY2008	FY2009	FY2010	FY2011	FY2012	Fund Sources
Scenic Byway Gran	ts 95	0	0	0	0	0	0	0
PROGRAM NOTE:								

ROUTE: GR00 UPC NO.: 81416 REPORT NOTE: Ob	PROJECT DISTRICTWIDE GUARDR Digations identified to fund p				ROGRAM Miscella ourg and R	neous	Multi	PO Area ple MPOs
STREET NAME:							EST.	SCHEDULE
JURISDICTION: Sa	alem District-wide					PE	0	FY2007
DESCRIPTION: FY	07 HSIP PROJECT					RW	0	N/A
						CN	397	N/A
						TO	397	
SCOPE OF WORK: PROJECT LENGTH: PRINCIPAL FUND SOL	SAFETY/TRAFFIC OPER: JRCE: HES	S/TSM						
	REQ	UIRED ALI	LOCATIONS	S (000's)				
Fund Sources	Prev. Alloc	FY2008	FY2009	FY2010	FY2011	FY2012	FY2013	
Highway Safety Improvements	397	0	0	0	0	0	0	
		OBLIGA ²	TIONS (000)'s)				
Fund Sources		Match	Previous	FY2006	FY2007	FY2008	FY2009	
Federal - STP/HES	S PE	0	0	0	0	0	0	
	RW	0	0	0	0	0	0	
	CN	40	0	0	357	0	0	

ROUTE: ITTS UPC NO.: 81423	PROJECT DISTRICTWIDE TRAFFIC S SALEM				PROGRAM Miscella	neous	Multi	PO Area ple MPOs
REPORT NOTE: Ob	oligations identified to fund p	rojects in E	Blacksburg/	Christians	burg and R	oanoke MF	PO Region	S
	lem District-wide '07 HSIP PROJECT					PE RW <u>CN</u> TO	EST. 0 0 397 397	SCHEDULE FY2007 N/A N/A
SCOPE OF WORK: SAFETY/TRAFFIC OPERS/TSM PROJECT LENGTH: PRINCIPAL FUND SOURCE: HES REQUIRED ALLOCATIONS (000's) Fund Sources Prev. Alloc FY2008 FY2009 FY2010 FY2011 FY2012 FY2013								
Highway Safety Improvements	397	0	0	0	0	0	0	
OBLIGATIONS (000's) Fund Sources Match Previous FY2006 FY2007 FY2008 FY2009								
Federal - STP/HES	S PE	0	0	0	0	0	0	
	RW	0	0	0	0	0	0	
	CN	40	0	0	357	0	0	
PROGRAM NOTE:	TIP Amendment FFY07 to needed. Project specific lo					E& CN Pha	ases as	

ROUTE: TM00 UPC NO.: 81422 REPORT NOTE: OI	PROJECT DISTRICTWIDE TRAFFIC In pulling at least 10 miles.				PROGRAM Miscella burg and R	neous	Multi	O Area ple MPOs
	alem District-wide /07 HSIP PROJECT					PE RW <u>CN</u> TO	EST. 0 0 397 397	SCHEDULE FY2007 N/A N/A
SCOPE OF WORK: PROJECT LENGTH: PRINCIPAL FUND SOI			_OCATIONS	S (000's)				
Fund Sources	Prev. Alloc	FY2008	FY2009	FY2010	FY2011	FY2012	FY2013	•
Highway Safety Improvements	725	0	0	0	0	0	0	
		OBLIGA [*]	TIONS (000)'s)				
Fund Sources		Match	Previous	FY2006	FY2007	FY2008	FY2009	
Federal - STP/HES		0	0	0	0	0	0	
	RW CN	40	0	0	357	0	0	
PROGRAM NOTE:	TIP Amendment FFY07 to needed. Project specific lo	•				E& CN Pha	ases as	

	PROJECT DISTRICTWIDE SHOULDE SALEM ligations identified to fund p				PROGRAM Miscella burg and R	neous	Multi	PO Area ple MPOs
STREET NAME:							EST.	SCHEDULE
JURISDICTION:						PE	0	FY2007
DESCRIPTION: FY	07 HSIP PROJECT					RW	0	N/A
						CN	397	N/A
						TO	397	
SCOPE OF WORK: PROJECT LENGTH: PRINCIPAL FUND SOU			_OCATIONS	S (000) S				
Fund Sources	Prev. Alloc	FY2008	FY2009	FY2010	FY2011	FY2012	FY2013	1
Highway Safety	397	0	0	0	0	0	0	
Improvements								
		OBLIGA [*]	TIONS (000	's)				
Fund Sources		Match	Previous	FY2006	FY2007	FY2008	FY2009	
Federal - STP/HES	PE	0	0	0	0	0	0	
	RW	0	0	0	0	0	0	
	CN	40	0	0	357	0	0	
	TIP Amendment FFY07 to needed. Project specific lo					E& CN Pha	ases as	

ROUTE: RUMO UPC NO.: 81420 REPORT NOTE: Ob	PROJECT DISTRICTWIDE RUMBLE Soligations identified to fund p				PROGRAM Miscella burg and R	neous	Multi	PO Area ple MPOs
	alem District-wide '07 HSIP PROJECT					PE RW <u>CN</u> TO	EST. 0 0 397 397	SCHEDULE FY2007 N/A N/A
SCOPE OF WORK: PROJECT LENGTH: PRINCIPAL FUND SOL	REQU	JIRED ALL	OCATIONS					
Fund Sources Highway Safety Improvements	Prev. Alloc 397	FY2008 0	FY2009 0	FY2010 0	FY2011 0	FY2012 0	FY2013 0	
Fund Sources		OBLIGA [®]	TIONS (000 Previous)'s) FY2006	FY2007	FY2008	FY2009	
Federal - STP/HES	PE RW CN	0 0 40	0 0 0	0 0 0	0 0 357	0 0 0	0 0 0	
PROGRAM NOTE:	TIP Amendment FFY07 to needed. Project specific lo	•				PE& CN Pha	ases as	

ROUTE: RSA0 UPC NO.: 81419 REPORT NOTE: O	PROJECT DISTRICTWIDE ROADWA' ASSESSMENT - SALEM bligations identified to fund p				PROGRAM Miscella burg and R	neous	Multi	PO Area ple MPOs	
STREET NAME:							EST.	SCHEDULE	
JURISDICTION: Sa	alem District-wide					PE	98	FY2007	
DESCRIPTION : F	Y07 HSIP PROJECT					RW	0	N/A	
						CN	0	N/A	
						TO	98		
PROJECT LENGTH: PRINCIPAL FUND SOURCE: HES REQUIRED ALLOCATIONS (000's)									
Fund Sources	Prev. Alloc	FY2008	FY2009	FY2010	FY2011	FY2012	FY2013		
Highway Safety Improvements	98	0	0	0	0	0	0		
		OBLIGA [*]	TIONS (000)'s)					
Fund Sources		Match	Previous	FY2006	FY2007	FY2008	FY2009		
Federal - STP/HE	S PE	10	0	0	88	0	0		
	RW	0	0	0	0	0	0		
	CN	0	0	0	0	0	0		
PROGRAM NOTE:	TIP Amendment FFY07 to e Project specific locations to					E& CN Phas	ses as nee	ded.	

ROUTE: RL00 UPC NO.: 81418 REPORT NOTE: O	PROJECT DISTRICTWIDE ROADWA bligations identified to fund p			1	Miscella		Multi	PO Area ple MPOs
	alem District-wide Y07 HSIP PROJECT					PE RW <u>CN</u> TO	EST. 0 0 397 397	SCHEDULE FY2007 N/A N/A
SCOPE OF WORK: PROJECT LENGTH: PRINCIPAL FUND SO			LOCATIONS FY2009	S (000's) FY2010	FY2011	FY2012	FY2013	
Highway Safety Improvements	397	0	0	0	0	0	0	
Fund Sources			TIONS (000	•	EV2007	EV2000	EV2000	
Federal - STP/HE	S PE RW CN	Match 0 0 40	Previous 0 0 0	FY2006 0 0	FY2007 0 0 357	FY2008 0 0 0	FY2009 0 0	
PROGRAM NOTE: TIP Amendment FFY07 to obligate \$357,494 of STP/HES Funds on PE& CN Phases as needed. Project specific locations to be determinedEBR 12/08/06								

ROUTE: RS00 PROJECT NFO PROGRAM/SYSTEM MPOUPLE NO.: 81417 DISTRICTWIDE ROADSIDE SAFETY - SALEM Miscellaneous Multiple REPORT NOTE: Obligations identified to fund projects in Blacksburg/Christiansburg and Roanoke Regions.										
	lem District-wide 07 HSIP PROJECT					PE RW <u>CN</u> TO	EST. 0 0 397 397	SCHEDULE FY2007 N/A N/A		
SCOPE OF WORK: PROJECT LENGTH: PRINCIPAL FUND SOL			OCATIONS	S (000's)						
Fund Sources	Prev. Alloc	FY2008	FY2009	FY2010	FY2011	FY2012	FY2013			
Highway Safety Improvements	397	0	0	0	0	0	0			
		OBLIGA	TIONS (000	's)						
Fund Sources		Match	Previous	FY2006	FY2007	FY2008	FY2009			
Federal - STP/HES	PE	0	0	0	0	0	0			
	RW	0	0	0	0	0	0			
	CN	40	0	0	357	0	0			
PROGRAM NOTE:	TIP Amendment FFY07 to needed. Project specific lo	•				PE& CN Pha	ases as			

ROUTE: TS00 UPC NO.: 81424 REPORT NOTE: O	PROJECT DISTRICTWIDE - TRAFFICE bligations identified to fund p				PROGRAM Miscella burg and R	neous	Multi	O Area ple MPOs	
	alem District-wide Y07 HSIP PROJECT`					PE RW <u>CN</u> TO	EST. 0 0 397 397	SCHEDULE FY2007 N/A N/A	
SCOPE OF WORK: SAFETY/TRAFFIC OPERS/TSM PROJECT LENGTH: PRINCIPAL FUND SOURCE: HES REQUIRED ALLOCATIONS (000's)									
Fund Sources	Prev. Alloc	FY2008	FY2009	FY2010	FY2011	FY2012	FY2013	•	
Highway Safety Improvements	397	0	0	0	0	0	0		
		OBLIGA [*]	TIONS (000	's)					
Fund Sources		Match	Previous	FY2006	FY2007	FY2008	FY2009		
Federal - STP/HE	S PE	0	0	0	0	0	0		
	RW	0	0	0	0	0	0		
	CN	40	0	0	357	0	0		
PROGRAM NOTE:	TIP Amendment FFY07 to needed. Project specific lo	•				E& CN Pha	ases as		

ROUTE: UPC NO.: 77583	PROJECT STATEWIDE MILLING OF RUMBLE STRIPS	CENTERL	NFO INE	ļ	PROGRAM, Miscella			PO Area onMPO	
STREET NAME:							EST.	SCHEDULE	
JURISDICTION: St	atewide					PE	100	Underway	
DESCRIPTION: St	atewide					RW	0	N/A	
						CN	1,900	FY2007	
						TO	2,000		
SCOPE OF WORK: SAFETY/TRAFFIC OPERS/TSM PROJECT LENGTH: 0.0000 MI STRUCTURE NO.: SUFFICIENCY RATING: PRINCIPAL FUND SOURCE: STP									
	REQL	JIRED ALL	OCATIONS	3 (000's)					
Fund Sources	Prev. Alloc	FY2008	FY2009	FY2010	FY2011	FY2012	FY2013		
Safety Funds	2,000	0	0	0	0	0	0		
			TIONS (000	-					
Fund Sources		Match	Previous	FY2007	FY2008	FY2009	FY2010		
Federal - STP/HES		10	90	0	0	0	0		
	RW	0	0	0	0	0	0		
	CN	190	0	1,710	0	0	0		
PROGRAM NOTE:	TIP Amd to obligate \$1,710	OOO (CTD	/LICC) fund	0 00 CNI 0	haaa aa na	adad Drai	aat anaaifi	_	

ROUTE: UPC NO.: 77584	•	PROJECT NFO STATEWIDE UPGRADE OF FONT AND DIRECTIONAL SIGN SHEETING			PROGRAM Miscella			PO Area onMPO
STREET NAME:							EST.	SCHEDULE
JURISDICTION: St	atewide					PE	58	Underway
DESCRIPTION: S	tatewide					RW	0	N/A
						CN	1,093	FY2007
						TO	1,150	
SCOPE OF WORK: SAFETY/TRAFFIC OPERS/TSM PROJECT LENGTH: 0.0000 MI STRUCTURE NO.: SUFFICIENCY RATING: PRINCIPAL FUND SOURCE: STP								
	REQU	JIRED ALL	OCATIONS	S (000's)				
Fund Sources	Prev. Alloc	FY2008	FY2009	FY2010	FY2011	FY2012	FY2013	
Safety Funds	1,150	0	0	0	0	0	0	
		OBLIGA	TIONS (000)'s)				
Fund Sources		Match	Previous	FY2007	FY2008	FY2009	FY2010	
Federal - STP/HES	S PE	6	52	0	0	0	0	
	RW	0	0	0	0	0	0	
	CN	109	0	983	0	0	0	
PROGRAM NOTE:	TIP Amendment to obligate specific locations to be dete			-	n CN phase	as needed	. Project	

ROUTE: UPC NO.: 77585	PROJECT STATEWIDE MILLING OF STRIPS	STATEWIDE MILLING OF SHOULDER RUMBLE			PROGRAM Miscella			PO Area onMPO
STREET NAME:							EST.	SCHEDULE
JURISDICTION: St	atewide					PE	100	Underway
DESCRIPTION: S	tatewide					RW	0	N/A
						CN	1,900	FY2007
						TO	2,000	
SCOPE OF WORK: SAFETY/TRAFFIC OPERS/TSM PROJECT LENGTH: 0.0000 MI STRUCTURE NO.: SUFFICIENCY RATING: PRINCIPAL FUND SOURCE: STP								
	REQL	JIRED ALI	OCATION	S (000's)				
Fund Sources	Prev. Alloc	FY2008	FY2009	FY2010	FY2011	FY2012	FY2013	
Safety Funds	2,000	0	0	0	0	0	0	
		OBLIGA	TIONS (000)'s)				
Fund Sources		Match	Previous	FY2007	FY2008	FY2009	FY2010	
Federal - STP/HES	S PE	10	90	C	0	0	0	
	RW	0	0	C	0	0	0	
	CN	190	0	1,710	0	0	0	
PROGRAM NOTE:	TIP Amendment to obligate specific locations to be dete		•	•	on CN phas	se as neede	ed. Projec	t

ROUTE: UPC NO.: 77586	PROJECT STATEWIDE UPGRADE O MARKINGS TO B6 TAPE	STATEWIDE UPGRADE OF PAVEMENT			PROGRAM Miscella			PO Area onMPO
STREET NAME:							EST.	SCHEDULE
JURISDICTION: St	atewide					PE	58	Underway
DESCRIPTION: S	tatewide					RW	0	N/A
						CN	1,093	FY2007
						TO	1,150	
SCOPE OF WORK: SAFETY/TRAFFIC OPERS/TSM PROJECT LENGTH: 0.0000 MI STRUCTURE NO.: SUFFICIENCY RATING: PRINCIPAL FUND SOURCE: STP								
	REQU	JIRED ALL	OCATIONS					
Fund Sources	Prev. Alloc	FY2008	FY2009	FY2010	FY2011	FY2012	FY2013	
Safety Funds	1,150	0	0	0	0	0	0	
		OBLIGA	TIONS (000)'s)				
Fund Sources		Match	Previous	FY2007	FY2008	FY2009	FY2010	
Federal - STP/HES	S PE	6	52	0	0	0	0	
	RW	0	0	0	0	0	0	
	CN	109	0	983	0	0	0	
PROGRAM NOTE:	TIP Amendment to obligate specific locations to be dete			-	n CN phase	as needed	. Project	

ROUTE: 0000 UPC NO.: 86530		athway		ı	PROGRAM/SYSTEM Miscellaneous			PO Area panoke	
STREET NAME:							EST.	SCHEDULE	
JURISDICTION:	Salem					PE	15	FY2008	
DESCRIPTION:	Construct Shared Use Pathy	way Along	Riverside [Orive: Fro	m	RW	20	FY2009	
	Mill Lane to Municipal Park; Approximately 0.4 Miles							FY2009	
	• ,	• •	,			TO	181		
SCOPE OF WORK	(:								
PROJECT LENGTH: 0.4 miles STRUCTURE NO.: SUFFICIENCY RATING:									
PRINCIPAL FUND	PRINCIPAL FUND SOURCE:								
REQUIRED ALLOCATIONS (000's)									
Fund Sources	Prev. Alloc	FY2008	FY2009	FY2010	FY2011	FY2012	FY2013		
Highway Safety	. 0	18	0	0	0	0	0		
Improvements :	State Match								
Highway Safety	. 0	163	0	0	0	0	0		
Improvements :	Federal								
Total	0	181	0	0	0	0	0		
		OBLIGA	TIONS (000	's)					
Fund Sources		Match	Previous	FY2007	FY2008	FY2009	FY2010		
Federal - HSIF	PE	2	0	0	14	0	0		
	RW	2	0	0	0	18	0		
	CN	15	0	0	0	132	0		
PROGRAM NOTE	PROGRAM NOTE: TIP Amd To obligate \$13,500 HSIP Funds PE Phase FFY08; \$18,000 HSIP Funds RW Phase & \$131,771 HSIP Funds CN Phase FFY09EBR 10/24/07								

ROUTE: 0652 UPC NO.: 60656 REPORT NOTE:	PROJECT NFO PROG RTE 652 - UPGRADE FLASHING LIGHTS & ADD GATES Balance of \$14,070.00 to be provided by Secondary System.					PROGRAM/SYSTEM M Rail R			
REPORT NOTE:	Balance of \$14,070.00 to be p	rovided by	Secondary	System.					
STREET NAME:	MOUNTAIN PASS RD						EST.	SCHEDULE	
JURISDICTION:	Botetourt County					PE	0	N/A	
DESCRIPTION:	FROM: AT NORFOLK SOUTH	ROM: AT NORFOLK SOUTHERN RW 0							
	RAILROAD - DOT # 468-272h	AILROAD - DOT # 468-272H; TO: (0.05 CN 141							
	MILE SOUTHEAST ROUTE 1	1)				TO	141		
SCOPE OF WORK: PROJECT LENGTH PRINCIPAL FUND	:	S/TSM							
	REQ	JIRED ALL	OCATION	S (000's)				REQ'D AFTER	
Fund Sources	Prev. Alloc	FY2007	FY2008	FY2009	FY2010	FY2011	FY2012	2011	
Safety Funds	127	0	0	0	0	0	0		
PROGRAM NOTE:	Project "grouped" see STII	o for district	obligation	S.					

ROUTE: 0723 UPC NO.: 60657 REPORT NOTE:	CANTILEVE	PROJECT RTE 723 - ADD GATES & UPGRADE TO CANTILEVER FLASHING LIGHTS Balance of \$20,260.00 to be provided by Secondary System.					PROGRAM/SYSTEM M. Rail R		
STREET NAME:	BRICKYARD R	OAD						EST.	SCHEDULE
JURISDICTION:	Botetourt Coun	Botetourt County PE 0							
DESCRIPTION:	FROM: AT NO	ROM: AT NORFOLK SOUTHERN RW 0							
	RAILROAD - D	OT # 468-546G	; TO: (53				CN	203	Complete
	FEET SOUTH	OF ROUTE 738	3)				TO	203	
PROJECT LENGTH PRINCIPAL FUND	l:	RAFFIC OPERS	i/TSM						
		REQU	JIRED ALL	OCATION	S (000's)				REQ'D AFTER
Fund Sources		Prev. Alloc	FY2007	FY2008	FY2009	FY2010	FY2011	FY2012	2011
Safety Funds		182	0	0	0	0	0	0	
PROGRAM NOTE:	Project "gro	uped" see STIP	for distric	t obligation	S.				

Rail FY2006-2008 STIP SALEM DISTRICT

ROUTE: NFO 0929 **PROJECT** PROGRAM/SYSTEM MPO Area RTE 929 - UPGRADE FLASHING LIGHTS TO 12" Rail Roanoke UPC NO.: 65134 **LENSES REPORT NOTE:** Balance of \$490.00 to be provided by Norfolk Southern RR Company. EST. **SCHEDULE** STREET NAME: 0 JURISDICTION: Roanoke County PΕ N/A **DESCRIPTION:** FROM: AT NORFOLK SOUTHERN RW 0 N/A 5 Complete RAILROAD; TO: DOT # 469-389U (0.17 MILE CN **SOUTH ROUTE 11)** то **SCOPE OF WORK:** SAFETY/TRAFFIC OPERS/TSM **PROJECT LENGTH:** PRINCIPAL FUND SOURCE: STP

REQUIRED ALLOCATIONS (000's)								
Fund Sources	Prev. Alloc	FY2012	2011					
Safety Funds	5	0	0	0	0	0	0	
Formula - Secondary	0	0	0	0	0	0	0	
Total	5	0	0	0	0	0	0	_
PROGRAM NOTE:	Project "grouped" see STIP for district obligations.							

ROUTE: U000 **PROJECT** NFO PROGRAM/SYSTEM MPO Area MILL ROAD - PROVIDE INTERCONNECTION Roanoke Rail UPC NO.: 56616 **BETWEEN RAILROAD SIGNALS REPORT NOTE:** Balance to be provided by Norfolk Southern RR Company. EST. **SCHEDULE** STREET NAME: JURISDICTION: Salem PΕ 0 N/A **DESCRIPTION:** FROM: AND HIGHWAY TRAFFIC SIGNALS RW 0 N/A AT ROUTE 460 - .01 MILE NORTH; TO: CN 8 Complete TIDEWATER DRIVE(NS DOT #469466S) то SAFETY/TRAFFIC OPERS/TSM

SCOPE OF WORK:

PROJECT LENGTH:

PRINCIPAL FUND SOURCE: STP

REQUIRED ALLOCATIONS (000's)										
Fund Sources	Ind Sources Prev. Alloc FY2007 FY2008 FY2009 FY2010 FY2011 FY2012									
Safety Funds	7	0	0	0	0	0	0			
Local Project	1	0	0	0	0	0	0			
Contributions										
Total	8	0	0	0	0	0	0			
PROGRAM NOTE:	Project "grouped" see STIF									

ROUTE: U000 PROJECT NFO PROGRAM/SYSTEM MPO Area
UPC NO.: 71424 BULLITT AVENUE - UPGRADE FLASHING Rail Roanoke
LIGHTS & GATES
New Project

REPORT NOTE: Balance of \$12,000.00 to be provided by NS RR.

STREET NAME:EST. SCHEDULEJURISDICTION:RoanokePE0UnderwayDESCRIPTION:FROM: AT NORFOLK SOUTHERNRW0N/A

SCOPE OF WORK: SAFETY/TRAFFIC OPERS/TSM

PROJECT LENGTH:

PRINCIPAL FUND SOURCE: STP

REQUIRED ALLOCATIONS (000's)								REQ'D AFTER
Fund Sources	Prev. Alloc	FY2007	FY2008	FY2009	FY2010	FY2011	FY2012	2011
Safety Funds	157	0	0	0	0	0	0	
Local Project	17	0	0	0	0	0	0	
Contributions								
Total	174	0	0	0	0	0	0	

ROUTE: U000 PROJECT NFO PROGRAM/SYSTEM MPO Area
UPC NO.: 71425 TAZEWELL AVENUE - INSTALL CANTILEVER Rail Roanoke
FLASHING LIGHTS

New Project

REPORT NOTE: Balance of \$22,500.00 to be provided by NS RR.

STREET NAME:EST. SCHEDULEJURISDICTION:RoanokePE0UnderwayDESCRIPTION:FROM: AND GATES AT NORFOLKRW0N/A

 SOUTHERN RAILROAD DOT # 468-013W;
 CN
 225
 FY2006

 TO: (0.02 MILE WEST OF 3RD STREET)
 TO
 225

SCOPE OF WORK: SAFETY/TRAFFIC OPERS/TSM

PROJECT LENGTH:

PRINCIPAL FUND SOURCE: STP

REQUIRED ALLOCATIONS (000's)								REQ'D AFTER
Fund Sources	Prev. Alloc	FY2007	FY2008	FY2009	FY2010	FY2011	FY2012	2011
Safety Funds	203	0	0	0	0	0	0	
Local Project	23	0	0	0	0	0	0	
Contributions								
Total	225	0	0	0	0	0	0	

ROUTE: U000 PROJECT NFO PROGRAM/SYSTEM MPO Area
UPC NO.: 71426 DUIGIUDS LANE - UPGRADE FLASHING Rail Roanoke
LIGHTS AND GATES

New Project

REPORT NOTE: Balance of \$12,000.00 to be provided by NS RR.

STREET NAME:EST. SCHEDULEJURISDICTION:SalemPE0UnderwayDESCRIPTION:FROM: AT NORFOLK SOUTHERNRW0N/A

RAILROAD - DOT #469-387F; TO: (0.06 <u>CN</u> 120 FY2006

MILE SOUTH OF ROUTE 460) TO 120

SCOPE OF WORK: SAFETY/TRAFFIC OPERS/TSM

PROJECT LENGTH:

PRINCIPAL FUND SOURCE: STP

REQUIRED ALLOCATIONS (000's)								REQ'D AFTER
Fund Sources	Prev. Alloc	FY2007	FY2008	FY2009	FY2010	FY2011	FY2012	2011
Safety Funds	140	0	0	0	0	0	0	
Local Project	16	0	0	0	0	0	0	
Contributions								
Total	156	0	0	0	0	0	0	

FY2006-2008 STIP Rail
SALEM DISTRICT

ROUTE: U000 PROJECT NFO PROGRAM/SYSTEM MPO Area
UPC NO.: 71428 DUIGUIDS LANE - UPGRADE FLASHING Rail Roanoke
LIGHTS & GATES
New Project

REPORT NOTE: Balance of \$12,000.00 to be provided by NS RR.

RAILROAD; TO: DOT # 469-468F (0.07 MILE <u>CN 120</u> FY2006

SOUTH OF ROUTE 460) TO 120

SCOPE OF WORK: SAFETY/TRAFFIC OPERS/TSM

PROJECT LENGTH:

PRINCIPAL FUND SOURCE: STP

,	REQUIRED ALLOCATIONS (000's)										
Fund Sources	Prev. Alloc	FY2007	FY2008	FY2009	FY2010	FY2011	FY2012	2011			
Safety Funds	204	0	0	0	0	0	0				
Local Project	23	0	0	0	0	0	0				
Contributions											
Total	226	0	0	0	0	0	0				

Rail FY2006-2008 STIP SALEM DISTRICT

NFO ROUTE: U000 MPO Area **PROJECT** PROGRAM/SYSTEM INDUSTRIAL DRIVE - UPGRADE FLASHJING Rail Roanoke UPC NO.: 71430 **LIGHTS AND GATES New Project REPORT NOTE:** Balance of \$12,000.00 to be provided by NS RR. EST. **SCHEDULE**

JURISDICTION: Salem PΕ 0 Underway **DESCRIPTION:** FROM: AT NORFOLK SOUTHERN RW 0 N/A FY2007 RAILROAD DOT # 469-386Y; TO: (0.15 CN 120

MILE SOUTH OF ROUTE 460) то 120

SCOPE OF WORK: SAFETY/TRAFFIC OPERS/TSM

PROJECT LENGTH:

STREET NAME:

PRINCIPAL FUND SOURCE: STP

REQUIRED ALLOCATIONS (000's)									
Fund Sources	Prev. Alloc	FY2007	FY2008	FY2009	FY2010	FY2011	FY2012	2011	
Safety Funds	241	0	0	0	0	0	0		
Local Project	27	0	0	0	0	0	0		
Contributions									
Total	268	0	0	0	0	0	0		

FY2006-2008 STIP Rail
SALEM DISTRICT

NFO ROUTE: U000 MPO Area **PROJECT** PROGRAM/SYSTEM **UNION STREET - UPGRADE FLASHING** Rail Roanoke UPC NO.: 71431 **LIGHTS AND GATES New Project REPORT NOTE:** Balance of \$12,000.00 to be provided by NS RR. EST. **SCHEDULE** STREET NAME: JURISDICTION: Salem PΕ 0 Underway **DESCRIPTION:** FROM: AT NORFOLK SOUTHERN RW 0 N/A FY2006 RAILROAD - DOT # 469-382W; TO: (53 CN 120

то

120

SCOPE OF WORK: SAFETY/TRAFFIC OPERS/TSM

FEET SOUTH OF BROOME)

PROJECT LENGTH:

PRINCIPAL FUND SOURCE: STP

REQUIRED ALLOCATIONS (000's)									
Fund Sources	Prev. Alloc	FY2007	FY2008	FY2009	FY2010	FY2011	FY2012	2011	
Safety Funds	160	0	0	0	0	0	0		
Local Project	18	0	0	0	0	0	0		
Contributions									
Total	178	0	0	0	0	0	0	_	

ROUTE: EN00 UPC NO.: 56410	PROJECT FABRICATION AND INSTA INTERPRETIVE DISPLAYS		NFO OF	i	PROGRAM Enhanc			O Area oanoke
PROJECT LENGTH	JURISDICTION: Roanoke County PE 14							
	REQU	JIRED ALL	OCATION	S (000's)				REQ'D AFTER
Fund Sources	Prev. Alloc	FY2007	FY2008	FY2009	FY2010	FY2011	FY2012	2011
Transportation Enhancement Funds PROGRAM NOTE:	340 Project "grouped" see STIP	o for distric	0 t obligation	0 IS.	0	0	0	-276

ROUTE: UPC NO.: 56409	PROJECT CITY OF SALEM - CONST BICYCLE/PEDESTRIAN	RUCTION	NFO OF 7 MILE		PROGRAM Enh	//SYSTEM nancement		PO Area panoke
STREET NAME:							EST.	SCHEDULE
JURISDICTION: Sa	alem					PE	585	Underway
DESCRIPTION: FF	ROM: Western limits of Gree	n Hill Park	•			RW	0	N/A
Ro	oanoke County; TO: Eastern	corporate				CN	14,610	FY2007
lin	nits of City of Salem					TO	15,195	
SCOPE OF WORK:	ENVIRONMENTALLY REL	.ATED						
PROJECT LENGTH:	7.0000 MI STRU	ICTURE N	O.:		SU	FFICIENCY	RATING:	
PRINCIPAL FUND SOURCE: STP								
	REQI	JIRED ALI	_OCATION:	S (000's)				REQ'D AFTER
Fund Sources	Prev. Alloc	FY2008	FY2009	FY2010	FY2011	FY2012	FY2013	2012
Federal Demonstra	tion 496	0	0	0	0	0	0	14,130
Funds								
Transportation	569	0	0	0	0	0	0	14,130
Enhancement Funds								
Total	1,065	0	0	0	0	0	0	14,130
		OBLIGA	TIONS (000)'s)				Balance to
Fund Sources		Match	Previous	FY2007	FY2008	FY2009	FY2010	Complete
Federal - DEMO	PE	0	0	0	0	0	0	-
	RW	0	0	0	0	0	0	
	CN	0	0	496	0	0	0	
Federal - STP/EN	PE	0	553	0	0	0	0	
	RW	0	0	0	0	0	0	
	CN	0	0	870	0	0	0	
Other	PE	0	138	0	0	0	0	
	RW	0	0	0	0	0	0	
	CN	0	0	13,403	0	0	0	
Federal Total	PE	0	553	0	0	0	0	
	RW	0	0	0	0	0	0	0
	CN	0	0	1,366	0	0	0	
PROGRAM NOTE:	TIP Amd to obligate \$496,0 Enhancement Obligations.			N Phase	FFY07S€	ee T1877 or	n line item	for

ROUTE: EN01 UPC NO.: 59794	PROJECT CITY OF ROANOKE - REI RAILWAY STATION	NOVATION	NFO OF N&W		PROGRAM Enhanc			PO Area panoke
STREET NAME:							EST.	SCHEDULE
JURISDICTION:	Roanoke					PE	124	Complete
DESCRIPTION: USE OF PASSENGER STATION FOR RW 0								
	VISITOR'S CENTER AND MUSEUM CN 4,570							
						TO	4,694	
SCOPE OF WORKS PROJECT LENGTH PRINCIPAL FUND	:							
	REQ	UIRED ALI	OCATION	S (000's)				REQ'D AFTER
Fund Sources	Prev. Alloc	FY2007	FY2008	FY2009	FY2010	FY2011	FY2012	2011
Transportation	1,198	0	0	0	0	0	0	3,496
Enhancement Fund	3							
PROGRAM NOTE:	Project "grouped" see STI	P for distric	t obligation	S.				

ROUTE: EN03 UPC NO.: 70300	PROJECT HISTORIC HOTEL DUMAS		NFO	,	PROGRAM Enhanc			PO Area panoke
STREET NAME: JURISDICTION: DESCRIPTION: SCOPE OF WORK: PROJECT LENGTH PRINCIPAL FUND S	:	ILTURAL				PE RW CN TO	EST. 1,072 0 2,790 3,862	SCHEDULE Underway N/A FY2008
REQUIRED ALLOCATIONS (000's) Fund Sources Prev. Alloc FY2007 FY2008 FY2009 FY2010 FY2011 FY2012 2011 Transportation 190 0 0 0 0 0 3,672 Enhancement Funds PROGRAM NOTE: Project "grouped" see STIP for district obligations.								

ROUTE: EN95 UPC NO.: 16067	PROJECT THE HANGING ROCK BA PHASE 1	TTLEFIELI	NFO D TRAIL -		PROGRAM Enhand			PO Area panoke
STREET NAME:							EST.	SCHEDULE
JURISDICTION:	Roanoke County					PE	69	Complete
DESCRIPTION:	FROM: THE TRAIL LINKS TH	E CITY OF	=			RW	0	N/A
	SALEM WITH HANGING RO	CK CIVIL;	ГО:			CN	2	Underway
	WAR BATTLE SITE & PROVI	DE 4.76 M	l OF			TO	71	
	WALKING & BIKING TRAILS							
SCOPE OF WORK:	NEW CONSTRUCTION							
PROJECT LENGTH	I: 4.7600 MI							
PRINCIPAL FUND	SOURCE: STP							
	REQ	UIRED ALI	_OCATION	S (000's)				REQ'D AFTER
Fund Sources	Prev. Alloc	FY2007	FY2008	FY2009	FY2010	FY2011	FY2012	2011
Transportation	549	0	0	0	0	0	0	-479
Enhancement Fund	5							
PROGRAM NOTE:	Project "grouped" see STI	P for distric	t obligation	S.				

ROUTE: EN95 UPC NO.: 16071	PROJECT CITY OF ROANOKE - RAII	LSIDE LIN	NFO EAR PARK		PROGRAM Enhanc			PO Area panoke
STREET NAME:							EST.	SCHEDULE
JURISDICTION:	Roanoke					PE	2	Complete
DESCRIPTION:	ESCRIPTION: FROM: DEVELOPMENT OF PEDESTRIAN RW 0							
	ELEVATED WALKWAY BETWEEN CN 374 U							Underway
	HISTORIC; TO: MARKET DIS	TRICT AN	D			TO	375	
TRANSPORTATION MUSEUM.								
SCOPE OF WORK:	NEW CONSTRUCTION							
PROJECT LENGTH	l:							
PRINCIPAL FUND	SOURCE: STP							
	REQI	JIRED ALL	OCATION	S (000's)				REQ'D AFTER
Fund Sources	Prev. Alloc	FY2007	FY2008	FY2009	FY2010	FY2011	FY2012	2011
Transportation	300	0	0	0	0	0	0	75
Enhancement Fund	3							
PROGRAM NOTE:	Project "grouped" see STIF	o for distric	t obligation	S.				

ROUTE: EN96 UPC NO.: 16610	PROJECT CITY OF ROANOKE - THE MOUNTAIN/PROSPECT G		NFO Y		PROGRAM Enhand			PO Area panoke
STREET NAME:							EST.	SCHEDULE
JURISDICTION:	Roanoke					PE	1	Complete
DESCRIPTION:	FROM: TRAIL FOR PEDESTR	RIANS &				RW	0	N/A
	BICYCLISTS WITH HISTORIC	C; TO:				CN	1,301	Underway
	INTERPRETATIONS, SIGNAC	SE &				TO	1,302	
	LANDSCAPE IMPROVEMENT	ΓS						
SCOPE OF WORK PROJECT LENGTH PRINCIPAL FUND	l :							
	REQU	JIRED ALI	OCATION	S (000's)				REQ'D AFTER
Fund Sources	Prev. Alloc	FY2007	FY2008	FY2009	FY2010	FY2011	FY2012	2011
Transportation	390	0	0	0	0	0	0	912
Enhancement Fund	s							
PROGRAM NOTE:	Project "grouped" see STIF	for distric	t obligation	S.				

ROUTE: EN97 UPC NO.: 17578	PROJECT THE HANGING ROCK BA PHASE II	THE HANGING ROCK BATTLEFIELD TRAIL -						IPO Area Roanoke	
STREET NAME:							EST.	SCHEDULE	
JURISDICTION:	Roanoke County					PE	45	Complete	
DESCRIPTION:	FROM: TRAILS FOR WALKIN	IG & BIKIN	G;			RW	0	N/A	
	PEDESTRIAN & BIKE BRIDG	ES;; TO:	•			CN	560	Underway	
	PRESERVATION OF HISTOR	RIC SITES	&			TO	605		
	STRUCTURES								
SCOPE OF WORKS PROJECT LENGTH PRINCIPAL FUND	:	_ATED							
	REQ	UIRED ALL	OCATION	S (000's)				REQ'D AFTER	
Fund Sources	Prev. Alloc	FY2007	FY2008	FY2009	FY2010	FY2011	FY2012	2011	
Transportation	398	0	0	0	0	0	0	207	
Enhancement Fund	5								
PROGRAM NOTE:	Project "grouped" see STII	o for distric	t obligation	S.					

ROUTE: EN98 UPC NO.: 18772	PROJECT CITY OF ROANOKE - VA M TRANSPORTATION RENOV		NFO DF		PROGRAM Enhanc			PO Area panoke
STREET NAME:							EST.	SCHEDULE
JURISDICTION:	Roanoke					PE	52	Complete
DESCRIPTION:	FROM: RENOVATION, ADDITI	ON &				RW	0	N/A
	CONSTRUCTED IMPROVEME	NTS OF	THE;			CN	431	Underway
	TO: MUSEUM'S MAIN FACILIT	Ύ,				TO	483	
	ROANOKE'S HISTORIC FREIO	SHT STAT	ΓΙΟΝ					
SCOPE OF WORK								
PROJECT LENGTH	l:							
PRINCIPAL FUND	SOURCE: STP							
	REQUI	RED ALL	OCATION	S (000's)				REQ'D AFTER
Fund Sources	Prev. Alloc	FY2007	FY2008	FY2009	FY2010	FY2011	FY2012	2011
Transportation	386	0	0	0	0	0	0	97
Enhancement Fund	5							
PROGRAM NOTE:	Project "grouped" see STIP	for distric	t obligation	S.				

ROUTE: EN98 UPC NO.: 18773	PROJECT CITY OF ROANOKE - LICH	 K RUN GR	NFO EENWAY	ŀ	PROGRAM Enhanc			PO Area oanoke	
STREET NAME:							EST.	SCHEDULE	
JURISDICTION:	Roanoke					PE	59	Complete	
DESCRIPTION:	FROM: BICYCLE/PEDESTRIA	AN TRAIL				RW	0	Complete	
	LANDSCAPE IMPROVEMENT	TS HISTOI	RIC;			CN	927	Underway	
TO: RESOURCE INTERPRETATION TO 986									
SCOPE OF WORK: PROJECT LENGTH PRINCIPAL FUND	l:	ATED							
	REQU	JIRED ALI	OCATION	S (000's)				REQ'D AFTE	
Fund Sources	Prev. Alloc	FY2007	FY2008	FY2009	FY2010	FY2011	FY2012	2011	
Transportation	908	0	0	0	0	0	0	7	
Enhancement Fund	3								

FY2006-2008 STIP Enhancement SALEM DISTRICT

ROUTE: EN99 UPC NO.: 52047	PROJECT VIRGINIA MUSEUM OF TI SITE IMPROVEMENTS	RANSPOR	NFO TATION		PROGRAM Enhanc			PO Area panoke	
STREET NAME:							EST.	SCHEDULE	
JURISDICTION:	Roanoke					PE	5	Complete	
DESCRIPTION:	IMPROVE MUSEUM'S ROOF	& EXTEN	D			RW	0	N/A	
CANOPY OVER RAILSIDE DOCK <u>CN</u> 273									
TO 278									
SCOPE OF WORK: ENVIRONMENTALLY RELATED PROJECT LENGTH:									
PRINCIPAL FUND	SOURCE: STP								
	REQ	UIRED ALI	OCATION	S (000's)				REQ'D AFTER	
Fund Sources	Prev. Alloc	FY2007	FY2008	FY2009	FY2010	FY2011	FY2012	2011	
Transportation	90	0	0	0	0	0	0	188	
Enhancement Funda	5								
PROGRAM NOTE: Project "grouped" see STIP for district obligations.									

District-wide UPC NO.: T1868	PROJECT ENHANCEMENT PROJE (STIP)	CTS - STATEWIDE	,	PROGRAM Enhand			Area MPO
JURISDICTION: S DESCRIPTION:	statewide						
PRINCIPAL FUND SC	OURCE:						
		OBLIGATIONS (0	00's)				
Fund Sources		Match	Previous	FY2006	FY2007	FY2008	
Federal - STP/EN	PE	0	0	0	0	0	0
	RW	0	0	0	0	0	0
	CN	7,652	0	15,231	15,377	0	
PROGRAM NOTE:							

District-wide UPC NO.: T1877	PROJECT ENHANCEMENT PROJE	ECTS - SALEM (STIP)	ı	PROGRAM Enhanc		MPC	O Area
JURISDICTION: DESCRIPTION:	Salem District-wide						
PRINCIPAL FUND	SOURCE:						
		OBLIGATIONS (00	00's)				
Fund Sources		Match	Previous	FY2006	FY2007	FY2008	
Federal - STP/E	N PE	0	0	1,721	0	0	
	RW	0	0	0	0	0	0
	CN	0	0	0	0	0	0

ROUTE: ENOS UPC NO.: 78248	OT 4 TE 14 DE DO 4 DI	VAY SIGNAGE	NFO		PROGRAM Enhanc		MF	O Area	
STREET NAME:					ESTI	MATED CO	ST (000's)	SCHEDULE	
JURISDICTION:	Statewide				PE		100	FY2006	
DESCRIPTION:	STATE PARKS, NATUR	AL PRESERVE	S. SCENI	С	RW		0		
	RIVERS, EDUCATE PUE		-,		CN		0		
PROJECT LENGT	SCOPE OF WORK: PROJECT LENGTH: PRINCIPAL FUND SOURCE: STP								
		REQUIRED ALL	OCATION	S (000's)				REQ'D AFTER	₹
Fund Sources	Prev. A	Alloc FY2007	FY2008	FY2009	FY2010	FY2011	FY2012	2011	
PROGRAM NOTE: Project "grouped" see STIP item T-1868 for obligations									
PROGRAM NOTE:	PROGRAM NOTE.								

GRT0019

GRT0019

GRT0020

GRT0020

14 15

All Other Capital Projects

All Other Capital Projects

Construction of Facilities

Construction of Facilities

Salem District

Metropolitan Planning Organization: Roanoke Area Metropolitan Planning Organization Name of Federal Funds Recipient: Greater Roanoke Transit Company MPO Project STIP FY06 (\$ in 000's) FY07 (\$ in 000's) FY08 (\$ in 000's) FY09 (\$ in 000's) FY10 (\$ in 000's) Project Description FY Source Source Source Source Source Number Number Amount Amount <u>Amount</u> **Amount** <u>Amount</u> 2.030 FTA 5307 2.266 FTA 5307 GRT0001 Operating Assistance 1.893 FY06 FTA 5307 2.266 FTA 5307 2.266 FTA 5307 100 FTA JARC GRT0001 Operating Assistance 4,268 FY06 Non Fed. 4,329 Non Fed. GRT0002 151 FTA 5311 208 FTA 5311 208 FTA 5311 208 FTA 5311 Operating Assistance 110 FY06 FTA 5311 GRT0002 Operating Assistance 241 FY06 Non Fed. 281 Non Fed. 4,517 Non Fed. 4,617 Non Fed. 4,617 Non Fed. Deleted 640 min guar FY09 **GRT0003** Replacement Rolling Stock 4.480 FY06 State STP 96 Min. Guar 48 Min. Guar GRT0003 Replacement Rolling Stock 1,120 FY06 Non Fed. 24 Non Fed. 12 Non Fed. Deleted 160 non fed FY09 GRT0004 Preventative Maintenance 166 FY06 State STP 266 Min. Guar 164 Min. Guar. Adj 2: Change fed source from SSTP to MG GRT0004 Preventative Maintenance 41 FY06 Non Fed. 66 Non Fed. 41 Non Fed. GRT0005 eleted 40 Min Guar FY09 Rehabilitation of Facilities 520 FY06 State STP 200 Min. Guar. 80 Min. Guar. GRT0005 Rehabilitation of Facilities 130 FY06 Non Fed. 50 Non Fed. 20 Non Fed. Deleted 10 non fed FY09 All Other Capital Projects All Other Capital Projects GRT0006 176 FY06 State STP 144 FTA 5309 GRT0006 FY06 Non Fed. 36 Non Fed. GRT0007 Expansion Rolling Stock 48 Min. Guar 792 FTA 5309 Adj 2: Change fed source from SSTP to MG Expansion Rolling Stock Rehabilitate Rolling Stock GRT0007 12 Non Fed 198 Non Fed. 96 Min. Guar Adj 2: Change fed source from SSTP to MG Rehabilitate Rolling Stock 24 Non Fed. source from SSTP to MG ITS and Related Projects 80 Min. Guar ITS and Related Projects ADP-Hardware/Software 20 Non Fed. Moved Fv09 to FY08-reduced by 176 (GRTC0011-15) Moved Fy09 to FY08-reduced by 43 (GRTC0011-15) 10 All Other Capital Projects 256 Min. Guar 720 Min. Guar 10 All Other Capital Projects 64 Non Fed. 180 Non Fed. **GRT0008** Capital Preventive Maintenance 11.7A.00 164 Equity Bon. GRT0008 Capital Preventive Maintenance 11.7A.00 41 Non Fed GRT0009 Purchase Replacement Van 144 Equity Bon. GRT0009 Purchase Replacement Var 36 Non Fed. 48 Equity Bon. 12 Non Fed. GRT0010 Purchase Support Vehicles GRT0010 Purchase Support Vehicles GRT0011 Purchase Misc Equipment 16 Equity Bon GRT0011 Purchase Misc Equipment 4 Non Fed. GRT0012 16 Equity Bon. Shop Equipment GRT0012 4 Non Fed. Shop Equipment GRT0013 GRT0013 18 Equity Bon. 5 Non Fed. ADP Hardware ADP Hardware GRT0014 ADP Software 4 Equity Bon **GRT0014** ADP Software Non Fed. GRT0015 Purchase of Bike Racks, ITS or Misc. Equipment 14 Equity Bon GRT0015 Purchase of Bike Racks, ITS or Misc. Equipment 4 Non Fed. GRT0016 All Other Capital Projects 48 FTA 5309 50 FTA 5309 54 FTA 5309 56 FTA 5309 Bus Restoration 11 12 12 13 13 14 **GRT0016** All Other Capital Projects 12 Non Fed. 13 Non Fed. 14 Non Fed. 14 Non Fed. Bus Restoration Intermodal Facility GRT0017 All Other Capital Projects 38 FTA 5309 40 FTA 5309 43 FTA 5309 45 FTA 5309 GRT0017 All Other Capital Projects 10 Non Fed. 10 Non Fed. 11 Non Fed. 11 Non Fed. ntermodal Facility Virginia Railway Station **GRT0018** All Other Capital Projects 48 FTA 5309 50 FTA 5309 54 FTA 5309 56 FTA 5309 Virginia Railway Station GRT0018 All Other Capital Projects 12 Other Fed 13 Non Fed. 14 Non Fed. 14 Non Fed.

95 FTA 5309

24 Non Fed.

100 FTA 5309

25 Non Fed.

520 FTA 5309

130 Non Fed.

109 FTA 5309

27 Non Fed.

113 FTA 5309

28 Non Fed.

Link Passenger Facility

Link Passenger Facility Storage Facility

Storage Facility

Statewide Transportation Improvment Program for Transit and TDM Projects FY06 - FY10

	Name of Fe	ederal Funds Recipient:	RADAR -	UHST	S. Inc. Roan	oke Cou	ntv						
IPO Project		auto i i uniuo i i o o i pionii.		′06 (\$ in			\$ in 000's)	FY08	(\$ in 000's)	FY09 (\$ in 000's)		FY10 (\$ in 000's)
Number	Category	Project Description	Amount	Amount FY Source			Source	Amount	Source	Amount	Source	Amount	Source
	Bus Project	Operating Assistance	115	FY06	FTA 5311	84	FTA 5311	84	FTA 5311	84	FTA 5311	84	FTA 5311
	Bus Project	Operating Assistance	134	FY06	Non Fed.	94	Non Fed.	94	Other Fed.	94	Other Fed.	94	Other Fed.
	Bus Project	Replacement Rolling Stock	160	FY06	State STP	54	FTA 5310						
	Bus Project	Replacement Rolling Stock	40	FY06	Non Fed.	14	Non Fed.						
	Bus Project	All Other Capital Projects	80	FY06	State STP			28	FTA 5311				_
		All Other Capital Projects											
	Bus Project	Operating Assistance											
	Bus Project	Operating Assistance	ana	ko	State STP	200	Non Fed.	1/1 (20)	Non Fed. FTA 5310				FTA 5311
		Replacement Rolling Stock	20	FY06		200	ii Ca		Non Fed.				Non Fed.
	Bus Project	A City Capital Projects	200		State STP	D							ittoff f ed.
	Bus Project	All Other Capital Projects	15	FY06	Non Fed.								
	A 110		NII	IC	TNAC	CNI							
	7.7.11(0)	ghany A[JJU	JO	TME								
	Das	iovoi)											
	res	gional Pla	ease	9 5	ee fol	IOW	ına r	pade	es to				
	Clava												
	COLI	mission un	date		finan	cial	infor	mat	ion				
			and the last of th			2010200							
	-												

	M	etropolitan	Planning Organization:	Roanoke	Area	Metropolita	n Plannin	g Organiza	ation	•				
		Name of Fe	deral Funds Recipient:	RADAR -	RADAR - UHSTS, Inc. Roanoke County									
	MPO Project			FY	FY06 (\$ in 000's)		FY07 (\$ in 000's)		FY08 (\$ in 000's)		FY09 (\$ in 000's)		FY10 (§ in 000's)
	Number	Category	Project Description	<u>Amount</u>	FY	Source	Amount	Source	Amount	Source	<u>Amount</u>	Source	<u>Amount</u>	Source
1		Bus Project	Operating Assistance	115	FY06	FTA 5311	84 F	TA 5311	84	FTA 5311	84 I	FTA 5311	84	FTA 5311
1		Bus Project	Operating Assistance	134	FY06	Non Fed.	94 N	lon Fed.	94	Other Fed.	94 (Other Fed.	94	Other Fed.
2		Bus Project	Replacement Rolling Stock	160	FY06	State STP	54 F	TA 5310			40 I	FTA 5310		
2		Bus Project	Replacement Rolling Stock	40	FY06	Non Fed.	14 N	lon Fed.						
3		Bus Project	All Other Capital Projects	80	FY06	State STP			28	FTA 5311				
3		Bus Project	All Other Capital Projects	20	FY06	Non Fed.			7	Non Fed.				
4		Bus Project	Operating Assistance				200 F	TA JARC	200	FTA JARC				
4		Bus Project	Operating Assistance				200 N	lon Fed.	200	Non Fed.				
5		Bus Project	Replacement Rolling Stock	80	FY06	State STP			69	FTA 5310	160 I	FTA 5311	168	FTA 5311
5		Bus Project	Replacement Rolling Stock	20	FY06	Non Fed.			17	Non Fed.	40 1	Non Fed.	42	Non Fed.
6		Bus Project	All Other Capital Projects	60	FY06	State STP					60 I	FTA 5311		
6		Bus Project	All Other Capital Projects	15	FY06	Non Fed.					15 1	Non Fed.		
L														

FY 2009-2010 TIP Addendum

Jurisdiction	System	UPC	Cost Estimate	Phase	Planned Obligation for Phase	Route	Description	Potential Fund Source
Fiscal Year 20	009 Project L	ist for Fe	deral Obligations					
Roanoke County	Interstate	80056	PE \$412,50 RW \$2,337,50 CN \$ TO \$2,750,00	0 2-RW	\$1,636,250	73	Interstate 73 - Engineering & Right of Way (Roanoke County)	DEMO
Roanoke	Urban	86672	PE \$46,41 RW \$ CN \$340,35 TO \$386,77	Valley Alleghany Regional Commission	Roanoke Valley Area FY 2006-08 TIP ADJUSTMENT Please see the Urbar for updated financial		HSIP Proactive Safety Projects (City of Roanoke)	HSIP
Botetourt County	Interstate	79039	PE \$374,75 RW \$ CN \$3,172,11 TO \$3,546,86	Valley Alleghany Regional Commission	Roanoke Valley Area MPO FY 2006-08 TIP ADJUSTMENT Please see the Interstate Se for updated financial informa	ection ation.	Interstate 81 - Interim Safety/Operational Improvements at Exit 150	NH/IM
Roanoke	Urban	80559	PE \$15,00 RW \$ CN \$100,00 TO \$115,00	3-CN	\$70,000	n/a	Transit Corridor Improvements	STP
Salem	Misc.	86530	PE \$15,00 RW \$20,00 CN \$146,41 TO \$181,41	0 2 2-RW	\$14,000	n/a	Construct Shared Use Pathway Along Riverside Drive; From Mill Lane to Municipal Park; Approximately 0.4 Miles	STP
Salem	Misc.	86530	PE \$15,00 RW \$20,00 CN \$146,41 TO \$181,41	Valley Alleghany Regional Commission	Roanoke Valley Area MP0 FY 2006-08 TIP ADJUSTMENT Please see the Miscellane for updated financial infor		Construct Shared Use Pathway Along Riverside Drive; From Mill Lane to Municipal Park; Approximately 0.4 Miles	STP
Roanoke	Urban	80561	PE \$1,800,16 RW \$4,010,83 CN \$8,182,02 TO \$13,993,01	2-RW	\$2,807,584	n/a	Develop Orange Avenue to Urban 6-Lanes	STP
Roanoke County	Primary	17698	PE \$3,960,42 RW \$7,622,26 CN \$31,135,84 TO \$42,718,53	1 9 3-CN 5	\$21,795,094	11	Route 11/460 - Widen to 4-Lane w/curb, gutter, and raised median	STP
Botetourt County	Secondary	57034	PE \$152,00 RW \$290,67 CN \$684,48 TO \$1,127,15	3 3-CN 7	\$479,138	675	Route 675 - Vertical Curve Improvement	STP
				Total	\$29,363,282			

FY 2009-2010 TIP Addendum

Jurisdiction	System	UPC	Co	st Estimate	Phase	Planned Obligation for Phase	Route	Description	Potential Fund Source
Fiscal Year 20	10 Project L	ist for Fe	deral C	bligations					
Roanoke County	Secondary	18722	PE RW CN TO	\$294,000 \$20,111 \$1,247,676 \$1,561,787	2-RW	\$14,078	649	Route 649 - Reconstruction	STP
Roanoke	Urban	688	PE RW CN TO	\$1,156,705 \$9,247,000 \$12,644,855 \$23,048,560	3-CN	\$8,851,399	n/a	13th Street & Hollins Road - Reconstruction 4-Lane and 2-Lane	STP
Roanoke	Interstate	80518	PE RW CN TO	\$1,350,000 \$500,000 \$9,000,000 \$10,850,000	2-RW	\$350,000	581	Interstate 581 - Interim Safety/Operational Improvements at Elm Avenue	STP
Roanoke	Urban	80554	PE RW CN TO	\$714,285 \$595,237 \$3,452,376 \$4,761,898	2-RW	\$416,666	n/a	Develop Elm Avenue to Urban 6-Lanes	STP
Botetourt County	Secondary	52854	PE RW CN TO	\$7,282 \$58,262 \$218,481 \$284,025	2-RW	\$40,783	640	Route 640 - Spot Improvements	STP
Botetourt County	Primary	77300	PE RW CN TO	\$464,686 \$99,946 \$3,721,379 \$4,286,011	Valley Alleghany	Roanoke Valley Area MPC FY 2006-10 TIP ADJUSTMENT Please see the Primary Se or updated financial inform		Route 11 - Replace Structure over Tinker Creek (STR#1012)	BR
Botetourt County	Primary	77302	PE RW CN TO	\$102,098 \$102,098 \$640,587 \$844,783	Valley Alleghany Regional	toanoke Valley Area MPO Y 2006-10 TIP ADJUSTMENT Please see the Primary Sec or updated financial inform		Route 11 - Replace Structure over Tinker Creek (STR#1013)	BR
Roanoke County	Primary	82193	PE RW CN TO	\$294,862 \$386,624 \$2,940,056 \$3,621,542	Alleghany Regional	Roanoke Valley Area MPO AY 2006-10 TIP ADJUSTMENT Please see the Primary Sec or updated financial inform		Route 220 - Replace Structure over Back Creek (STR#1039)	BR
		Totals \$9,672,926							

Note 1: Per VDOT Programming Division planned obligation is 70% of phase cost estimate.

Note 2: Project cost estimates based on latest information obtained from VDOT's Project Cost Estimating System (PCES)

TIP Amendment to bring RVAMPO TIP into compliance with SAFETEA-LU

Jurisdiction	System	UPC	Cos	st Estimate	Phase	Planned Obligation for Phase		Description	Potential Fund Source
Fiscal Year 20	010 Project L	ist for Fe	deral C	bligations					
Roanoke County	Secondary	18722	PE RW CN TO	\$294,000 \$20,111 \$1,247,676 \$1,561,787	2-RW	\$14,078	649	Route 649 - Reconstruction	STP
Roanoke	Urban	688	PE RW CN TO	\$1,156,705 \$9,247,000 \$12,644,855 \$23,048,560	3-CN	\$8,851,399	n/a	13th Street & Hollins Road - Reconstruction 4-Lane and 2-Lane	STP
Roanoke	Interstate	80518	PE RW CN TO	\$1,350,000 \$500,000 \$9,000,000 \$10,850,000	2-RW	\$350,000	581	Interstate 581 - Interim Safety/Operational Improvements at Elm Avenue	STP
Roanoke	Urban	80554	PE RW CN TO	\$714,285 \$595,237 \$3,452,376 \$4,761,898	2-RW	\$416,666	n/a	Develop Elm Avenue to Urban 6-Lanes	STP
Botetourt County	Secondary	52854	PE RW CN TO	\$7,282 \$58,262 \$218,481 \$284,025	2-RW	\$40,783	640	Route 640 - Spot Improvements	STP
Botetourt County	Primary	77300	PE RW CN TO	\$464,686 \$99,946 \$3,721,379 \$4,286,011	n/a	Not Available	11	Route 11 - Replace Structure over Tinker Creek (STR#1012)	BR
Botetourt County	Primary	77302	PE RW CN TO	\$102,098 \$102,098 \$640,587 \$844,783	n/a	Not Available	11	Route 11 - Replace Structure over Tinker Creek (STR#1013)	BR
Roanoke County	Primary	82193	PE RW CN TO	\$294,862 \$386,624 \$2,940,056 \$3,621,542	n/a	Not Available	220	Route 220 - Replace Structure over Back Creek (STR#1039)	BR
					Totals	\$9,672,926			

Note 1: Per VDOT Programming Division planned obligation is 70% of phase cost estimate.

Note 2: Project cost estimates based on latest information obtained from VDOT's Project Cost Estimating System (PCES)



Metropolitan Planning Organization

313 Luck Avenue, SW / PO Box 2569 / Roanoke, Virginia 24010 TEL: 540.343.4417 / FAX: 540.343.4416 / www.rvarc.org / rvarc@rvarc.org

The 27th day of September, 2007

RESOLUTION

by the Roanoke Valley Area Metropolitan Planning Organization Recommending Approval of the <u>Transportation Improvement Program</u> for Fiscal Years 2006-2010 for the Roanoke Urban Area

WHEREAS, it is the position of the Roanoke Valley Area Metropolitan Planning Organization that projects proposed for improving transportation in the Roanoke urban area should be examined closely, and

WHEREAS, a *Transportation Improvement Program* (TIP) has been prepared to initiate review by the Roanoke Valley Area Metropolitan Planning Organization of proposed transportation improvements for fiscal years 2006-2010, and

WHEREAS, inclusion of transportation projects in the *Transportation Improvement Program* is a condition of federal participation in the funding of that project, and

WHEREAS, a *Transportation Improvement Program* is required to be submitted to the Virginia Department of Transportation for inclusion in the State Transportation Improvement Program, and

WHEREAS, the TIP is subject to additional change based on public input, availability of additional project information, and project prioritization by the Roanoke Valley Area Metropolitan Planning Organization Policy Board;

WHEREAS, the Transportation Technical Committee has reviewed this document and has recommended that the Roanoke Valley Area Metropolitan Planning Organization Policy Board forward the *Transportation Improvement Program* to the Virginia Department of Transportation for inclusion in the State Transportation Improvement Program;

THEREFORE BE IT RESOLVED that the Roanoke Valley Area Metropolitan Planning Organization does hereby approve the 2006-2010 Transportation Improvement Program.

Don Davis Chairman



Roanoke Valley-Alleghany Regional Commission, Virginia Department of Transportation



Metropolitan Planning Organization

313 Luck Avenue, SW / PO Box 2569 / Roanoke, Virginia 24010 TEL: 540.343.4417 / FAX: 540.343.4416 / www.rvarc.org / rvarc@rvarc.org

The 27th day of September, 2007

RESOLUTION OF CONCURRENCE ON STRATEGY TO INCORPORATE THE FY 2009-2010 ADDENDUM TO THE FY 2006-2008 TRANSPORTATION IMPROVEMENT PROGRAM

WHEREAS, the Roanoke Valley Area Metropolitan Planning Organization (RVAMPO) is designated by the Governor of Virginia to comply with Federal Title 23 Regulations, Section 134. Metropolitan Planning, and is responsible for managing the continuous, cooperative and comprehensive transportation planning process in the Roanoke urbanized area.

WHEREAS, the RVAMPO is required to develop and update a long-range transportation plan for the metropolitan area covering a planning horizon of at least twenty years that fosters (1) mobility and access for people and goods, (2) efficient system performance and preservation, and (3) quality of life.

WHEREAS, the RVAMPO is required to develop a Transportation Improvement Program (TIP) based on the long-range transportation plan and designed to serve the area's goals, using spending, regulating, operating, management, and financial tools. The TIP must be updated every 4 years by the RVAMPO and the Governor of Virginia in order for projects to receive federal funding under Title 23 and 49, and the Safe, Accountable, Flexible, Efficient Transportation Equity Act: A Legacy for Users (SAFETEA-LU).

WHEREAS, the RVAMPO concurs with the strategy set forth by the Virginia Department of Transportation, Virginia Department of Rail and Public Transportation, Federal Highway Administration, and Federal Transit Administration for compliance with SAFETEA-LU regulations; and

WHEREAS, this strategy includes working toward adoption of the project listing addendum, identifying obligation by project phase for the FY2009-2010 years through either administrative modification or amendment to the FY2006-2008 TIP, and the completion of all required public participation activities associated with amending the FY 2006-2008 TIP.

NOW, THEREFORE, BE IT RESOLVED that the Roanoke Valley Area Metropolitan Planning Organization does hereby approve and endorse the strategy to incorporate the project listing addendum to the FY 2006-2008 Transportation Improvement Program.

Don Davis Chairman



Roanoke Valley-Alleghany Regional Commission, Virginia Department of Transportation



313 Luck Avenue, SW / PO Box 2569 / Roanoke, Virginia 24010 TEL: 540.343.4417 / FAX: 540.343.4416 / www.rvarc.org / rvarc@rvarc.org

STATEMENT OF CERTIFICATION ROANOKE URBANIZED AREA

The Roanoke Valley Area Metropolitan Planning Organization (MPO) and the Virginia Department of Transportation (VDOT) hereby certify and attest that the transportation planning process conducted within the Roanoke Metropolitan Study Area by its agents and/or representatives, and funded under the latest Unified Planning Work Program, is addressing the major issues facing the area and is being carried out in conformance with all applicable requirements of:

- 1. 49 U.S.C. Section 5323(k) and 23 U.S.C. 134;
- 2. Title VI of the Civil Rights Act of 1964 and the Title VI Assurance executed by each State under 23U.S.C. 324 and 29 U.S.C. 794;
- 3. Section 1101 of the Transportation Equity Act for the 21st Century (Pub. L. 105-178) regarding the involvement of disadvantaged business enterprises in the FHWA and the FTA funded project (Sec. 105(f), Pub. L. 97-424, 96 Stat. 2100, 49 CFR part 23);
- 4. The provision of the Americans With Disabilities Act of 1990 (Pub. L. 101-336, 104 Stat. 327, as amended) and the U.S. DOT implementing regulation;
- 5. The provision of 49 CFR part 20 regarding restrictions on influencing certain activities; and

ATTEST	ROANOKE VALLEY AREA METROPOLITAN PLANNING ORGANIZATION
By: Wayne G Strickland, Secretary	By: Don Davis, Chairman
•	Date: April 27,2006
ATTEST By: Mallh Sg	VIRGINIA DEPARTMENT OF TRANSPORTATION By: Date: 05-18-08



Metropolitan Planning Organization

313 Luck Avenue, SW / PO Box 2569 / Roanoke, Virginia 24010 TEL: 540.343.4417 / FAX: 540.343.4416 / www.rvarc.org / rvarc@rvarc.org

The 6th day of December, 2007

RESOLUTION

Approving Amendment #1 to the Roanoke Valley Area FY 2006-2010 Transportation Improvement Program

WHEREAS, the Roanoke Valley Area Metropolitan Planning Organization approved the *FY 2006-2010 Transportation Improvement Program* on September 27, 2007; and

WHEREAS, the inclusion of transportation projects in the Transportation Improvement Program is a condition of federal participation in the funding of that project; and

WHEREAS, public input has been sought in amending the FY 2006-2010 Transportation Improvement Program in accordance with the Roanoke Valley Area Metropolitan Planning Organization's Public Participation Plan approved/updated on June 28, 2007; and

WHEREAS, Amendment #1 of the FY 2006-2010 Transportation Improvement Program is to obligate funding to proceed with preliminary engineering for Phase II of the I-581 Valley View Interchange Project (UPC 16595) in the City of Roanoke, Virginia; and


WHEREAS, the MPO's Transportation Technical Committee reviewed the proposed amendment at their November 9, 2007 meeting and recommended approval by the Roanoke Valley Area MPO Policy Board,

NOW, THEREFORE BE IT RESOLVED, that the Roanoke Valley Area Metropolitan Planning Organization Policy Board does hereby approve Amendment #1 to the *FY 2006-2010 Transportation Improvement Program,* as presented.

Dr. David Trinkle

Chairman





Metropolitan Planning Organization

313 Luck Avenue, SW / PO Box 2569 / Roanoke, Virginia 24010 TEL: 540.343.4417 / FAX: 540.343.4416 / www.rvarc.org / rvarc@rvarc.org

November 6, 2007

Mr. Michael Gray, District Planning Manager VDOT, Salem District Office P.O. Box 3071 Salem, VA 24153

RE: TIP Adjustments for UPC's 80559, 86530, 86672, 87694, & 87698

Dear Michael:

The Roanoke Valley Area Metropolitan Planning Organization (RVAMPO) 2006-10 Transportation Improvement Program (TIP) has been adjusted with changes to the projects listed below. The adjustments constitute minor obligation amount changes and the splitting out of a phase of projects already contained in the TIP.


- UPC 80559 Obligates \$92,000 of Surface Transportation Program and Equity Bonus funds for safety and traffic operations in the City of Roanoke.
- UPC 86530 Obligates \$163,271 of Highway Safety Improvement Program funds for a shared use pathway along Riverside Drive in the City of Salem.
- UPC 86672 Obligates \$348,092 of Highway Safety Improvement Program funds for safety improvement projects in the City of Roanoke.
- UPC 87694 Obligates \$28,000 of Surface Transportation Program funds for right-of-way and building demolition for the Route 11/460 widening project in Roanoke County. This project is being separated from the parent project (UPC 17698) in order for demolition to occur prior to construction starting.
- UPC 87698 Obligates \$14,200 of Surface Transportation Program funds for right-of-way and building demolition for the Route 779 intersection project in **Botetourt County**. This project is being separated from the parent project (UPC 52803) in order for demolition to occur prior to construction starting.

Sincerely,

Wayne G Strickland Secretary RVAMPO

Cc: Mark Jamison, City of Roanoke; Melinda Payne, City of Salem; Tim Beard, Roanoke County; Jeffrey Busby, Botetourt County

Members: Bedford, Botetourt and Roanoke counties, the cities of Roanoke and Salem, the Town of Vinton, the Greater Roanoke Transit Company, Roanoke Regional Airport and the Virginia Department of Transportation



313 Luck Avenue, SW / PO Box 2569 / Roanoke, Virginia 24010 TEL: 540.343.4417 / FAX: 540.343.4416 / www.rvarc.org / rvarc@rvarc.org

January 31, 2008

Mr. Michael Gray, District Planning Manager VDOT, Salem District Office P.O. Box 3071 Salem, VA 24153

RE: TIP Adjustments for UPC's 15189 & 80558

Dear Michael:

The Roanoke Valley Area Metropolitan Planning Organization (RVAMPO) 2006-10 Transportation Improvement Program (TIP) has been adjusted with changes to the projects listed below.


- UPC 15189 Obligates \$5.6 million of additional funds for reconstruction of a portion of Colonial Avenue in the Roanoke County.
- UPC 80558 Obligates \$89,972 of Surface Transportation Program funds for corridor improvements on Herschberger Road in the City of Roanoke.

Sincerely,

Wayne G. Strickland Secretary RVAMPO

Cc: Tim Beard, Roanoke County
Mark Jamison, City of Roanoke





313 Luck Avenue, SW / PO Box 2569 / Roanoke, Virginia 24010 TEL: 540.343,4417 / FAX: 540.343.4416 / www.rvarc.org / rvarc@rvarc.org

January 31, 2008

Mr. Neil Sherman Virginia Dept. of Rail and Public Transportation P.O. Box 590 Richmond, VA 23218

RE: TIP Adjustment for RADAR

Dear Mr. Sherman:

The Roanoke Valley Area Metropolitan Planning Organization (RVAMPO) FY 2006-2010 Transportation Improvement Program (TIP) has been adjusted to include an additional \$40,000 in FY 2009 for the replacement of rolling stock by RADAR.

Attached is an excerpt from the RVAMPO TIP demonstrating the adjustment. The full TIP can be printed from our website at http://www.rvarc.org/work/TIP0610.pdf.

Sincerely,


Wayne & Strickland Secretary RVAMPO

Wayn G. Stucker

Enclosure

Cc: Curtis Andrews, RADAR





Metropolitan Planning Organization

313 Luck Avenue, SW / PO Box 2569 / Roanoke, Virginia 24010 TEL: 540.343.4417 / FAX: 540.343.4416 / www.rvarc.org / rvarc@rvarc.org

April 1, 2008

Mr. Michael Gray, District Planning Manager VDOT, Salem District Office P.O. Box 3071 Salem, VA 24153

RE: TIP Adjustments for UPC's 87187, 87188, 79039, & 15187

Dear Michael:

The Roanoke Valley Area Metropolitan Planning Organization (RVAMPO) 2006-10 Transportation Improvement Program (TIP) has been adjusted with changes to the projects listed below.


- UPC 87187 Obligates \$32,598 (FY 2008) and \$293,384 (FY 2009) of Safe Routes to School (SRS) funds to make safety improvements near Addison Middle School in the City of Roanoke.
- UPC 87188 Obligates \$21,867 (FY 2008) and \$196,804 (FY 2009) of Safe Routes to School (SRS) funds to make safety improvements near Forest Park Elementary School in the City of Roanoke.
- UPC 79039 Obligates \$131,974 (FY 2008) of National Highway and Interstate
 Maintenance Fund to improve traffic operations at the I-81 Exit 150 Interchange in
 Botetourt County.
- UPC 15187 Obligates \$960,018 (FY 2008) of Bridge Replacement funds to reconstruct the McVitty Rd. bridge at its intersection with Route 419 in Roanoke County.

Sincerely,

Wayne 6 Strickland Secretary RVAMPO

Cc: Tim Beard, Roanoke County
Mark Jamison, City of Roanoke
Jeff Busby, Botetourt County





Metropolitan Planning Organization

313 Luck Avenue, SW / PO Box 2569 / Roanoke, Virginia 24010 TEL: 540.343.4417 / FAX: 540.343.4416 / www.rvarc.org / rvarc@rvarc.org

April 29, 2008

Mr. Michael Gray, District Planning Manager VDOT, Salem District Office P.O. Box 3071 Salem, VA 24153

RE: TIP Adjustments for UPC's 58279, 58280, 71725, 79039

Dear Michael:

The Roanoke Valley Area Metropolitan Planning Organization (RVAMPO) 2006-10 Transportation Improvement Program (TIP) has been administratively modified with changes to the following projects.

- UPC 58279 Obligates \$2.26 million (FY2008) and releases \$5,000 for right-of-way acquisition to reconstruct a portion of Route 679 (Buck Mountain Rd.) in Roanoke County.
- UPC 58280 Obligates \$174,000 (FY 2008) and releases \$18,000 for right-of-way acquisition to replace bridge #15098 on John Richardson Rd. in Roanoke County.
- UPC 71725 Moves \$63,000 of funding from FY2007 to FY2008 for the construction of a pedestrian crossing on 10th St. in the City of Roanoke.
- UPC 79039 Obligates \$2.63 million (FY 2008) and moves \$118,109 from FY2009 to FY2008 to improve traffic operations at the I-81 Exit 150 Interchange in Botetourt County.

The Transportation Improvement Program and complete information on these changes can be found on our website at www.rvarc.org/work/TIP0610.pdf.

Sincerely,

Wayne G. Strickland Secretary RVAMPO

Cc: Tim Beard, Roanoke County
Mark Jamison, City of Roanoke
Jeff Busby, Botetourt County





313 Luck Avenue, SW / PO Box 2569 / Roanoke, Virginia 24010 TEL: 540.343.4417 / FAX: 540.343.4416 / www.rvarc.org / rvarc@rvarc.org

May 15, 2008

Mr. Michael Gray, District Planning Manager VDOT, Salem District Office P.O. Box 3071 Salem, VA 24153

RE: TIP Adjustments for UPC's 77300, 77302, & 82193

Dear Michael:

The Roanoke Valley Area Metropolitan Planning Organization (RVAMPO) 2006-10 Transportation Improvement Program (TIP) has been administratively modified with changes to the following projects.

- UPC 77300 Obligates \$240,596 (FY2008) for preliminary engineering to replace bridge number 1012, which is over Tinker Creek on Route 11, near Gibson Lane, in Botetourt County.
- UPC 77302 Obligates \$238,434 (FY2008) for preliminary engineering to replace bridge number 1013, which is over Tinker Creek on Route 11, near Brown Road, in Botetourt County.
- UPC 82193 Obligates \$309,917 (FY2008) for preliminary engineering to replace bridge number 1039, which is over Back Creek on US 220 in Roanoke County.

The Transportation Improvement Program and complete information on these changes can be found on our website at www.rvarc.org/work/TIP0610.pdf.

Sincerely,

Wayne Gustrickland Secretary RVAMPO

Cc: Tim Beard, Roanoke County Jeff Busby, Botetourt County





313 Luck Avenue, SW / PO Box 2569 / Roanoke, Virginia 24010 TEL: 540.343.4417 / FAX: 540.343.4416 / www.rvarc.org / rvarc@rvarc.org

June 16, 2008

Ashley Nusbaum, Dept. of Rail and Public Transportation 1313 E. Main Street Suite 300 Richmond, Virginia 23218-0590

Re: TIP Adjustment for FY 2008

Dear Ms. Nusbaum,

The Roanoke Valley Area Metropolitan Planning Organization's FY 2006-2008 Transportation Improvement Program has been adjusted with changes to the funding type and obligations in the FY 2008 program of projects for the Greater Roanoke Transit Company. Since the changes only pertain to federal obligation amounts for existing projects, it has been handled as administratively as a TIP Adjustment. The adjusted TIP can be viewed or printed from our website at http://www.rvarc.org/work/TIP0610.pdf.

Sincerely,

Wayre G. Strickland
Secretary RVAMPO

Cc: Stephanie Giles, Greater Roanoke Transit Company





Metropolitan Planning Organization

313 Luck Avenue, SW / PO Box 2569 / Roanoke, Virginia 24010 TEL: 540.343.4417 / FAX: 540.343.4416 / www.rvarc.org / rvarc@rvarc.org

June 16, 2008

Mr. Michael Gray, District Planning Manager VDOT, Salem District Office P.O. Box 3071 Salem, VA 24153

RE: TIP Adjustments for UPC's 70623, 82093, & 90086

Dear Michael:

The Roanoke Valley Area Metropolitan Planning Organization (RVAMPO) 2006-10 Transportation Improvement Program (TIP) has been administratively modified with changes to the following projects.

- UPC 70623 Obligates \$1,251,000 (FY2008) for construction of interstate guardrails in the Salem District.
- UPC 82093 Obligates \$332,000 (FY2008) and \$68,000 (FY 2009) for preliminary engineering of a traffic management system in the Commonwealth of Virginia.
- UPC 90086 Obligates \$353,924 (FY2008) for preliminary engineering to replace bridge numbers 6141 and 6142, which are over Glade Creek on Rt. 738 in Botetourt County.

The Transportation Improvement Program and complete information on these changes can be found on our website at www.rvarc.org/work/TIP0610.pdf.

Sincerely,

Wayne G. Strickland Secretary RVAMPO

Cc: Jeff Busby, Botetourt County

