Appendix A

VDOT
Virginia Roadway Functional Classification
Definitions and Maps







VDOT Roadway Functional Classification Definitions

Functional classification is the process by which streets and highways are grouped into classes, or systems, according to the character of service they are intended to provide. The Virginia Department of Transportation's (VDOT) Transportation and Mobility Planning Division (TMPD) is responsible for maintaining the Commonwealth's official Federal Functional Classification System.

Geographic Areas

Urbanized - Areas designated by the Census Bureau having a population of 50,000 or more

Small Urban - Areas designated by the Census Bureau having a population of 5,000 or more and not part of an urbanized area, also referred to as urban clusters on the maps

Rural - All areas not designated urbanized or small urban

Rural Functional Classification System

Rural principal arterial

- Serves corridor movements of substantial statewide or interstate travel
- Serves all urban areas of 50,000 and over population and a majority of those over 25,000
- Provide an integrated network without stub connections

Rural minor arterial

- Link cities and large towns (and other generators, such as major resorts)
- Spaced at such intervals so that all developed areas of the state are within a reasonable distance of an arterial highway
- Provide service to corridors with trip lengths and travel density greater than those served by rural collectors or local systems
- Design should be expected to provide for relatively high overall speeds, with minimum interference to through movement

Rural major collector

 Provide service to any county seat not on an arterial system, to larger towns not directly served by higher systems







- Link the above to nearby larger towns or routes of higher classification
- Serve the more important intra-county travel corridors

Rural minor collector

- Spaced at intervals, consistent with population density
- Collect traffic from local roads and bring all developed areas within a reasonable distance of a collector road
- Provide service to the remaining smaller communities
- Link local traffic generators with their rural hinterland

Rural local

- Serves primarily to provide direct access to adjacent land
- Provide service to travel over relatively short distances as compared to collectors or other higher systems
- All facilities not on one of the higher systems

Urban Functional Classification System

Urban principal arterial

- Serves the major centers of activity of a metropolitan area
- Highest traffic volume corridors
- Roads serving the longest trip desires
- Carry a high proportion of the total urban area travel on a minimum of mileage
- Carry significant amounts of intra-area travel

Urban minor arterial

- Interconnect with and augment the urban principal arterial system and provide service to trips of moderate length at a lower level of travel mobility than principal arterials
- Include all arterials not classified as a principal and contains facilities that place more emphasis
 on land access, and offer a lower level of traffic mobility







Urban collector

- Provides land access and traffic circulation within residential neighborhoods, commercial, and industrial areas
- Distributes trips from the arterials through these areas to their ultimate destination
- Collects traffic from local streets and channels it to the arterial system

Urban local

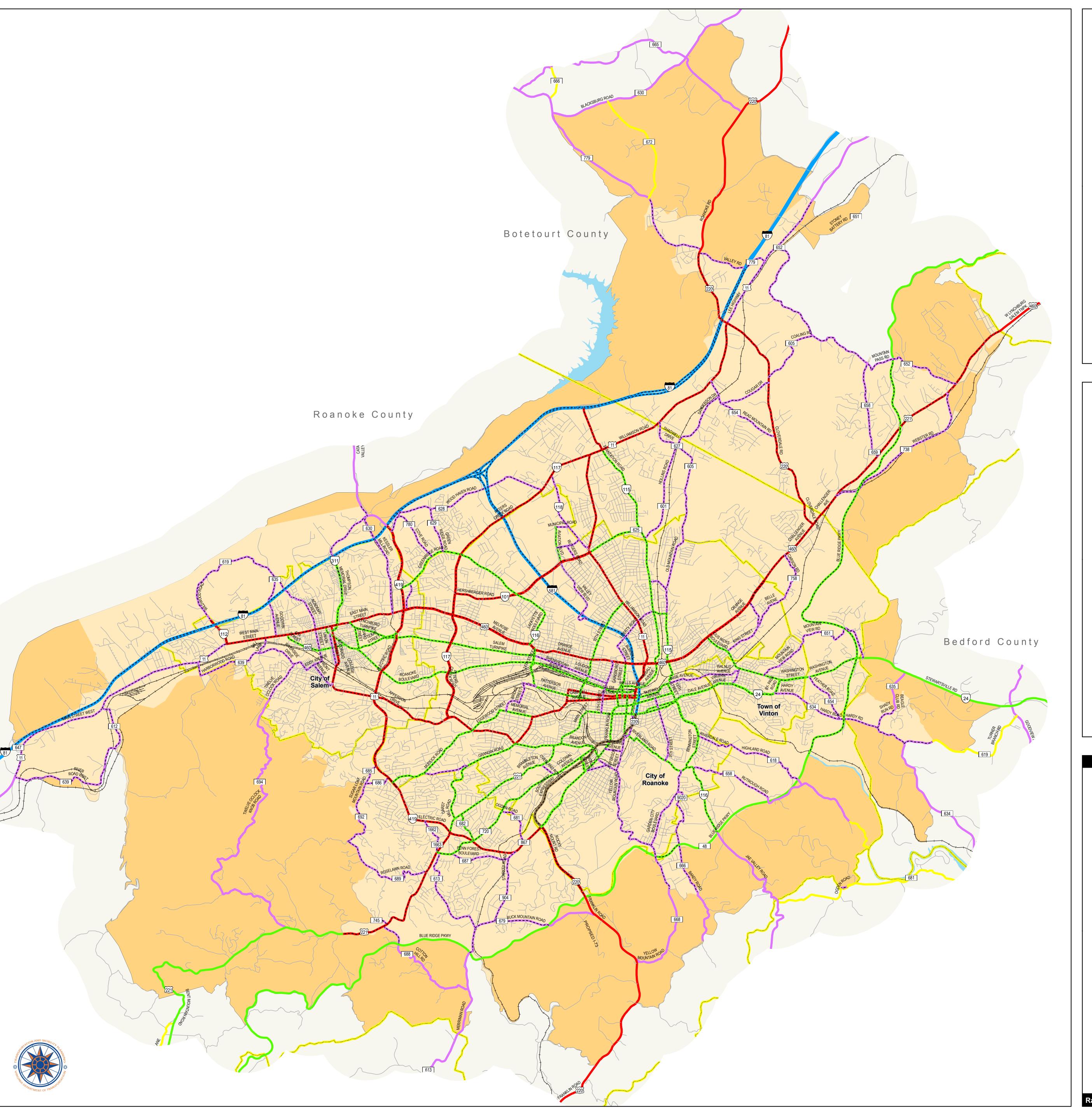
- All facilities not on one of the higher systems
- Serves primarily as direct access to abutting land
- Serves as access to the higher order systems
- Through traffic movement is deliberately discouraged

Source: http://www.virginiadot.org/projects/fxn_class/definitions.asp







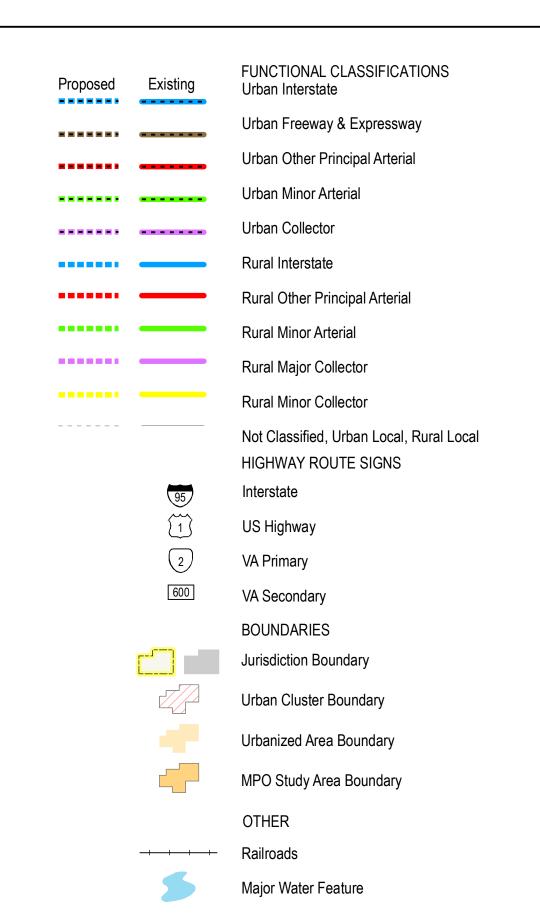


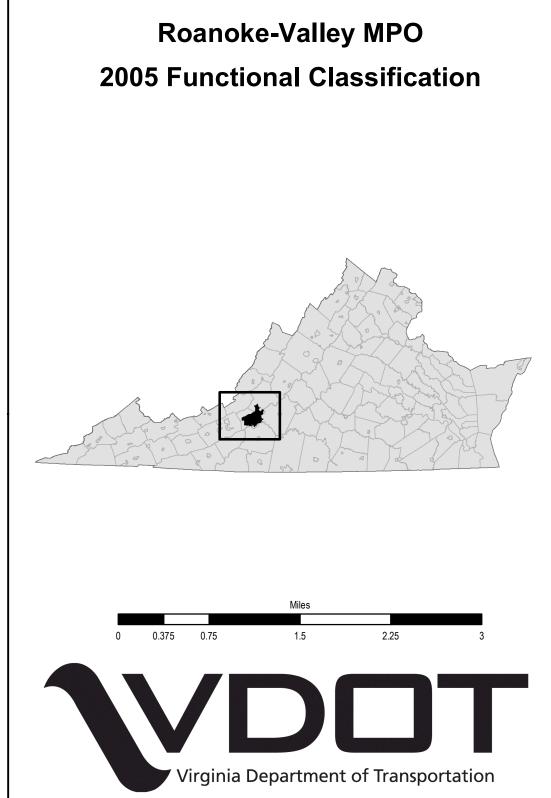
May 10, 1993
April 20, 2007
_

Jurisdiction Boundaries, Urban Cluster Boundaries, Urbanized Area Boundaries, and MPO Study Area Boundaries based on Census 2000 data. However, some boundary data has been modified, or smoothed, for transportation planning purposes. Urban Cluster Boundaries are only shown when outside of Urbanized Area Boundaries.

Request for information on the functional classification of roads on this map should be addressed to: Virginia Department of Transportation,
Transportation and Mobility Planning Division, State Transportation Planner,
1401 East Broad Street, Richmond VA 23219. 804-786-2985 (TTY users, call 711).

Copyright © 2006 by Commonwealth of Virginia, Department of Transportation, Transportation and Mobility Planning Division, All Rights Reserved.

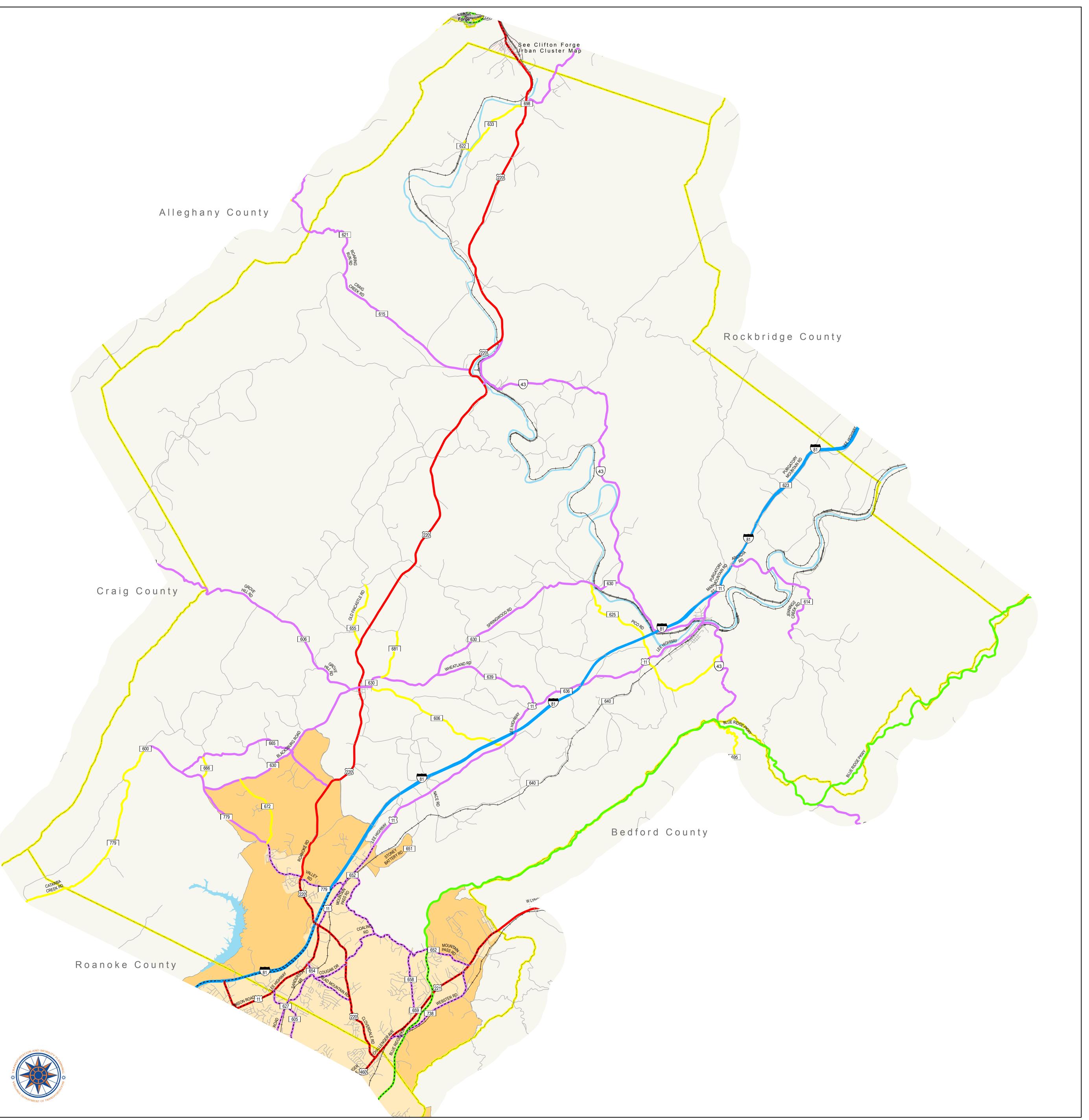




VIRGINIA HIGHWAY FUNCTIONAL CLASSIFICATION

Raonoke-Valley MPO

BOAN

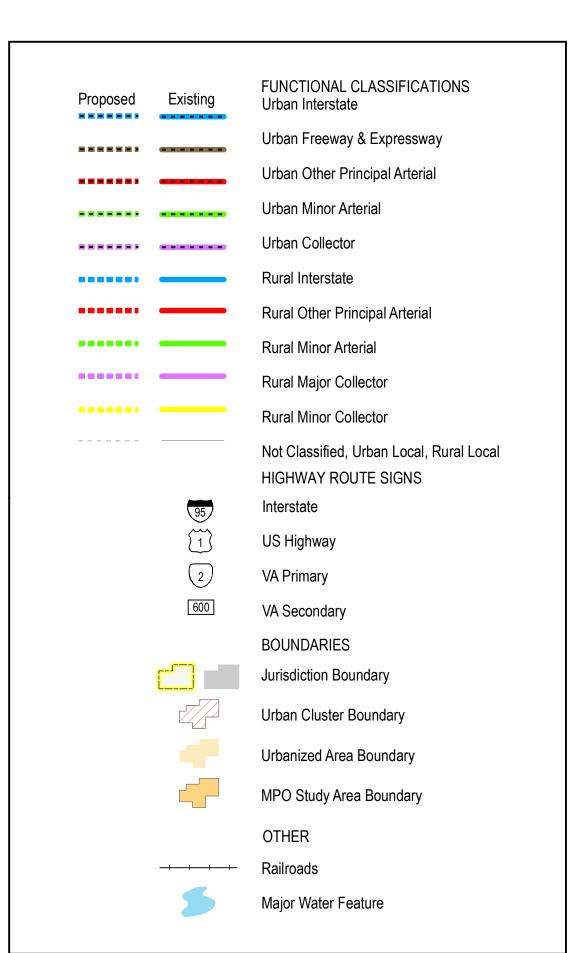


Functional Classification Actions	FHWA Approval Date
1995 Functional Classification	May 10, 1993
2005 Functional Classification	March 20, 2007

Jurisdiction Boundaries, Urban Cluster Boundaries, Urbanized Area Boundaries, and MPO Study Area Boundaries based on Census 2000 data. However, some boundary data has been modified, or smoothed, for transportation planning purposes. Urban Cluster Boundaries are only shown when outside of Urbanized Area Boundaries.

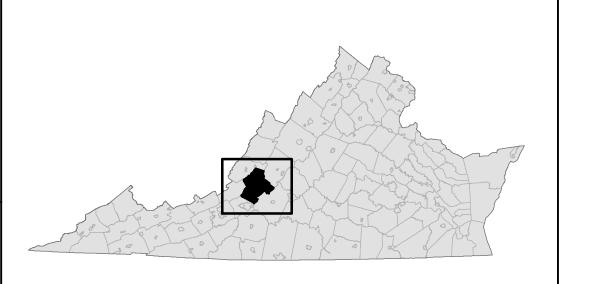
Request for information on the functional classification of roads on this map should be addressed to: Virginia Department of Transportation,
Transportation and Mobility Planning Division, State Transportation Planner,
1401 East Broad Street, Richmond VA 23219. 804-786-2985 (TTY users, call 711).

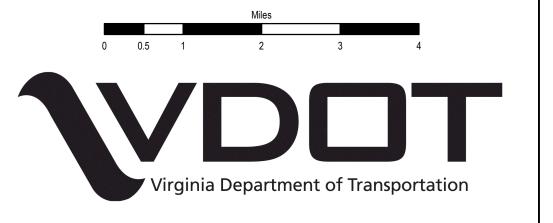
Copyright © 2006 by Commonwealth of Virginia, Department of Transportation, Transportation and Mobility Planning Division, All Rights Reserved.



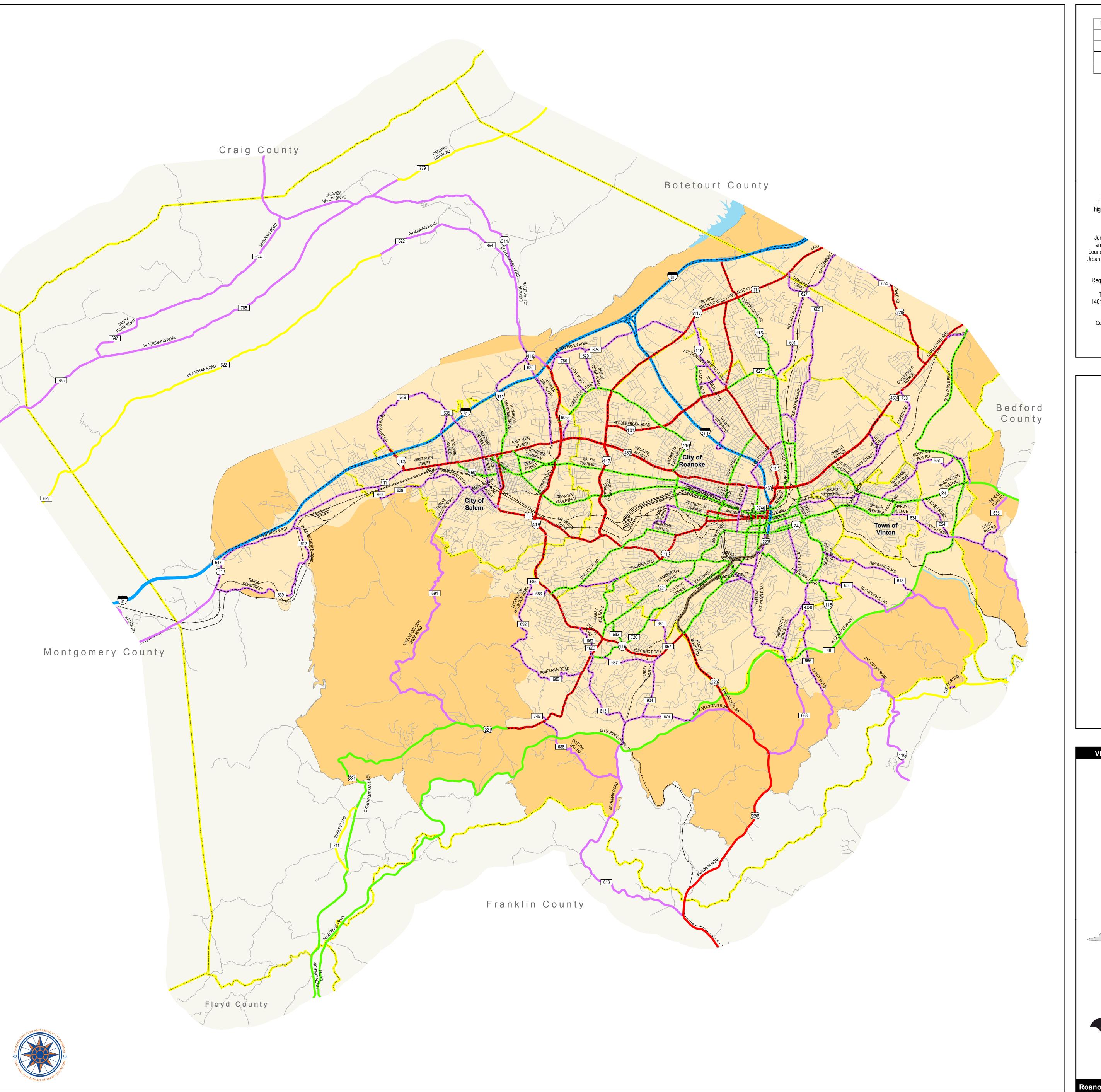


Botetourt County 2005 Functional Classification





Botetourt County



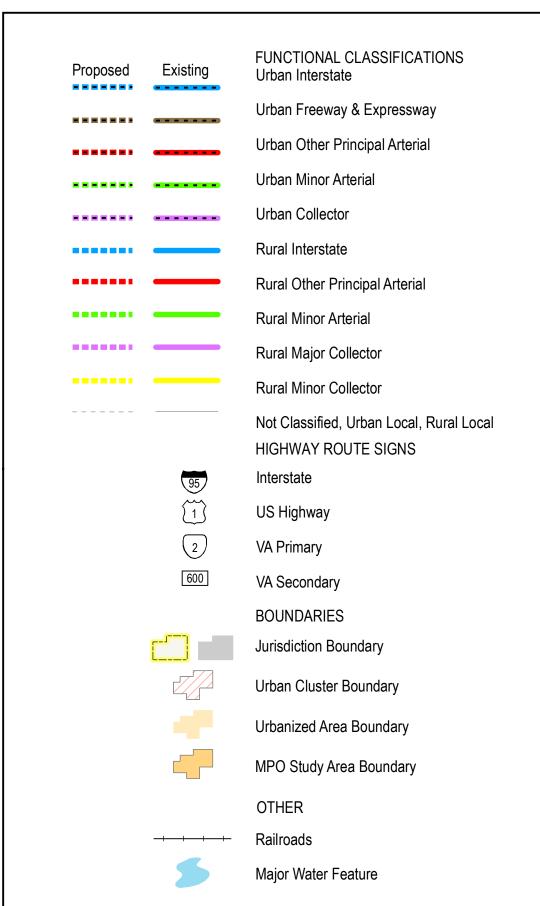
May 10, 1993
April 20, 2007
_

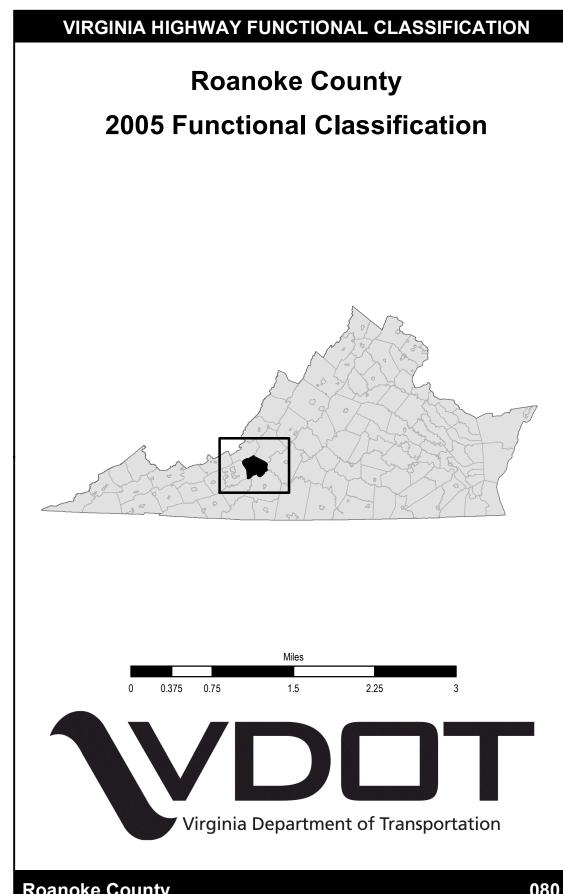
Jurisdiction Boundaries, Urban Cluster Boundaries, Urbanized Area Boundaries, and MPO Study Area Boundaries based on Census 2000 data. However, some boundary data has been modified, or smoothed, for transportation planning purposes.

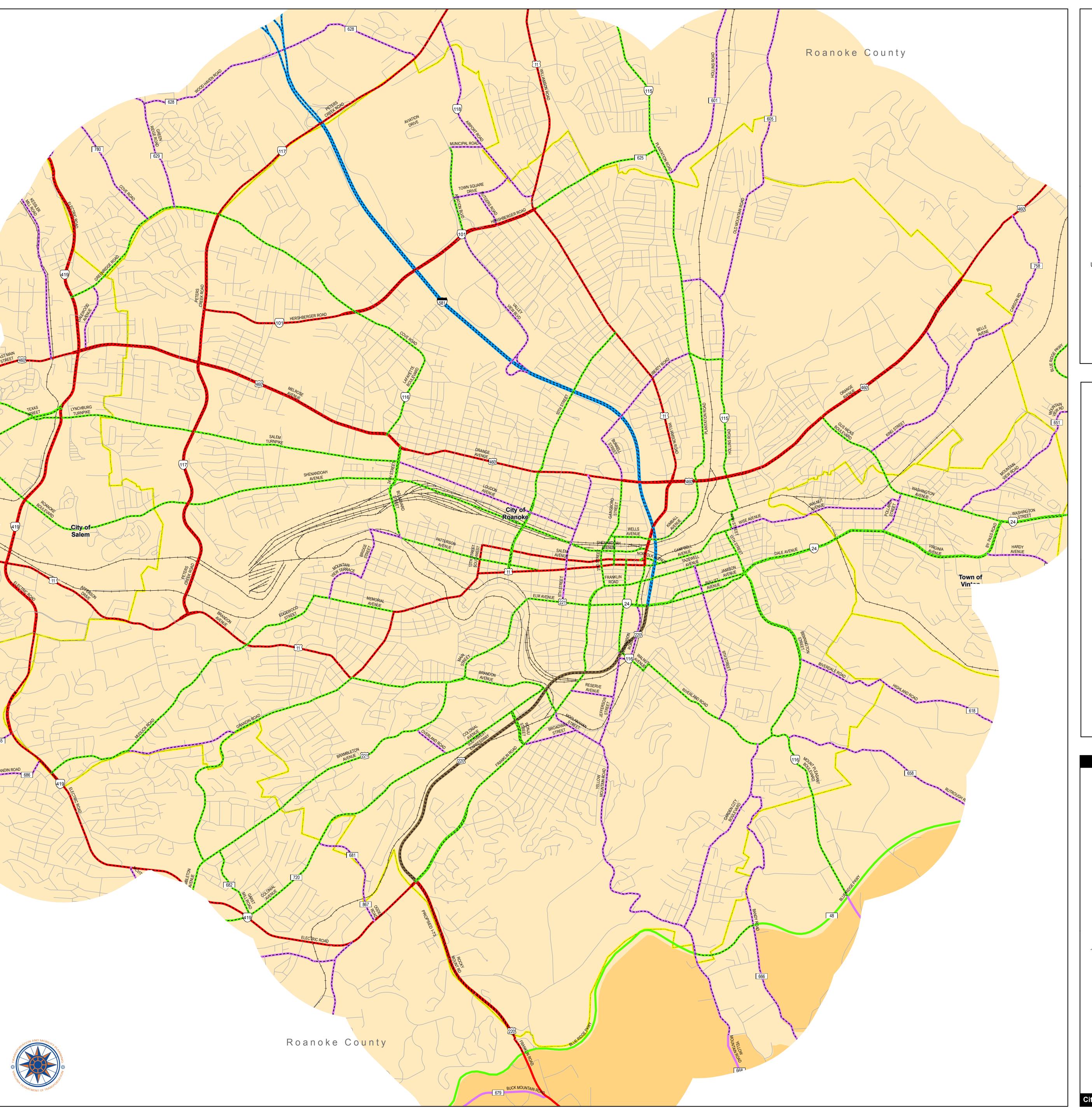
Urban Cluster Boundaries are only shown when outside of Urbanized Area Boundaries.

Request for information on the functional classification of roads on this map should be addressed to: Virginia Department of Transportation,
Transportation and Mobility Planning Division, State Transportation Planner,
1401 East Broad Street, Richmond VA 23219. 804-786-2985 (TTY users, call 711).

Copyright © 2006 by Commonwealth of Virginia, Department of Transportation, Transportation and Mobility Planning Division, All Rights Reserved.







Functional Classification ActionsFHWA Approval Date1995 Functional ClassificationMay 10, 19932005 Functional ClassificationApril 20, 2007

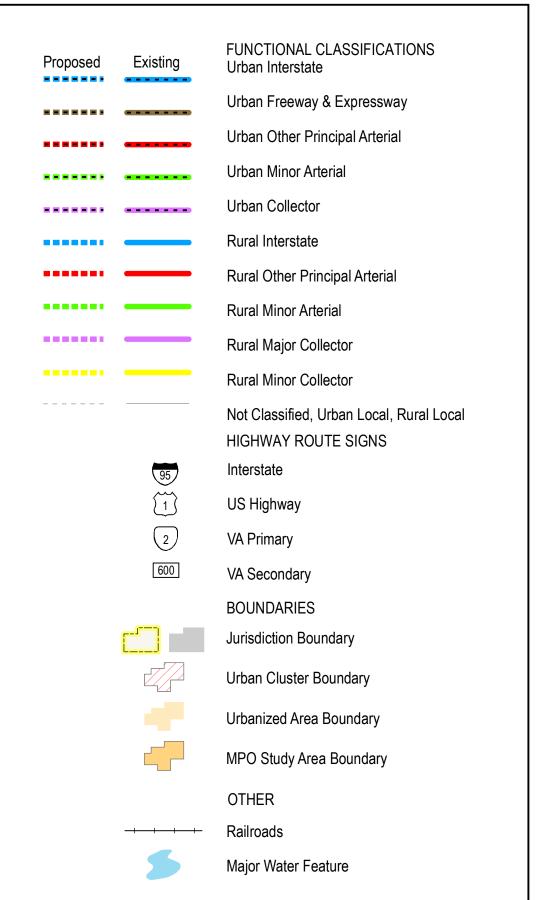
The accuracy or completeness of this map is not guaranteed or warranted.

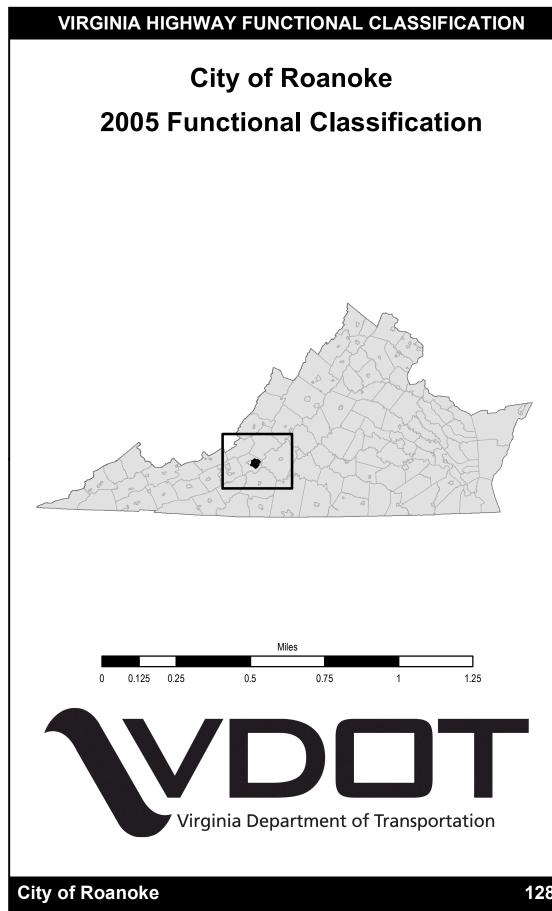
The purpose of this map is to illustrate the Commonwealth of Virginia's official highway functional classification system. Information and mileages stated on this map are relevant to the highway functional classification system only.

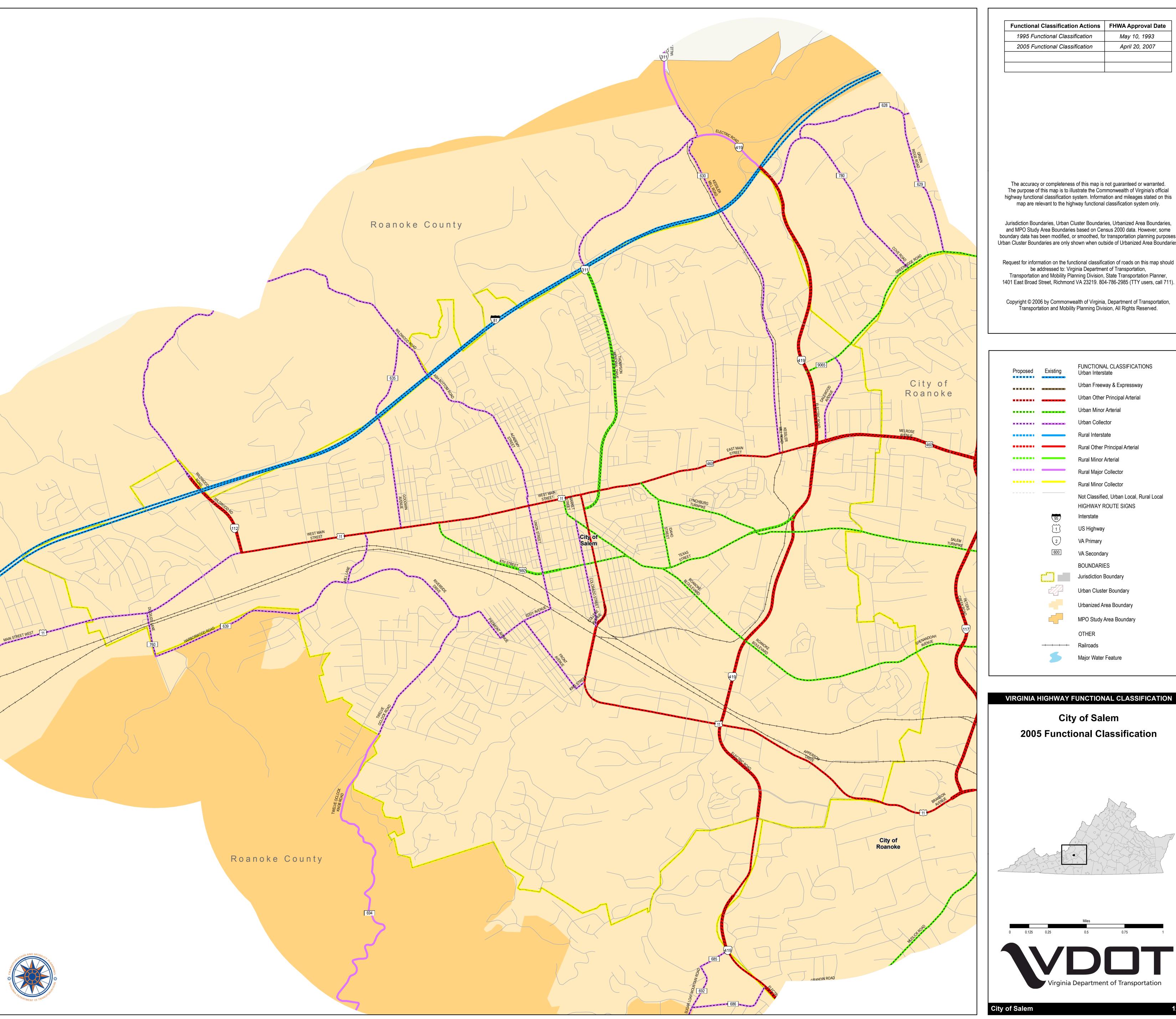
Jurisdiction Boundaries, Urban Cluster Boundaries, Urbanized Area Boundaries, and MPO Study Area Boundaries based on Census 2000 data. However, some boundary data has been modified, or smoothed, for transportation planning purposes. Urban Cluster Boundaries are only shown when outside of Urbanized Area Boundaries.

Request for information on the functional classification of roads on this map should be addressed to: Virginia Department of Transportation,
Transportation and Mobility Planning Division, State Transportation Planner,
1401 East Broad Street, Richmond VA 23219. 804-786-2985 (TTY users, call 711).

Copyright © 2006 by Commonwealth of Virginia, Department of Transportation, Transportation and Mobility Planning Division, All Rights Reserved.







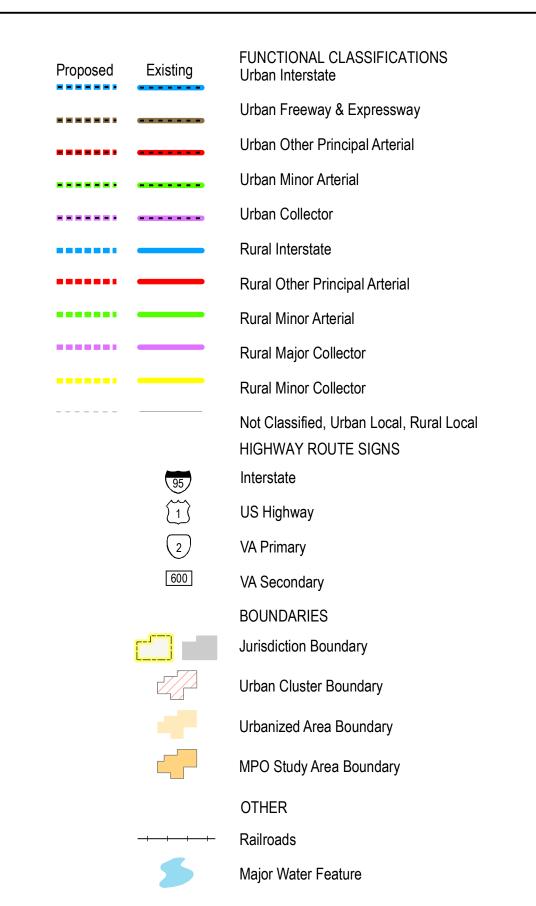
Functional Classification Actions	FHWA Approval Date
1995 Functional Classification	May 10, 1993
2005 Functional Classification	April 20, 2007

Jurisdiction Boundaries, Urban Cluster Boundaries, Urbanized Area Boundaries, and MPO Study Area Boundaries based on Census 2000 data. However, some boundary data has been modified, or smoothed, for transportation planning purposes.

Urban Cluster Boundaries are only shown when outside of Urbanized Area Boundaries.

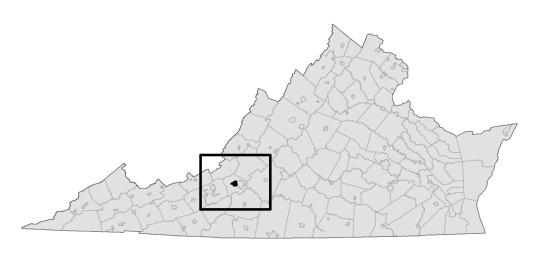
Request for information on the functional classification of roads on this map should be addressed to: Virginia Department of Transportation,
Transportation and Mobility Planning Division, State Transportation Planner,
1401 East Broad Street, Richmond VA 23219. 804-786-2985 (TTY users, call 711).

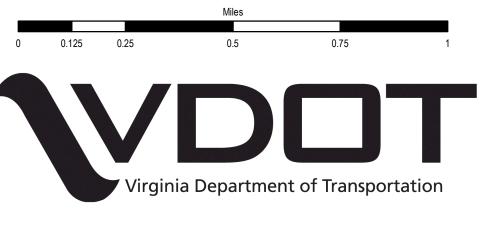
Copyright © 2006 by Commonwealth of Virginia, Department of Transportation, Transportation and Mobility Planning Division, All Rights Reserved.



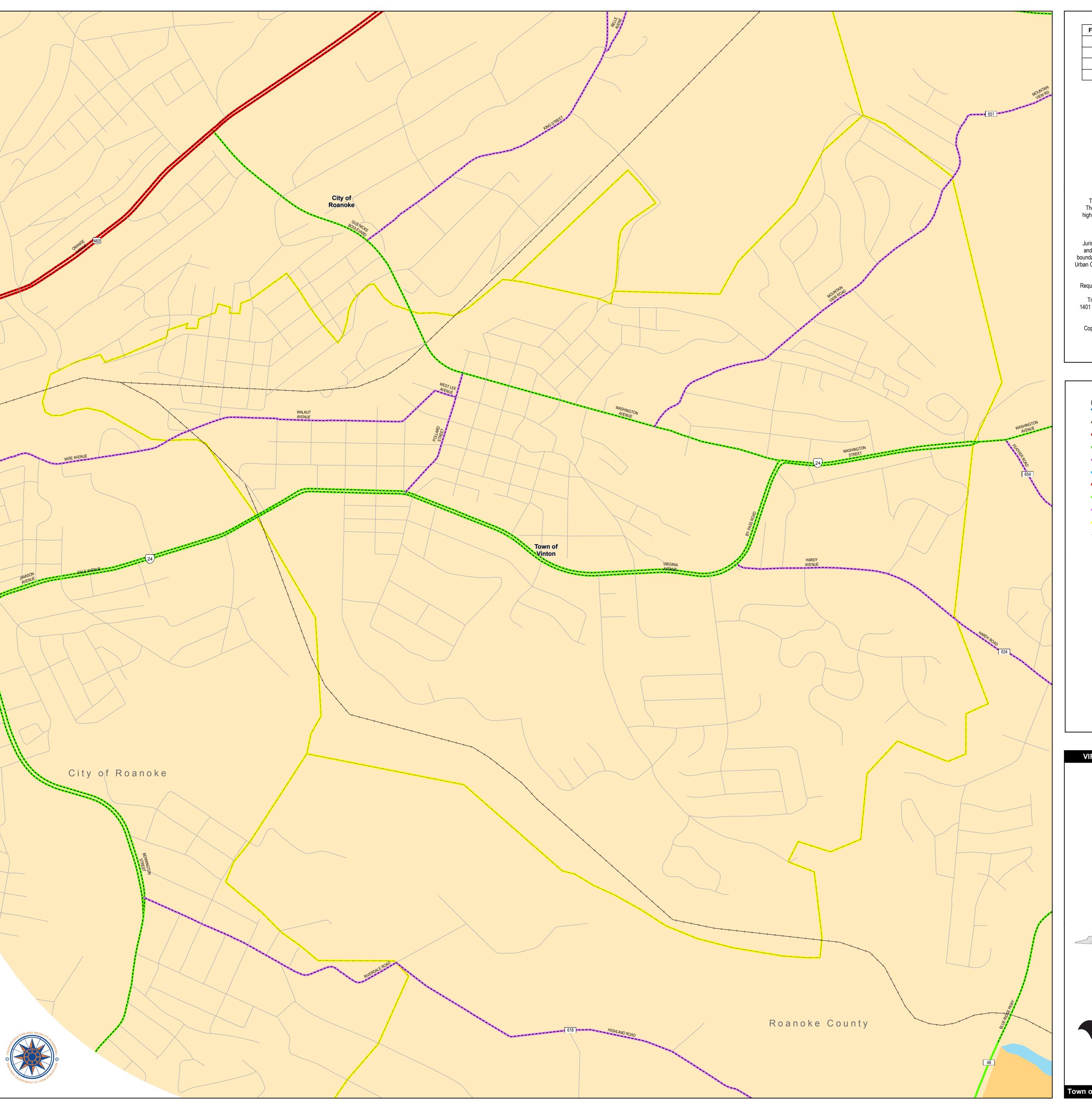


2005 Functional Classification





City of Salem



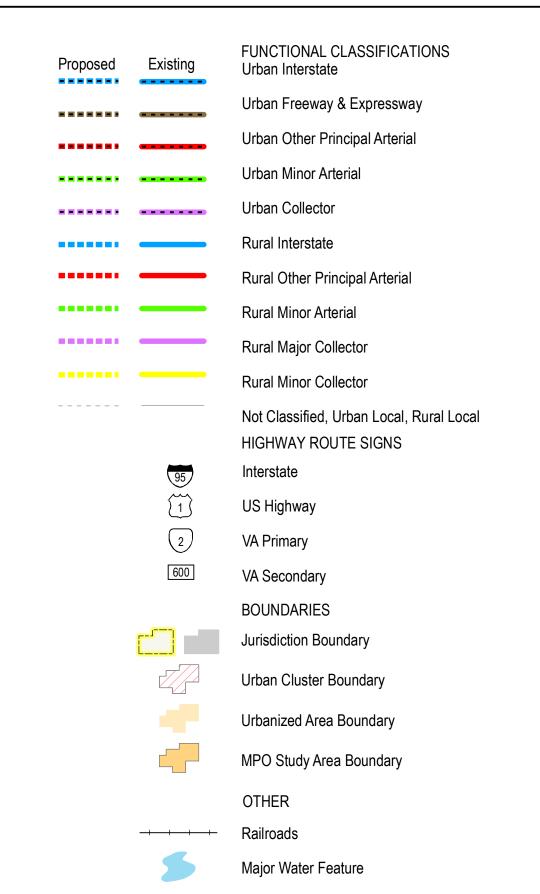
Functional Classification Actions FHWA Approval Date May 10, 1993 1995 Functional Classification 2005 Functional Classification April 20, 2007

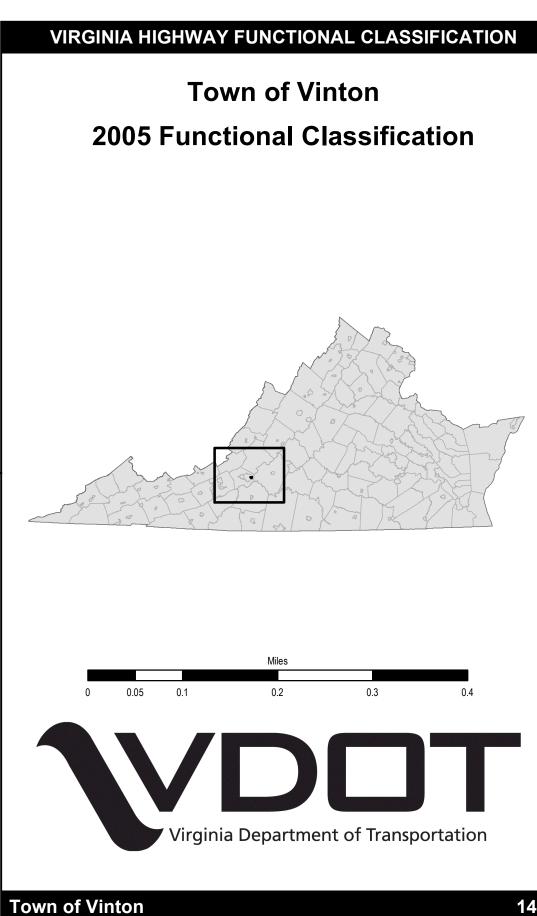
The accuracy or completeness of this map is not guaranteed or warranted. The purpose of this map is to illustrate the Commonwealth of Virginia's official highway functional classification system. Information and mileages stated on this map are relevant to the highway functional classification system only.

Jurisdiction Boundaries, Urban Cluster Boundaries, Urbanized Area Boundaries, and MPO Study Area Boundaries based on Census 2000 data. However, some boundary data has been modified, or smoothed, for transportation planning purposes. Urban Cluster Boundaries are only shown when outside of Urbanized Area Boundaries.

Request for information on the functional classification of roads on this map should be addressed to: Virginia Department of Transportation, Transportation and Mobility Planning Division, State Transportation Planner, 1401 East Broad Street, Richmond VA 23219. 804-786-2985 (TTY users, call 711).

Copyright © 2006 by Commonwealth of Virginia, Department of Transportation, Transportation and Mobility Planning Division, All Rights Reserved.





Town of Vinton