

(Official Name: Roanoke Valley Area Metropolitan Planning Organization)

# **UNIFIED PLANNING WORK PROGRAM**Fiscal Year 2023

(July 1, 2022 – June 30, 2023)

Approved April 28, 2022

Roanoke Valley Transportation Planning Organization (RVTPO) c/o Roanoke Valley-Alleghany Regional Commission 313 Luck Avenue, SW, P.O. Box 2569 Roanoke Virginia 24010 Ph: 540-343-4417, Fax: 540-343-4416 rvtpo.org

Prepared on behalf of the Roanoke Valley Transportation Planning Organization (RVTPO) by the staff of the Roanoke Valley-Alleghany Regional Commission through a cooperative process involving the cities of Roanoke and Salem, the counties of Botetourt, Bedford, Montgomery and Roanoke, the town of Vinton, the Greater Roanoke Transit Company, the Roanoke-Blacksburg Regional Airport Commission, the Virginia Department of Transportation, the Virginia Department of Rail and Public Transportation, the Federal Highway Administration, and the Federal Transit Administration.

The preparation of this program was financially aided through grants from the Federal Highway Administration, Federal Transit Administration, Virginia Department of Rail and Public Transportation and the Virginia Department of Transportation.

The RVTPO will strive to provide reasonable accommodations and services for persons who require special assistance to participate in its public involvement opportunities. Contact the Public Involvement and Community Outreach Coordinator at (540) 343-4417 for more information.

The RVTPO fully complies with Title VI of the Civil Rights Act of 1964 and related statutes and regulations in all programs and activities. For more information, or to obtain a Discrimination Complaint Form, see www.rvarc.org or call (540) 343-4417.



313 Luck Avenue, SW Roanoke, Virginia 24016 P: 540.343.4417 / F: 540.343.4416 rvtpo.org

The 28th day of April 2022

#### RESOLUTION

by the Policy Board of the Roanoke Valley Transportation Planning Organization Approving the <u>FY 2023 Unified Planning Work Program</u>

WHEREAS, the <u>FY 2023 Unified Planning Work Program</u> will serve as the basis for all federal Department of Transportation (DOT) funding participation and will be included in all requests for DOT planning funds within the Roanoke Valley TPO Service Area; and

WHEREAS, this Work Program details all transportation and transportation-related planning activities anticipated within the area during the coming fiscal year; and

WHEREAS, this Work Program has been reviewed by the RVTPO's Transportation Technical Committee:

**NOW THEREFORE BE IT RESOLVED** that the Policy Board of the Roanoke Valley Transportation Planning Organization does hereby approve the <u>FY 2023 Unified Planning Work Program</u>, as presented.

Billy W. Martin, Sr.

Kully W Martin Sa

Chair

# TABLE OF CONTENTS FY 2023 UNIFIED PLANNING WORK PROGRAM

Program Administration, Activities, and Budget

I.	INTRO	ODUCTION	1
II.	METR	ROPOLITAN PLANNING AREA	1
III.	RESP	ONSIBILITIES FOR TRANSPORTATION PLANNING	2
IV.	REGIO	ONAL AIR QUALITY CONSIDERATIONS	2
V.	FEDE	RAL PLANNING CONSIDERATIONS	3
VI.	FY 20	23 WORK PROGRAM TASKS AND BUDGET	7
1. 2.		PROGRAM SUPPORT & ADMINISTRATION	9
	2.02	Transportation Funding Pursuit and Programming1	1
	2.03	Congestion Management Process1	3
	2.04	Public Transportation Planning1	4
	2.05	Public/Stakeholder Involvement1	5
	2.06	Corridor/Area Planning1	7
	2.07	Bicycle and Pedestrian Planning1	8
	2.08	General Technical Assistance1	9
VII.	FY 20	23 RVTPO PROPOSED REVENUES AND EXPENDITURES BY FEDERAL, STATE	
ANI	D LOC	AL SOURCES (July 1, 2022 to June 30, 2023)2	0

i

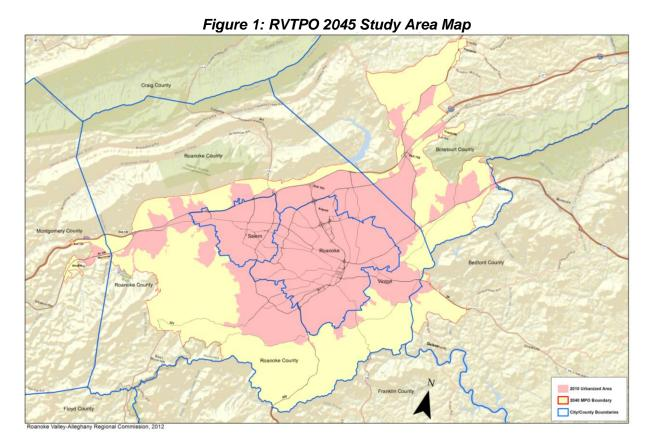
### I. INTRODUCTION

The Roanoke Valley Transportation Planning Organization (RVTPO) is the Metropolitan Planning Organization for the Roanoke urbanized area. The Unified Planning Work Program (UPWP) for transportation planning identifies all activities to be undertaken in the RVTPO study area for this fiscal year. The UPWP provides a mechanism for the coordination of transportation planning activities in the region and is required as a basis and condition for all federal funding assistance for transportation planning by the joint metropolitan planning regulations of the Federal Highway Administration (FHWA) and the Federal Transit Administration (FTA).

## II. METROPOLITAN PLANNING AREA

The RVTPO study area includes the parts of the Roanoke Valley region expected to be urbanized by the year 2045 including the Cities of Roanoke and Salem, the Towns of Fincastle, Troutville and Vinton, and portions of the Counties of Bedford, Botetourt, Montgomery and Roanoke. See Figure 1 for an illustration of the RVTPO study area. Based on the 2010 Census, the RVTPO 2045 study area population was 231,337 and encompasses a land area of 247 sq. miles.

On March 26, 2012 the US Census Bureau released the Urbanized Area Boundaries (UZAs) (see the following map) based on Census 2010 results. The RVTPO's Census 2010 UZA contains a population of 210,111, and the RVTPO was subsequently classified as a Transportation Management Area (TMA) MPO.



1 | Page

## III. RESPONSIBILITIES FOR TRANSPORTATION PLANNING

The Roanoke Valley Transportation Planning Organization (RVTPO) is the organization responsible for conducting the continuing, comprehensive, and coordinated (3-C) planning process for the Roanoke Valley area in accordance with requirements of Section 134 (Title 23 U.S.C.) of the Federal Highway Act of 1962, and Section 8 of the Federal Transit Act. The RVTPO – Doing Business As (DBA) name (official name: Roanoke Valley Area Metropolitan Planning Organization) is the official Metropolitan Planning Organization for the Roanoke Valley area, designated by the Governor of Virginia, under Section 134 of the Federal Aid Highway Act, and the joint metropolitan planning regulations of FHWA and FTA.

The decision-making body of the RVTPO is its Policy Board which consists of sixteen voting members. The voting membership of the Policy Board consists of the following representatives:

#### **Voting Membership on the RVTPO Policy Board**

	•	
Bedford County		1 representative
Botetourt County		2 representatives
Roanoke County		2 representatives
Montgomery County	•	1 representative
City of Roanoke		2 representatives
City of Salem		2 representatives
Town of Vinton		2 representatives
Greater Roanoke Tr	ansit Company	1 representative
Virginia Department	of Transportation	1 representative
Virginia Department	of Rail and Public Transportation	1 representative
Roanoke Blacksburg	g Regional Airport Commission	1 representative

More details about the Board's structure can be found online at rvarc.org. Staff of the Roanoke Valley-Alleghany Regional Commission perform the day-to-day operations of the RVTPO. The staff, in conjunction with RVTPO's member agencies, collect, analyze and evaluate demographic, land use, and transportation data to gain a better understanding of the transportation system requirements of the area. Staff members also prepare materials for use at Policy Board, Technical Committee as well as any sub-committee meetings.

Professional staff members participate in all RVTPO meetings, provide expertise as needed, and provide administration of the transportation planning program. In addition, staff members represent the agency at other meetings of importance to planning activities within the region.

# IV. REGIONAL AIR QUALITY CONSIDERATIONS

In October 2015, the Federal Environmental Protection Agency established the 8-hour Ozone standard at 70 parts per billion (ppb). Recent trends in ground level ozone for the Roanoke Valley indicate that RVTPO is in compliance with the October 2015 8-hour Ozone standard. According to the Virginia Department of Environmental Quality, the Roanoke design value for 2018-2020 is 58 ppb. The RVTPO's transportation planning and programming work will consider the desire to maintain the region's air quality standard compliance.

# V. FEDERAL PLANNING CONSIDERATIONS

The work tasks within this UPWP are reflective of issues and concerns from transportation agencies at the federal, state and local levels as well as transportation needs identified by the region's citizens. An overarching theme to the RVTPO's transportation work is the establishment and pursuit of performance targets, the use of performance measures to track progress towards meeting those targets, and a performance-driven outcome-based approach to transportation planning, programming and decision-making.

Specifically, the Federal Highway Administration (FHWA) and the Federal Transit Administration (FTA) have requested that eight priority areas of emphasis be incorporated into the work undertaken through the UPWP. They are summarized below.

#### 1) <u>Tackling the Climate Crisis – Transition to a Clean Energy, Resilient Future</u>

Ensure that our transportation plans and infrastructure investments help achieve the national greenhouse gas reduction goals of 50-52 percent below 2005 levels by 2030, and net-zero emissions by 2050, and increase resilience to extreme weather events and other disasters resulting from the increasing effects of climate change.

#### 2) Equity and Justice40 in Transportation Planning

Advance racial equity and support for underserved and disadvantaged communities, ensuring public involvement reflects various perspectives, concerns, and priorities. Executive Order 14008 and M-21-28 advance environmental justice by stating that 40 percent of Federal investments flow to disadvantaged communities.

**Equity** is defined in Executive Order 13985 means the consistent and systematic fair, just, and impartial treatment of all individuals, including individuals who belong to underserved communities that have been denied such treatment, such as Black, Latino, and Indigenous and Native American persons, Asian Americans and Pacific Islanders and other persons of color; members of religious minorities; lesbian, gay, bisexual, transgender, and queer (LGBTQ+) persons; persons with disabilities; persons who live in rural areas; and persons otherwise adversely affected by persistent poverty or inequality.

**Underserved communities** refers to populations sharing a particular characteristic, as well as geographic communities, that have been systematically denied a full opportunity to participate in aspects of economic, social, and civic life, as exemplified by the list in the preceding definition of "equity."

#### 3) Complete Streets

A complete street is safe, and feels safe, for everyone using the street. Arterial roadways in particular tend to be designed for vehicle movement rather than mobility for non-motorized users and often lack convenient and safe crossing opportunities. These roads should have safe pedestrian facilities, safe transit stops (if present), and safe crossing opportunities as necessary to access destinations thus making them "complete streets". Addressing bicycle safety along arterial roadways may be achieved by safe, comfortable facilities located on the roadway, adjacent to the road, or on a nearby parallel corridor. Prioritizing safety improvements and speed management on arterials are essential to creating complete travel networks for those without access to single-occupancy vehicles.

Interstate - Other Freeways and Expressways Other Principal Arterial Minor Arterial Major Collector Minor Collector

Figure 2: VDOT Functional Classification Map
As approved in 2014 and accessed on 1-7-22.

#### 4) Public Involvement

Early, effective, and continuous public involvement brings diverse viewpoints into the decision-making process. Utilizing Virtual Public Involvement (VPI) tools while ensuring continued public participation by individuals without access to computers and mobile devises are part of the overall public involvement approach.

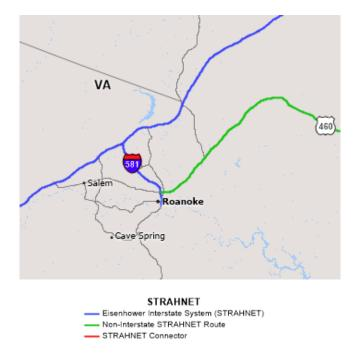
# 5) <u>Strategic Highway Network (STRAHNET)/U.S. Department of Defense (DOD)</u> Coordination

The STRAHNET system facilitates the country's national and civil defense needs. In the Roanoke Valley this system includes I-81, I-581 and U.S. 460 east of I-581. These facilities provide access to Department of Defense facilities outside the region and are essential to national security.

Figure 2: STRAHNET Map

Accessed on 2-15-22

Strategic Highway Network - STRAHNET - FHWA HEPGIS Maps (dot.gov)



#### 6) Federal Land Management Agency (FLMA) Coordination

Considering the needs related to access routes and other public roads and transportation services that connect to Federal lands and coordinating with the FLMA is done in the Roanoke Valley mainly as it relates to the Blue Ridge Parkway and the Appalachian Trail. The George Washington and Jefferson National Forest is also just north of the RVTPO area.

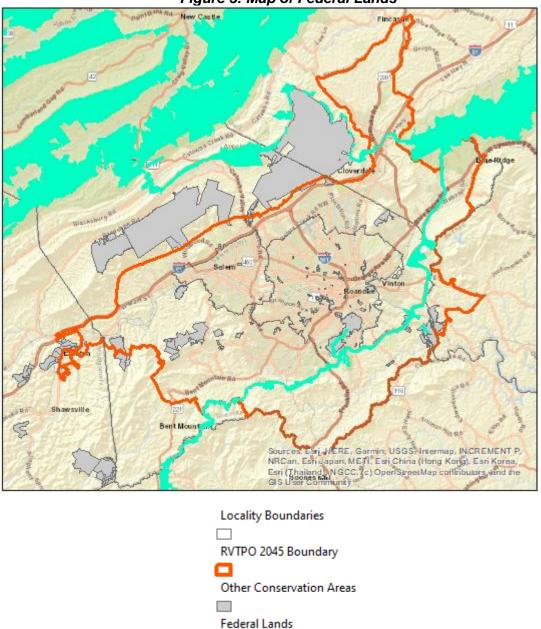


Figure 3: Map of Federal Lands

#### 7) Planning and Environment Linkages (PEL)

PEL is an approach to decision making that considers environmental, community, and economic goals early in the transportation planning process. Information, analysis, and products developed during planning inform the environmental review process of proposed investments and aim to serve the community's transportation needs more effectively while avoiding and minimizing the impacts on human and natural resources.

#### 8) Data in Transportation Planning

Data sharing between state, regional, and local levels across issues such as freight, bike and pedestrian planning, equity analyses, managing curb space, performance management, travel time reliability, connected and autonomous vehicles, mobility services, and safety.

On November 15, 2021, the Infrastructure Investment and Jobs Act (IIJA) was signed into law by President Joe Biden outlining federal priorities for transportation and providing more funding opportunities for the region over the next five years. Some new items from IIJA are the consideration of state and local housing patterns in the planning process, permitting the use of social media and other web tools to encourage public participation in planning, and requiring MPOs to consider the equitable and proportional representation of the population of the planning area when designating officials.

The Fixing America's Surface Transportation (FAST) Act emphasized the importance of the transportation planning process to address the following 10 planning factors:

- (1) Support the economic vitality of the metropolitan area, especially by enabling global competitiveness, productivity, and efficiency;
- (2) Increase the safety of the transportation system for motorized and non-motorized users;
- (3) Increase the security of the transportation system for motorized and non-motorized users;
- (4) Increase accessibility and mobility of people and freight;
- **(5)** Protect and enhance the environment, promote energy conservation, improve the quality of life, and promote consistency between transportation improvements and State and local planned growth and economic development patterns;
- **(6)** Enhance the integration and connectivity of the transportation system, across and between modes, for people and freight;
- (7) Promote efficient system management and operation;
- **(8)** Emphasize the preservation of the existing transportation system;
- (9) Improve the resiliency and reliability of the transportation system and reduce or mitigate stormwater impacts of surface transportation; and
- (10) Enhance travel and tourism

The work described in this UPWP addresses the PEAs and supports these planning factors.

# VI. FY 2023 WORK PROGRAM TASKS AND BUDGET

On April 15, 2020 the RVTPO went through its second official Federal Compliance Review which will be repeated every four years. Implementing the recommendations on improving the planning and programming process will continue this fiscal year. In the 2020 review, it was noted that the RVTPO should focus on a performance- and process-oriented approach when developing plans and programs. This will continue be an overarching focus of the RVTPO's work in the coming fiscal year. Unless otherwise stated, the tasks listed in the following sections will be performed/led by RVARC staff.

#### 1. PROGRAM SUPPORT & ADMINISTRATION

This task covers three main areas:

#### a) General Administration & Operations

This task includes ongoing activities that ensure proper management and operation of a continuing, comprehensive, and coordinated (3-C) planning process as described in the Planning Agreement on Performance Based Metropolitan Transportation Planning Responsibilities for the Roanoke Valley Region. The primary objectives of this task are (1) to implement the UPWP throughout the fiscal year and provide all required administrative functions including all accounting functions, personnel administration, office management, financial reporting, contract administration, and purchase and upkeep of necessary office equipment; and (2) to support the activities of the RVTPO through the preparation of reports, presentations, agendas, minutes and mailings for all Policy Board, Technical Committee, and related meetings, as well as attendance at those meetings. Attendance at staff meetings, stakeholder coordination meetings, and timekeeping are included in this task as well.

#### b) Training and Staff Development

To meet the demands of an ever-changing region, and those of new and updated federal transportation regulations/guidelines, it is important to educate and maintain a staff and board/committee members that can respond to these challenges. This task will help insure that by providing on-going training and development of staff and RVTPO Policy Board members.

#### c) Work Program Management

To meet the requirements of 23 CFR Part 420 and 23 CFR Part 450, the RVTPO, in cooperation with the Virginia Department of Transportation, the Virginia Department of Rail and Public Transportation, and the Greater Roanoke Transit Company, is responsible for the development of a Unified Planning Work Program (UPWP). This UPWP describes all regional transportation planning activities anticipated in the Roanoke Valley area in the next fiscal year that will utilize federal funding. The UPWP also identifies state and local matching dollars for these federal planning programs.

This task provides for management of the UPWP and monitoring progress on identified activities. If during this fiscal year, an amendment to the UPWP is deemed necessary, due to changes in planning priorities and/or the inclusion of new planning efforts, staff will identify and detail such amendments for consideration by the RVTPO Policy Board.

This task also provides for the development of a UPWP for the next fiscal year. The document will consider and, where possible, incorporate suggestions from federal funding agencies, state transportation agencies, transit operating agencies, and local governments participating in the RVTPO. The approved UPWP will be distributed to the Policy Board and made available to the public on the RVARC website (rvarc.org).

#### **Products and Schedule:**

- UPWP for FY 2024 (Spring 2023)
- Maintenance/amendments to the FY 2023 UPWP (as needed)
- Monitoring of FY 2023 UPWP budget and progress on activities (ongoing)
- Efficient office operation, accurate financial information, preparation of quarterly reports, preparation of information in support of RVTPO activities. (ongoing)
- Well-trained and informed staff and Policy Board members. (as needed)

Lead: RVARC staff

**Estimated Budget:** \$118,386 (\$90,585 PL and \$27,801 FTA/5303) (included for planning purposes only; not intended to be restrictive).

#### 2. PROGRAM ACTIVITIES

#### 2.01 Regional Transportation Planning

The following regional transportation planning activities are responsible for demonstrating federal compliance for the long-range metropolitan transportation planning process.

**Objective and Description:** Regional transportation planning enables local stakeholders to think beyond traditional borders and adopt a coordinated approach to addressing current transportation needs and planning for the future mobility of people and freight. Every five years, the RVTPO updates the Roanoke Valley's Transportation Plan. The current plan was approved in September 2017, and the update process has been underway and will be completed this fiscal year.

In 2022, the RVTPO began developing a new performance-based planning and programming process with grant assistance from the Virginia Office of Intermodal Planning and Investment. Given the timing of the region's transportation plan update, the new process has been implemented concurrent with the plan update which will be completed in FY23.

Staff will refine the performance management approach to transportation planning and programming upon completion of the plan and engage federal or other assistance to meet the recommendations outlined in the 2020 Federal Certification Review. Performance-based planning and programming includes using transportation performance measures, setting targets, reporting performance, and programming transportation investments directed toward the achievement of transportation system performance outcomes.

The overall approach to planning in the Roanoke Valley will be performance-driven and outcome-based that considers all modes, ages, and abilities in the development of its multimodal transportation system. This item covers the activities related to development, maintenance, and implementation of the region's transportation plan and includes, but is not limited to, the following activities:

#### **New Activities:**

- Staff will conduct an analysis of the US Census 2020 results and any impacts on the RVTPO region.
- In FY22, the Regional Commission applied for a DRPT grant to conduct a Regional Travel Survey in FY23. If selected for the grant, a consultant would be hired to conduct the survey for the RVARC and RVTPO regions. This information will be considered in the next travel demand model update.

#### **Ongoing Activities:**

 Roanoke Valley Transportation Plan: Staff will continue working with the Cambridge Systematics consultant team to complete the 2045 update to the Roanoke Valley Transportation Plan. Specific tasks will include developing content based on considerations of transportation needs, the region's transportation goals, objectives, and performance measures; an evaluation of solutions/strategies to address those needs; prioritizing strategies and investments to pursue; utilizing the new travel demand model with VDOT staff to demonstrate the impacts of no build and future build scenarios; publishing a draft document for public comment and a final version for use on the RVARC webpage. Staff will utilize the new PBPP process to continue work on

- Roanoke Valley Performance-Based Transportation Planning Process: Staff will continue working with the VA Office of Intermodal Planning and Investment's GAP consultant team to complete development and documentation of the RVTPO's performance-based planning process.
- Roanoke Valley Transportation Plan Adjustments/Amendments: Staff will work with stakeholders to continuously assess progress on addressing transportation needs and administratively modify or amend the plan as needed.
- Federal Transportation Performance Measures Integration: Federal guidance concerning the integration of specific performance measures in long-range transportation planning processes will continue. This item is intended to address any necessary work to integrate federally required and federally recommended performance measures and performance measures targets into the region's performance-based transportation planning process and transportation plan. This item will continue assessing and compiling the data needs required for the performance-based approach to long-range planning.
- Air Quality and Environmental Analysis and Planning: As noted previously, the Federal EPA revised the nationwide 8-hour Ozone Standard, in early October 2015, to 70 parts per billion (ppb) based on a 3-year average, and the RVTPO is in compliance with the October 2015 standard. RVTPO staff will monitor announcements and news concerning both fine particulate PM2.5 and Greenhouse Gases (GHGs) in case the federal government requires transportation planning process compliance for those two classes of pollutants in addition to ground level Ozone. This item is intended for any applicable air-quality or environmental analysis and planning that may be required by the federal EPA. Currently RVTPO is in an Ozone Early Action Compact Early Action Plan area and is not subject to conformity analysis.
- *Travel Demand Model:* This item provides staff time and resources to learn about scenario planning and apply the newly developed 2045 travel demand model to planning situations and scenarios and continue coordination with VDOT modelers to develop/refine the transportation plan including any desired scenario analysis.
- **Coordination with Other Plans:** In particular, ensure that metropolitan transportation planning is coordinated with the VTrans statewide transportation plan, the RVARC's rural long-range transportation plan, any other related long-range transportation plans, and furthers the vision presented in the Livable Roanoke Valley plan.
- Other Technical Work: Any other technical plan and process work; such work may involve consultant assistance.

#### Products and Schedule:

- Roanoke Valley Transportation Plan 2045 with consultant assistance (Fall 2022)
- New Performance-Based Planning Process led by consultant (Summer 2022)
- Roanoke Valley Transportation amendments and adjustments (Summer 2023 and/or as needed)
- Coordination with VTrans, VDOT'S Rural Long-Range Transportation Planning Process, Livable Roanoke Valley plan implementation and other long-range plans (ongoing)
- Travel Demand Model application (ongoing)

- Monitoring of Ozone and PM 2.5 trends with regards to continued air quality compliance; Monitoring of federal and state policies concerning Greenhouse Gas (GHG) and their possible impact on the RVTPO planning process; Public outreach and maintenance of air quality action day communications lists (as needed).
- Other metropolitan transportation planning technical work as required (ongoing)

This item supports the federal planning factors to the extent possible given time, financial and other constraints as well as all Planning Emphasis Areas (PEAs).

Lead: RVARC staff

**Support:** Planning support from consultants

**Estimated Budget:** \$251,579 (\$176,097 PL and \$75,482 FTA/5303) plus \$99,940 from the VA Office of Intermodal Planning and Investment GAP-TA grant initiated in FY22 (included for planning purposes only; not intended to be restrictive).

#### 2.02 <u>Transportation Funding Pursuit and Programming</u>

**Objective and Description:** The RVTPO engages in pursuing various transportation funding opportunities, manages the process by which certain federal programs allocate funding in the RVTPO region, and approves the use of federal funds for priority transportation investments.

As required by federal planning and programming regulations, the Transportation Improvement Program (TIP) for the Roanoke Valley area is a four-year program of highway, transit, bicycle, and pedestrian projects receiving federal funds. State and locally funded projects may also be included in the TIP to assess progress towards achievement of regional goals and performance measures. The TIP is updated every three years, with major amendments in intervening years, as needed, and must be approved by the RVTPO Policy Board and the Governor of Virginia. The TIP is required as a condition for all federal funding assistance for transportation improvements within the RVTPO area.

The RVTPO administers the allocation of Roanoke Valley formula funds for a few federal programs. The RVTPO's federal apportionment of Surface Transportation Block Grant (STBG) Program: Roanoke Valley Urbanized Area Suballocation Funding, referred to previously as the Regional Surface Transportation Program (RSTP), is a category of funding that is determined by the RVTPO Policy Board through a process described in a document titled the "STBG Project Development and Selection Procedures". The Transportation Alternatives Set-Aside (TA) is a smaller category of funding for which the RVTPO Policy Board will select projects within the RVTPO Study Area Boundary. The Roanoke Valley also receives FTA 5310 funds (transportation for the elderly and people with disabilities). Although DRPT manages these funds for the RVTPO, staff are involved with the coordination of projects and monitors the use of these funds as they are approved by the RVTPO Policy Board and programmed in the TIP.

SMART SCALE is Virginia's prioritization process for selecting and investing in transportation projects; applications are due every even year. MERIT is DRPT's public transportation grants program and applications are accepted yearly.

This task item primarily involves work related with the above-mentioned items and any work involving grants or the programming of funds; some activities covered in this task may include but are not limited to:

#### **New Activities:**

- Administration of STBG Round 5 adjustment year.
- Development of TA procedures including a process for updating stakeholders on the progress of investments and reallocating unused funds from completed TA projects.
- SMART SCALE Round 5 applications will be accepted in August 2022 and preliminary results provided in January 2023.
- Development of the RVTPO Transportation Improvement Program FY24-27 including more information about the region's projects in a public-friendly format.

#### **Ongoing Activities:**

- Continue to approve new performance measure targets and update existing targets as required by the federal government. As data is available, staff will generate a Performance Measures Report for the RVTPO region.
- Continue work to prepare for the next round of SMART SCALE applications, facilitate the RVTPO's selection of projects for SMART SCALE funding pursuit, and monitor new developments with the SMART SCALE process.
- Administer the RVTPO's STBG program per the approved policies and procedures; update the program's policies and procedures as needed; monitor the status of STBG projects.
- Manage the RVTPO's TA and FTA 5310 funding programs in coordination with the respective state agency.
- Amendments and/or Adjustments to the current TIP or specific STBG/TA funding program allocations.
- Coordination with OIPI, VDOT and VDRPT on TIP, STIP, SMARTSCALE, Six-Year Improvement Program (SYIP) details, procedures and updates, and performance measures. Such coordination will involve participation in and travel to statewide meetings related to these and similar topics.
- Coordination with FTA, Valley Metro (GRTC) and RADAR (UHSTS) on transit-related funding and programming with regards to the SYIP, TIP, and formula grant programs.
- Coordination with VDOT, VDRPT, Valley Metro and RADAR on the publication of the Annual Obligations Report.
- Coordination with the Virginia Association of MPOs on programming-related items including the VAMPO TIP Preparation Guidance.
- Investigate grant opportunities as they arise.
- Provide assistance with grant funding applications, as requested.

#### Products and Schedule:

- FY24-27 TIP (Spring 2023)
- TIP amendments/adjustments (ongoing as needed)
- Annual listing of projects with federal obligations (Winter 2022/2023)
- Adjustments to STBG, TA funding plans (ongoing as needed)
- Current STBG project updates (Fall 2022 Winter 2023)
- STBG Financial Plan update (Fall 2022 Spring 2023)
- Update STBG Project Development and Selection Procedures (ongoing as needed)
- Development of TA Program Procedures (Summer Winter 2022)
- SMART SCALE project applications (Summer 2022)

- Up-to-date website with related information, data collection and analysis of performance measures, and staff-administered public involvement process for products requiring input (ongoing)
- Staff participation in meetings on the above-mentioned and related topics (ongoing)
- Additional products may include grant applications for transportation funding, funding analysis, new performance measures data development, and others (ongoing)

This item is focused on programming funds and it supports all planning factors to the extent that programming funds are available in a given 4-year time horizon as well as PEAs 1, 2, 3, and 4.

Lead: RVARC staff

**Estimated Budget:** \$116,900 (\$80,481 PL and \$36,419 FTA/5303) (included for planning purposes only; not intended to be restrictive).

#### 2.03 Congestion Management Process

**Objective and Description:** The most recent Congestion Management Process (CMP) was approved in October 2020 and an implementation progress report done in March 2022. This section provides for development and implementation of the CMP as well as amendments, adjustments, or updates of the process to incorporate new data or findings.

This task item primarily involves work related with the activities outlined in the CMP document; some activities covered in this task may include but are not limited to:

#### **Ongoing Activities:**

• CMP Implementation: Staff will continue implementing regional CMP objectives/strategies, monitoring system performance measures, collecting data, and analyzing congestion, coordinating congestion management with other agencies, as well as integrating new data sources and data analysis into the CMP planning process. This work will support the Performance-Based Planning and Programming (PBPP) framework and may be used as input to the region's Transportation Plan through the transportation planning process and programming of projects in the Transportation Improvement Program.

#### **Products and Schedule:**

• Ongoing CMP data monitoring, regional congestion analysis, implementation and evaluation of congestion management strategies, and reporting on progress.

This item supports planning factors #1-Economic Vitality, #4-Accessibility and Mobility #5-Quality of Life, Environment and Energy Conservation, #7-Efficient System, #9-Reliability and Reducing Stormwater Impacts, #10-Enhancing Travel and Tourism, and PEAs 1, 2, 4, 5 and 8.

Lead: RVARC staff

**Estimated Budget:** \$24,217 (\$17,678 PL and \$6,539 FTA/5303) (included for planning purposes only; not intended to be restrictive).

#### 2.04 Public Transportation Planning

**Objective and Description:** The Greater Roanoke Transit Company (Valley Metro) is the Roanoke Valley designated recipient and provider of fixed-route transit. Unified Human Services Transportation Systems, Inc. (RADAR) provides paratransit services in the Roanoke Valley under contract to Valley Metro (STAR service). Via is a new transit operator in the Roanoke Valley for Roanoke County (CORTRAN service) as of January 2021. Botetourt County also provides transit services to its senior and disabled populations. Other organizations such as enCircle and Local Office on Aging provide transportation services to their clients and federal funding has been used to support their programs.

This item aims to provide public transportation planning assistance and support the Roanoke Valley's planning efforts for transit service enhancements. At a minimum this item will include:

#### **New Activities:**

- National Transit Database (NTD) On-Board Survey Support: Valley Metro will
  perform its triennial NTD on-board survey during FY23. Staff will provide support to
  Valley Metro who will be taking the lead on this effort. Staff will conduct on-board bus
  surveys and provide other assistance on the NTD survey as needed.
- Coordinated Human Services Mobility Plan (CHSMP): The VA Department of Rail and Public Transportation is updating the CHSMP which includes the Roanoke Valley in FY22-23. Staff will participate in meetings, review materials, and provide input as needed.
- Transportation Demand Management (TDM) Strategic Plan: Staff will begin development of a transportation demand management strategic plan as required by DRPT for Transportation Demand Management Programs. This effort is expected to occur in FY23 and FY24. RideSolutions is the region's TDM program, staffed by the Regional Commission.

#### **Ongoing Activities:**

- *Transit Strategic Plans (TSP):* Staff will provide any needed assistance or coordination with Valley Metro in the lead.
- Implementation of Roanoke Valley Transit Vision Plan (TVP): Continuing implementation activities include supporting localities and transit agencies with any examinations of existing transit services, current funding sources and implementation of the plan's recommendations as well as continuing to engage stakeholders to implement the future vision for the region's transit services. Activities may also include transit route analysis for modified or expanded transit services, changes in the route schedule, or other assistance needed to implement the TVP recommendations.
- Regional Transit Development Plans (TDPs): In FY19, Valley Metro and RADAR completed their six-year Transit Development Plans (TDP). Yearly updates are also required for the TDPs. Valley Metro is transitioning from the current TDP to a TSP to be developed as mentioned previously. Staff will support Valley Metro and RADAR to implement the recommendations of their TDPs.
- Human Services-Public Transit Coordinated Transportation Planning: Staff will
  provide assistance with coordinating human services transportation and will participate
  in related regional coordination meetings.
- Passenger Rail and Public Transit Coordination: Staff will support the ongoing effort
  to plan improvements for transfers between public transit and rail as well as expansions
  of passenger rail services.

- Maintenance and Development of Transit-related GIS shapefiles and maps: Staff will develop new or update existing transit-related GIS shapefiles and regional planning maps as modifications are made to the regional transit network.
- General Transit Planning: As needed, staff will incorporate transit components into
  other studies and plans identified in this Work Program and support any coordination of
  urban transit service planning with the rural area or other intercity transit services.

#### Products and Schedule:

- NTD on-board survey (Summer 2022 Summer 2023)
- TDM Strategic Plan (Summer 2022 Summer 2024)
- Planning for the initiation of pilot vanpool service(s) (as needed)
- Transit service analysis, studies, mapping, etc. as needed (ongoing)
- Maintenance of GIS databases and mapping (ongoing)

This item supports all of the federal planning factors and PEAs 1, 2, 3, 4, 6, 7, and 8.

Lead: RVARC staff

Support: RVARC may seek consultant assistance via DRPT for the TDM Strategic Plan.

**Estimated Budget:** \$22,362 (\$0 PL and \$22,362 FTA/5303) (included for planning purposes only; not intended to be restrictive).

#### 2.05 Public/Stakeholder Involvement

**Objective and Description:** Public participation, stakeholder coordination and outreach including the consideration of Environmental Justice are key elements of the RVTPO's planning efforts. Activities will include but are not limited to the following activities:

#### **Ongoing Activities:**

- Federal Planning Certification Review Recommendations Implementation: Due to the urbanized area's population being above 200,000, the Roanoke Valley is designated a Transportation Management Area (TMA). Every four years the Federal Highway Administration, Federal Transit Administration, and the State conduct a review of the RVTPO's adherence to good transportation planning practices for metropolitan planning organizations as outlined in the federal code. The most recent Certification Review took place in April 2020. Staff will continue to review and follow-up on the federal recommendations to improve the transportation planning and programming process in the Roanoke Valley.
- *Title VI:* Staff updated the Title VI Implementation Plan in FY20 and has since addressed non-compliance issues. Staff will continue to implement the activities identified in the plan to ensure compliance with Title VI and related authorities.
- Public Participation: As described in the 2018 Public Participation Plan (PPP), staff will continue to seek "early and continuous" public input and provide "ample opportunity for public comment" on development of the region's Transportation Plan, the Transportation Improvement Program, the Public Participation Plan, related amendments and other key decision points. The work conducted for this task will support these products described in the related UPWP tasks. The PPP was last updated in FY21, and as noted in the PPP, staff will review the Plan for needed updates every three years. Staff will review and evaluate public participation efforts and adjust strategies as needed.

- **TPO Website Strategy:** The RVTPO website should be periodically revaluated and updated to ensure materials are current and that users will experience a smooth interface. This subtask allocates resources specifically for website improvement as well as public involvement through social media and other methods.
- **TPO Demographic Profiles Maintenance and Updates:** RVTPO Demographic Profiles will be updated per the U.S. Census 2020 data sources becoming available.
- Multi-Regions Alternative Transportation Meeting: Staff will participate in planning for the annual Multi-Regions Alternative Transportation Social that will feature alternative transportation project updates and new initiatives shared with counterparts across the Roanoke Valley and the New River Valley.
- **Celebrate Transportation Day:** In 2018, the Virginia General Assembly passed HJ59 designating the Thursday before Memorial Day as Celebrate Transportation Day in Virginia. Staff may develop and participate in related activities.
- Conferences, Webinars, Teleconferences and Seminars: Staff will remain current on broader transportation, land use, and other related planning activities by participating in transportation and planning webinars, conferences and meetings for various organizations/groups including but not limited to the Association of Metropolitan Planning Organizations (AMPO), the Transportation Research Board (TRB), National Association of Development Organizations (NADO), Governor's Transportation Conference, Virginia Chapter of the American Planning Association, Virginia Association of Metropolitan Planning Organizations, and the Virginia Transit Association.
- **Public Involvement Forum, Fees, Subscriptions or Consulting Services:** Staff may need to enlist the services of on-line public involvement forums or other specialized citizen and community-based forums.
- **RVTPO Marketing:** In order to better notify citizens and organizations of the RVTPO's work, marketing the RVTPO's role and work in the community will be conducted via the Regional Commission's newsletters, social media, and other communication methods.
- General Public and Stakeholder Involvement Opportunities: Staff may pursue a
  wide variety of public and stakeholder involvement opportunities not specifically listed in
  the aforementioned items. Staff will also participate in advisory committees and
  meetings of local groups and organizations (e.g. Age Friendly Community, Transit
  Passenger Advisory Committee, etc.) as needed to coordinate transportation efforts,
  obtain input to the metropolitan planning process, and facilitate education among the
  public about transportation planning.

#### **Products and Schedule:**

- Multi-Regions Alternative Transportation Meeting (Fall 2022)
- Celebrate Transportation Day activities (May 2023)
- Necessary amendments or adjustments to the Public Participation Plan, Title VI Implementation, public and stakeholder outreach at various scales. (ongoing)
- Implementation of recommendations from the 2020 Federal Certification Review (ongoing)
- Attendance at conferences, webinars, teleconferences, seminars; TPO website maintenance, and update of TPO Demographic Profiles. (ongoing)
- Attendance at transportation-related meetings of local organizations or as requested. (ongoing)

Lead: RVARC staff

**Estimated Budget:** \$81,147 (\$62,714 PL and \$18,433 FTA/5303) (included for planning purposes only; not intended to be restrictive).

This item supports all planning factors by increasing accessibility to public input and participation in the transportation planning process and PEAs 2 and 4.

#### 2.06 Corridor/Area Planning

**Objective and Description:** Corridor and area studies can further analyze transportation needs to clarify the issues, identify potential solutions, and ultimately recommend projects that feed the Roanoke Valley Transportation Plan. Analysis of each corridor/area or transportation need may consider access management, safety, security, operations evaluation, resiliency, reliability, multimodal connections, parking, current and future land use, existing activity density, adjacent land zoning, and many other factors. VDOT's Transportation Efficient Land Use and Design guide and VDRPT's Multimodal System Design Guidelines are important references to guide planning activities covered by this item.

#### **Ongoing Activities:**

- Vinyard Road Corridor Study: Staff began this study in FY22 and will continue to analyze the traffic counts, access management level of service, and other features of this growing area to identify how to accommodate the expanding activity, improve traffic flow at peak times, add bicycle/pedestrian accommodations and improve the aesthetics. Staff may assist with identifying funding sources and preparing related grant applications.
- I-81 Corridor Improvements: Staff will continue to coordinate with the State and other stakeholders on implementing improvements to I-81 and monitor related progress and legislation. Staff will coordinate work with the I-81 Corridor Improvement Committee and attend related meetings as needed.
- Land Use/Transportation Planning: Coordination between state and local governments around transportation and land-use by utilizing the Urban Development Areas and Multimodal Centers and Districts Framework and analyzing local zoning and land use compatibility with regional multimodal transportation. Products of this effort support the transportation planning process, the congestion management process and may include but is not limited to future build-out scenarios, land use/transportation investment mapping, model comprehensive plan/zoning ordinance language, and other products that could be used by localities in their own transportation/land use planning efforts.
- *Traffic Safety:* In 2019, the Roanoke Valley Regional Transportation Safety Study was adopted. Staff will coordinate with the State and other stakeholders to follow-up on the findings of the study, especially the areas for potential safety improvement.

#### **Products and Schedule:**

- Vinyard Road Corridor Study (Winter 2021/22 Winter 2022/23)
- Participation in corridor/area studies being conducted by OIPI or member organizations.
- Participation in the I-81 Corridor Coalition, I-81 Committee, and other related meetings to improve I-81 (ongoing)
- Other corridor/area work as needed.

This item supports planning factors #2- Safety, #3-Security, #7-Efficient System, #8 – Preservation of Existing System, #9-Resliency and Reliability, #10-Enhance Travel and Tourism and PEAs 1, 3, 5, 6, 7, and 8.

Lead: RVARC staff

**Estimated Budget:** \$39,577 (\$39,577 PL and \$0 FTA/5303) (included for planning purposes only; not intended to be restrictive).

#### 2.07 Bicycle and Pedestrian Planning

**Objective and Description:** A continued effort to implement bicycle and pedestrian transportation recommendations from the Regional Bikeway Plan, the Regional Pedestrian Vision Plan, Regional Greenway Plan and the Regional Transit Vision plan is the organizing framework underlying this item. In addition to this general effort, the following specific plans, studies and tasks will be accomplished next fiscal year.

#### **Ongoing Activities:**

- Update to the 2012 Bikeway Plan: Staff did some initial work on this item in FY21 and FY22 but paused the effort in order to dedicate time to developing the new PBPP process which will guide the continuation of this effort. Staff will continue to work on updating the Bikeway Plan in FY23 using the region's updated Transportation Plan and 2021 Transportation Needs Assessment as a foundation and within the context of complete streets (PEA #3), the region's multimodal centers/districts, and a multimodal systems-approach to planning.
- Bicycle/Pedestrian On-Road Counts: Staff will continue monitoring on-road bicycle
  and pedestrian trips by conducting field work to maintain on-road counters,
  downloading data and relocating counters as needed, managing, analyzing and
  mapping data, developing StreetLight InSight analyses, evaluating the program's
  value, and seeking options to improve the program.
- Greenway User Counts: Staff will continue monitoring greenway usage; the number
  and location of count sites will reflect data needed to support understanding use of the
  region's transportation system. This task will include field work to maintain counters,
  download data, and relocate counters as needed as well as to manage, analyze, and
  map data.
- Regional Bicycle & Pedestrian Committee: Staff will continue to manage the Regional Bicycle & Pedestrian Committee, facilitate approximately five meetings, and support activities related to urban transportation planning.
- Maintenance and Development of bicycle/pedestrian/greenway shapefiles and maps: Staff will develop new or update existing bicycle- or pedestrian-related GIS shapefiles and regional transportation planning maps as improvements are made to the regional bicycle/pedestrian network.

#### **Products and Schedule:**

- Bicycle Plan (Winter 2022/23 FY24)
- Bicycle/Pedestrian traffic counts (ongoing)
- Greenway user counts (ongoing)
- Regional Bicycle & Pedestrian Committee support (ongoing)
- Maintenance of GIS databases and mapping (ongoing)

This item supports planning factors #1–Economic Vitality, #4–Accessibility and Mobility, #5–Quality of Life, Environment and Energy Conservation #6-Connectivity and #8–

Preservation of Existing System, #9-Reliability and Reducing Stormwater Impacts, and #10-Enhance Travel and Tourism as well as PEAs 1, 2, 3, 4, 6, 7 & 8.

Lead: RVARC staff

**Estimated Budget:** \$37,514 (\$37,514 PL and \$0 FTA/5303) (included for planning purposes only; not intended to be restrictive).

#### 2.08 General Technical Assistance

**Objective and Description:** Staff will research, develop, maintain, and analyze data for use in a variety of transportation planning technical support activities. Work activities will be organized around the following subtasks. Any combination of subtasks may be completed this fiscal year as opportunities and needs arise; however, circumstances may not permit all subtasks to be finalized by the end of FY23.

Where feasible, this item also contains some provisions for an on-call consultant or consultants to provide general technical assistance on transportation planning activities. This item also contains contingency funds intended for future programs in case future available funds are lower than anticipated.

#### **Ongoing Activities:**

- **General Technical Assistance:** Assist federal/state/local governments, transit agencies or other stakeholders and citizens on transportation work as requested.
- Technical Support Activities: Conduct a variety of planning activities to support work program projects identified previously in the UPWP and/or the general planning process.
- Support to Statewide Multimodal Planning: As needed.
- Participation in other Transportation-Related Activities/Meetings: As needed or as requested by stakeholders/citizens.

Lead: RVARC staff

Support: Technical/Planning support from consultants as needed

**Estimated Budget:** \$178,152 (\$154,743 PL and \$23,409 FTA/5303) (included for planning purposes only; not intended to be restrictive).

# VII. FY 2023 RVTPO PROPOSED REVENUES AND EXPENDITURES BY FEDERAL, STATE AND LOCAL SOURCES (July 1, 2022 to June 30, 2023)

				Total				Total	
	PL	State	Local	PL	5303	State	Local	5303	Total
Proposed Revenues									
New FY 2023	\$377,365	\$47,171	\$47,171	\$471,706	\$168,355	\$21,045	\$21,045	\$210,445	\$682,151
Direct Carryover FY 2022	\$0	\$0	\$0	\$0	\$0	\$0	\$0	\$0	\$0
Carryover FY 2021	\$150,147	\$18,768	\$18,768	\$187,683	\$0	\$0	\$0	\$0	\$187,683
Total Revenue:	\$527,512	\$65,939	\$65,939	\$659,389	\$168,355	\$21,045	\$21,045	\$210,445	\$869,834
Proposed Expenditures									
1.0 Program Support and Administration	\$72,468	\$9,059	\$9,059	\$90,585	\$22,241	\$2,780	\$2,780	\$27,801	\$118,386
2.0 Program Activities	\$455,043	\$56,880	\$56,880	\$568,804	\$146,115	\$18,264	\$18,264	\$182,644	\$751,448
2.01 Regional Transportation Planning	\$140,878	\$17,610	\$17,610	\$176,097	\$60,386	\$7,548	\$7,548	\$75,482	\$251,579
2.02 Transportation Funding Pursuit and Programming	\$64,385	\$8,048	\$8,048	\$80, 481	\$29,135	\$3,642	\$3,642	\$36,419	\$116,900
2.03 Congestion Management Process	\$14,142	\$1,768	\$1,768	\$17,678	\$5,231	\$654	\$654	\$6,539	\$24,217
2.04 Public Transportation Planning	\$0	\$0	\$0	\$0	\$17,890	\$2,236	\$2,236	\$22,362	\$22,362
2.05 Public/Stakeholder Involvement	\$50,171	\$6,271	\$6,271	\$62,714	\$14,746	\$1,843	\$1,843	\$18,433	\$81,147
2.06 Corridor/Area Planning	\$31,662	\$3,958	\$3,958	\$39,577	\$0	\$0	\$0	\$0	\$39,577
2.07 Bicycle and Pedestrian Planning	\$30,011	\$3,751	\$3,751	\$37,514	\$0	\$0	\$0	\$0	\$37,514
2.08 General Technical Assistance	\$123,794	\$15,474	\$15,474	\$154,743	\$18,727	\$2,341	\$2,341	\$23,409	\$178,152
Total Expenses:	\$527,511	\$65,939	\$65,939	\$659,389	\$168,355	\$21,045	\$21,045	\$210,445	\$869,834

Note: Rounding of numbers may result in minor calculation discrepancies.

VDOT Salem District Support (SPR funding) for Planning Activities within the RVTPO Area during FY 2022 is \$22,000.