# Roanoke Valley Area METROPOLITAN PLANNING ORGANIZATION



# TRANSPORTATION IMPROVEMENT PROGRAM



# for the ROANOKE VALLEY AREA METROPOLITAN PLANNING ORGANIZATION

Federal Fiscal	Years	20	15-20	18
<b>APPROVED:</b>				

Amended	Adjusted















# RVAMPO FY 2015-18 Transportation Improvement Program (TIP)

# **Table of Contents**

1.0	Purpose of the TIP	2
2.0	Public and Stakeholder Involvement	3
3.0	Understanding the TIP	3
4.0	Funding the TIP	5
4.1	Funding Sources	6
4.2	Financial Assumptions	12
4.3	Metropolitan Project Selection Overview	12
5.0	Transit Projects	13
5.1	Summary of Transit Funding	13
6.0	Roadway Projects	16
6.1	Bedford County	17
6.2	Botetourt County	17
6.3	Montgomery County	18
6.4	Roanoke County	18
6.5	City of Roanoke	19
6.6	City of Salem	20
6.7	Town of Vinton	20
6.8	Salem District-wide	21
6.9	Statewide	21
APPE	NDIX A - Grouped Projects	
APPE	NDIX B - Ungrouped Projects	
APPE	NDIX C - Resolution Approving Final TIP 2015-2018 and Self-Certification Statement	
APPE	NDIX D - Amendments	
APPE	NDIX E - Adjustments	

# Acknowledgement

This report was prepared by the Roanoke Valley-Alleghany Regional Commission (RVARC) staff in cooperation with and assistance by: the Federal Highway Administration (FHWA), Federal Transit Administration (FTA), Virginia Department of Rail and Public Transportation (DRPT), Virginia Department of Transportation (VDOT), Roanoke Valley Area Metropolitan Planning Organization (RVAMPO) member localities, Greater Roanoke Transit Company (GRTC/Valley Metro), and RADAR (Roanoke Area Dial A Ride).

#### **Disclaimer**

The contents of this report reflect the views of the Roanoke Valley Area Metropolitan Planning Organization. The RVARC staff is responsible for the facts and the accuracy of the data presented herein. The contents do not necessarily reflect the official views or policies of the FHWA, FTA, VDOT, DRPT, Valley Metro, RADAR, or the RVARC. This report does not constitute a standard, specification or regulation. FHWA, FTA, VDOT and DRPT acceptance of this report as evidence of fulfillment of the objectives of this program does not constitute endorsement/approval of the need for any recommended improvements nor does it constitute approval of their location and design or a commitment to fund any such improvements. Additional project level environmental impact assessments and/or studies of alternatives may be necessary.

The data presented in this report is provided by VDOT, DRPT, GRTC and RADAR; and the data is compiled and presented by RVARC staff.

# Roanoke Valley Area Metropolitan Planning Organization MPO Policy Board Membership - as of March 2014

Montgomery County

**MPO SECRETARY** 

**PROJECT STAFF** 

Bryan W. Hill, Transportation Planner I

Cristina D. Finch, Regional Planner III

Mark McCaskill, Senior Planner Jackie Pace, Office Manager

Wayne G. Strickland, RVARC Executive Director

<b>VOTING N</b>	/IEMBERS
-----------------	----------

The Honorable Bill Thomasson

Bedford County

The Honorable Billy Martin, Sr., Chair

Ron Smith

Botetourt County

Botetourt County

The Honorable Al Bedrosian Roanoke County
The Honorable Charlotte Moore Roanoke County

(Alternate: The Honorable Jason Peters)

The Honorable Annette Perkins

(Alternate: The Honorable Gary Creed)

The Honorable Ray Ferris City of Roanoke Dr. M. Rupert Cutler City of Roanoke

The Honorable Jane Johnson, Vice Chair City of Salem Melinda Payne City of Salem

The Honorable Doug Adams
Town of Vinton
Thomas Rotenberry
Town of Vinton

Carl Palmer Greater Roanoke Transit Company (Valley Metro)

Efren Gonzalez Roanoke Regional Airport Commission

(Alternate: Diana Lewis)

J. Lee E. Osborne Roanoke Valley- Alleghany Regional Commission

Michael Todd Virginia Department of Rail and Public Transportation

Rob Cary, P.E. Virginia Department of Transportation—Salem District

(Alternate: Tommy DiGiulian)

**NON-VOTING MEMBERS** 

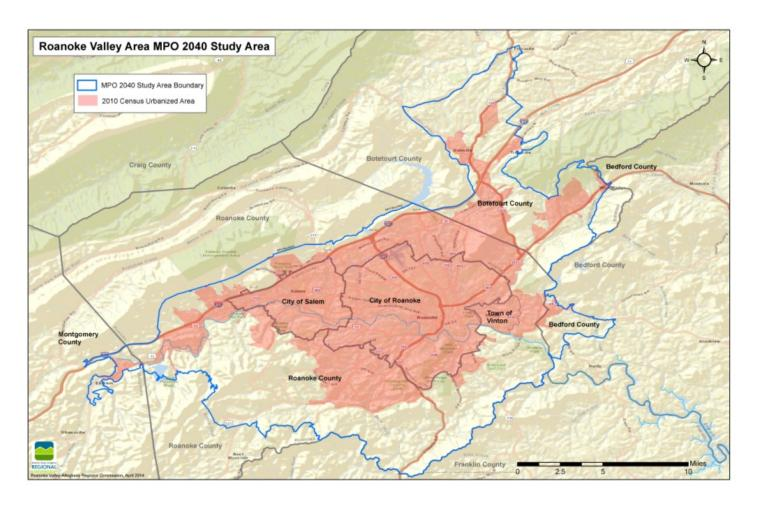
(Alternate: Kevin Price)

Tammye Davis Federal Highway Administration
Tony Cho Federal Transit Administration

### 1.0 Purpose of the TIP

The Transportation Improvement Program (TIP) is a document that identifies how federal funds will be used for transportation projects in the Roanoke Valley's urbanized area over a four-year timeframe. All transportation projects identified in the TIP must be consistent with the Long Range Transportation Plan (LRTP), which generally spans a 25-year timeframe.

The Roanoke Valley Area Metropolitan Planning Organization (MPO) is an organization required to exist by federal law (§23 CFR Part 450), which mandates that urbanized areas with a population greater than 50,000 persons establish an MPO to facilitate transportation planning. The Roanoke Valley MPO area includes the urbanized portions of Bedford, Botetourt, Montgomery and Roanoke Counties, as well as the Cities of Roanoke and Salem, and the Town of Vinton. Staff at the Roanoke Valley Area MPO (RVAMPO) developed this TIP for the MPO area shown in the below map.



The RVAMPO TIP was developed in cooperation with the Virginia Department of Transportation, the Virginia Department of Rail and Public Transportation, local public transportation operators, and the local governments within the urbanized area. These officials, through the Metropolitan Planning Process, select and schedule projects that they support for endorsement in the TIP. The Transportation Improvement Program is endorsed annually by the MPO Policy Board and may be modified by amendments and adjustments at any time.

### 2.0 Public and Stakeholder Involvement

In accordance with the MPO's Public Involvement Policy, the public has been afforded several opportunities to comment upon the development of the TIP. These opportunities are listed below:

- 1. Electronic access and updates to the Draft FY2015-2018 TIP through the RVAMPO website at www.rvarc.org and hard copies at the Roanoke Valley-Alleghany Regional Commission offices at 313 Luck Avenue, SW, Roanoke, VA 24016;
- 2. A 45-day comment period where the public can submit comments on the Draft FY2015-18 TIP via e-mail, online comment form, regular mail, telephone and facsimile; and
- 3. Newspaper advertisements in the Roanoke Times and Roanoke Tribune, notifying the public of a public hearing on the adoption of the TIP on June 26, 2014.

The Comprehensive, Continuing, Cooperative (3-C) process of the MPO, provides a natural mechanism by which the TIP can be carefully reviewed and updated annually. Annual development of this program helps to clarify future needs, allow revisions to accommodate changing conditions, and allow developing local and regional plans to be continually incorporated.

The Technical Advisory Committee to the MPO (known as the Transportation Technical Committee or TTC) is made up of representatives from local, state, and federal agencies. The TTC provides the professional expertise necessary to derive a plan and ensure that all local and regional interests are considered. Once the program is developed, the MPO Policy Board reviews and approves the program according to policies adopted by the local governments. With few exceptions, any proposed transportation project should be included in the TIP to be considered eligible for federal funding. All phases of a project including preliminary engineering, right-of-way acquisitions, and construction should be documented in the TIP.

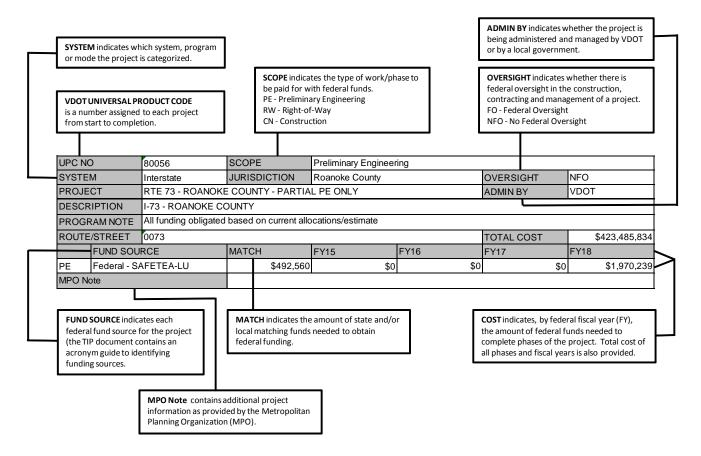
# 3.0 Understanding the TIP

The Transportation Improvement Program identifies capital projects anticipated to receive federal funding over a four-year period during federal fiscal years 2015 through 2018 (October 1, 2015 to September 30, 2018). Projects that are funded only through state or local sources are not included. Once approved, the TIP is incorporated into the State Transportation Improvement Program (STIP).

Some projects in the TIP are identified as individual projects whereas others are grouped together and shown as a single item. Projects are summarized by jurisdiction in Section 4.0 and listed independently in Appendix A, Grouped Projects and Appendix B, Ungrouped Projects. In Appendix A, the tables entitled "Project Groupings" contains aggregated funding information for projects within a similar funding category such as bridge construction, rail, safety improvements, trails, and operations. The diagram below explains the type of detailed information provided for individually listed projects in Appendix B.

#### **Diagram of Transit Project Information**

#### **Diagram of Highway Project Information**



The project "system" referred to in the diagram above is described below in Table 1.

**Table 1: Project System** 

System	Description
Interstate	The Interstate System contains projects identified as
	being part of the limited-access system of highways
	which carry route designations such as I-81 and I-64.
Primary Roads	The Primary System contains projects located along
	major roadways which carry a route designation of less
	than 600. Projects listed in this category are primarily
	located within counties and are listed in numerical order
	by route number without regard to jurisdiction.
Secondary Roads	The Secondary System contains projects located along
	minor roadways which carry a route designation of 600
	or greater. Projects listed in this category are primarily
	located within counties and are listed in numerical order
	by route number without regard to jurisdiction.
Urban Roads	The Urban System contains projects located within cities
	and towns. Projects are organized by jurisdiction and
	listed by street name.
Miscellaneous	Miscellaneous Projects are regional in nature and are
	not associated with one of the previous Systems.
Rail Safety	Rail safety projects include those related to safety such
	as gates, flashing lights, etc. at railroad crossings.
Transportation Enhancement	Transportation enhancement projects include
	improvements to safety and aesthetics.
Public Transit Projects	The Public Transportation section contains the operating
	and capital funding for Valley Metro and RADAR, the two
	public transit operators in the MPO area.

# 4.0 Funding the TIP

§23 CFR 450.324(h) specifies the inclusion of a financial plan in the TIP that shows how the identified projects or project phases can reasonably be expected to be implemented, with the available public and private revenues. TIP projects or project phases are required to be consistent with the LRTP and must be fully funded in the TIP. To the extent that funding is available or shall be reasonably available, priority projects or project phases have been cooperatively selected for inclusion in this TIP. VDOT, DRPT, Valley Metro, RADAR and the MPO developed financial forecasts for the TIP based on the latest official planning assumptions and estimates of revenues and costs. The financial information is given by funding category for the projects listed and expected to be implemented during the four-year period beginning Fiscal Year 2015.

Some projects listed in the TIP may show \$0 for planned obligations. There are several reasons this may occur and include:

- The project is complete and awaiting closeout
- Subsequent project phases are beyond the four-year TIP cycle
- Informational purposes only, funding being pursued
- The project is to be funded from [category] group funding

In addition to construction projects, financial projections have also been made to show revenues for maintaining and operating the region's highway and transit systems during the same 4-year period. Funded TIP actions typically include, but are not limited to:

- Transportation studies
- Ground transportation system improvement projects (fixed-guide, highway, bicycle, pedestrian, commuter lots, etc)
- Public transit systems and services, including the components of coordinated human service mobility plans
- System maintenance (monitoring, repair and/or replacement of system facilities and support sites; snow removal; mowing; painting; rest area or weigh station sites; etc)
- System operations (ITS-TSM applications; traffic operations such as signalization, signal coordination, ramp meters, or message signs; roadside assistance; incident management; for the urbanized TMAs, their Congestion Management Process activities; VDOT traffic management centers; bridge-tunnel management; toll road or congestion pricing management; etc)

#### 4.1 Funding Sources

The TIP funding summary tables (Table 2) summarize by year and by funding source the revenue amounts estimated and committed for fiscal years 2015-2018. The table includes expenditures and estimated revenues expected for each funding source and show that the program is financially constrained by year. The financial summary tables are based on total funds available, which include annual allocations of funds including any State and local matching dollars. These revenue sources are all reasonably expected to be made available and committed to the project phase during the programmed year of the TIP.

Table 2 will be handed out at the meeting and included in the second draft document.

FFY15-18 Working STIP/TIP 4/4/2014 10:44:24 AM

#### TABLE C : Roanoke MPO FEDERAL FUNDING CATEGORIES FISCAL CONSTRAINT BY YEAR

Highway Projects FFY 2015 - 2018

	FFY	2015	FFY 2016		FFY 2017		FFY 2018		TOTAL	
Fund Source	Projected Obligation Authority	Planned Obligation								
Federal										
ARRA	(\$3,557,808)	(\$3,557,808)	\$0	\$0	\$0	\$0	\$0	\$0	(\$3,557,808)	(\$3,557,808)
BR/BROS	\$2,629,290	\$2,629,290	\$4,414,549	\$4,414,549	\$31,899	\$31,899	\$0	\$0	\$7,075,738	\$7,075,738
DEMO	(\$410,848)	(\$410,848)	\$0	\$0	\$0	\$0	\$0	\$0	(\$410,848)	(\$410,848)
EB/MG	\$717,406	\$717,406	\$1,095,050	\$1,095,050	\$0	\$0	\$0	\$0	\$1,812,456	\$1,812,456
EN	(\$571,618)	(\$571,618)	\$0	\$0	\$0	\$0	\$0	\$0	(\$571,618)	(\$571,618)
IM	\$177,563	\$177,563	\$0	\$0	\$0	\$0	\$0	\$0	\$177,563	\$177,563
NHPP	\$1,469,226	\$1,469,226	\$9,625,885	\$9,625,885	\$4,386,052	\$4,386,052	\$0	\$0	\$15,481,163	\$15,481,163
NHS	\$262,151	\$262,151	\$0	\$0	\$0	\$0	\$0	\$0	\$262,151	\$262,151
RSTP (2)	\$2,825,213	\$2,825,213	\$5,973,235	\$5,973,235	\$5,466,576	\$5,466,576	\$5,311,305	\$5,311,305	\$19,576,329	\$19,576,329
SAFETEA-LU	\$0	\$0	\$0	\$0	\$0	\$0	\$1,970,239	\$1,970,239	\$1,970,239	\$1,970,239
STP	\$5,539,646	\$5,539,646	\$3,081,056	\$3,081,056	\$1,683,170	\$1,683,170	\$0	\$0	\$10,303,872	\$10,303,872
TAP	\$280,537	\$280,537	\$600,425	\$600,425	\$0	\$0	\$0	\$0	\$880,962	\$880,962
Subtotal Federal	\$9,360,758	\$9,360,758	\$24,790,200	\$24,790,200	\$11,567,697	\$11,567,697	\$7,281,544	\$7,281,544	\$53,000,199	\$53,000,199
Other										
Non-Federal	(\$1,654,164)	(\$1,654,164)	\$0	\$0	\$0	\$0	\$0	\$0	(\$1,654,164)	(\$1,654,164)
State Match	\$1,846,080	\$1,846,080	\$2,863,480	\$2,863,480	\$1,580,735	\$1,580,735	\$1,820,386	\$1,820,386	\$8,110,681	\$8,110,681
Subtotal Other	\$191,916	\$191,916	\$2,863,480	\$2,863,480	\$1,580,735	\$1,580,735	\$1,820,386	\$1,820,386	\$6,456,517	\$6,456,517
Total	\$9,552,674	\$9,552,674	\$27,653,680	\$27,653,680	\$13,148,432	\$13,148,432	\$9,101,930	\$9,101,930	\$59,456,716	\$59,456,716
Federal - ACC (1)										
HSIP	\$271,123	\$271,123	\$0	\$0	\$0	\$0	\$0	\$0	\$271,123	\$271,123
BR	\$1,137,837	\$1,137,837	\$0	\$0	\$6,866,882	\$6,866,882	\$0	\$0	\$8,004,719	\$8,004,719
MG/EB	\$36,290	\$36,290	\$0	\$0	\$0	\$0	\$0	\$0	\$36,290	\$36,290
NHPP	\$24,077,485	\$24,077,485	\$3,193,397	\$3,193,397	\$0	\$0	\$0	\$0	\$27,270,882	\$27,270,882
RSTP (2)	\$616,480	\$616,480	\$0	\$0	\$0	\$0	\$0	\$0	\$616,480	\$616,480
STP	\$573,646	\$573,646	\$407,497	\$407,497	\$5,240,545	\$5,240,545	\$557,827	\$557,827	\$6,779,515	\$6,779,515
Subtotal Federal - ACC (1)	\$26,712,861	\$26,712,861	\$3,600,894	\$3,600,894	\$12,107,427	\$12,107,427	\$557,827	\$557,827	\$42,979,009	\$42,979,009
Maintenance - Federal (5)										
BR/BROS	\$1,753,772	\$1,753,772	\$1,753,772	\$1,753,772	\$1,753,772	\$1,753,772	\$1,753,772	\$1,753,772	\$7,015,088	\$7,015,088
STP	\$16,842,875	\$16,842,875	\$15,813,826	\$15,813,826	\$13,204,207	\$13,204,207	\$14,857,018	\$14,857,018	\$60,717,926	\$60,717,926
Subtotal Maintenance - Federal (5)	\$18,596,647	\$18,596,647	\$17,567,598	\$17,567,598	\$14,957,979	\$14,957,979	\$16,610,790	\$16,610,790	\$67,733,014	\$67,733,014 7

FFY15-18 Working STIP/TIP 4/4/2014 10:44:24 AM

- (1) ACC -- Advance Construction -- Funding Included in Federal Category based on year of AC Conversion.
- (2) CMAQ / RSTP includes funds for TRANSIT projects.
- (3) Multiple MPO Category Funding to be obligated in Multiple MPO Regions.
- (4) Statewide Category Funding to be obligated Statewide for projects as identified.
- (5) Maintenance Projects Funding to be obligated for maintenance projects as identified.

The following information provides an overview of the most common funding programs utilized in the development of the TIP.

#### **Transit Funding Programs:**

Section 5307 Federal Transit Administration formula grants for transit capital and operating assistance

in urbanized areas.

Section 5309 Federal Transit Administration discretionary grant funding for capital assistance for major

bus related construction or equipment projects.

**Section 5310** Federal Transit Administration funds for private and non-profit organizations providing

mass transportation services for the elderly and disabled.

Section 5316 Federal Transit Administration funds for Job Access and Reverse Commute grants to

provide low-income individuals job access transportation.

**Non-Federal** Any funding that does not come from federal sources is grouped into the non-federal

funding category.

**RSTP** Regional Surface Transportation Program (RSTP) the Surface Transportation Program

(STP) provides federal funding that may be used by states and localities for a wide range of highway and transit projects. RSTP funds are STP funds that are apportioned to specific regions within a state. The Roanoke Valley Area MPO Policy Board is responsible for scoring and awarding RSTP funds for MPO candidate projects.

#### **Highway Funding Programs:**

**AC**Advance Construction Funds Advance construction can be used to fund emergency

relief efforts and for any project listed in the Statewide TIP, including surface transportation, interstate, bridge, and safety projects. As with any Federal-aid project, to remain eligible for reimbursement, the agency must be able to meet project funding requirements to complete the project and follow all other Federal requirements as the

project advances.

**AC Conversion** refers to the repayment of Advance Construction Funds.

ARRA American Recovery and Reinvestment Act of 2009 provides federal funds to invest in

transportation and other infrastructure projects that will provide long-term economic

benefits, preserving and creating jobs and promoting economic recovery.

BR/BROS Bridge Rehabilitation and Replacement program provides funding for bridge

improvements. Eligibility for funding is based on a rating of bridge condition by VDOT as

a candidate for upgrading.

**DEMO** Federal Demonstration Funds are included in federal transportation acts include

demonstration, priority, pilot, or special interest projects in various Federal-aid highway and appropriations acts. These projects are generically referred to as "demonstration" or "demo" projects, because Congress initiated this practice of providing special funding for these projects to demonstrate some new or innovative construction, financing, or other

techniques on specific projects.

EB/MG

The *Equity Bonus* (formerly known as *Minimum Guarantee*) ensures that each State receives a specific share of the aggregate funding for major highway programs (Interstate Maintenance, National Highway System, Bridge, Surface Transportation Program, Highway Safety Improvement Program, Congestion Mitigation and Air Quality Improvement, Metropolitan Planning, Appalachian Development Highway System, Recreational Trails, Safe Routes to School, Rail-Highway Grade Crossing, Coordinated Border Infrastructure programs, and Equity Bonus itself, along with High Priority Projects), with every State guaranteed at least a specified percentage of that State's share of contributions to the Highway Account of the Highway Trust Fund.

ΕN

**Transportation Enhancement Funds** are now known as the **Transportation Alternatives Program** (see below).

**HES** 

Hazard Elimination Funds are contingent upon VDOT conducting and maintaining engineering surveys of all public roads to identify hazardous locations, sections, and elements, which may constitute a danger to motorists, bicyclists. VDOT may also develop and implement projects and programs to address the hazards. Federal funds are available for expenditure on: any public road; any public surface transportation facility or any publicly owned bicycle or pedestrian pathway or trail; or any traffic calming measure.

**HPD** 

**TEA-21 High Priority Funds** are federal funds made available to carry out high priority projects as set forth in the Transportation Efficiency Act for the 21<sup>st</sup> Century (TEA-21) legislation.

**HSIP** 

Highway Safety Improvement Program

IM

**Interstate Maintenance** (IM) program provides reconstruction, maintenance, and improvements to the National System of Interstate and Defense Highways. The Commonwealth Transportation Board (CTB) administers these programs.

NH

**National Highway System** (NHS) projects can be funded only if they are on the National Highway System, which is established by Congress.

**NHPP** 

**National Highway Performance Program** (NHPP) provides support for the condition and performance of the National Highway System (NHS), for the construction of new facilities on the NHS, and to ensure that investments of federal-aid funds in highway construction are directed to support progress toward the achievement of performance targets established in VDOT's asset management plan for the NHS.

**RSTP** 

Regional Surface Transportation Program (RSTP) the Surface Transportation Program (STP) provides federal funding that may be used by states and localities for a wide range of highway and transit projects. RSTP funds are STP funds that are apportioned to specific regions within a state. The Roanoke Valley Area MPO Policy Board is responsible for scoring and awarding RSTP funds for MPO candidate projects.

SAFETEA-LU

The Safe Accountable, Flexible, Efficient Transportation Equity Act: A Legacy for Users (SAFETEA-LU) is the federal transportation bill that provides federal transportation funding to each state. The SAFETEA-LU funding category refers to funding earmarks that Congress included in the legislation for specific projects. This funding can only be used for the project(s) for which it is earmarked.

STP Surface Transportation Program (STP) can be utilized on any project located on a

roadway that is classified higher than a minor collector. Projects eligible for funding under this program include construction, reconstruction, and rehabilitation, and bridge

projects on any public road. Local STP funds are designated as L-STP.

**Non-Federal** Any funding that does not come from federal sources is grouped into the non-federal

funding category.

SRS Safe Routes to School is a competitive grant program to enable and encourage

children to safely walk and bicycle to school. Funds can be used for infrastructure

improvements and educational programs.

TAP Transportation Alternatives Program funds have been made available for bicycle and

pedestrian facilities through MAP-21. The Transportation Alternatives Program redefines

the former Transportation Enhancement (TE) Program and consolidates these

eligibilities with the Safe Routes to School and Recreational Trails program eligibilities. The program is intended to help local sponsors fund community based projects that expand travel choices and enhance the transportation experience by improving the cultural, historical and environmental aspects of the transportation infrastructure. The program does not fund traditional roadway projects or provide maintenance for these facilities. Instead it focuses on providing for pedestrian and bicycle facilities, community improvements and mitigating the negative impacts of the highway system. Projects with

EN have previous Transportation Enhancement funds attached to them.

The following table lists the acronyms for all potential funding sources.

**Table 3: Acronyms for Funding Sources** 

AC	Advance Construction	ID	Interstate Discretionary
APD	Appalachian Development	IM	Interstate Maintenance
AD	Defense Access	IMG	Interstate Maintenance Grade Crossing
BOND	Bond Issue	IR	Interstate 4R
BR	Bridge Replacement	IX	Interstate Substitution
BROS	Bridge (off federal system)	М	Urbanized
ВН	Bridge Rehabilitation	MG	Minimum Guarantee
CM	Congestion Mitigation & Air Quality	MR	Maintenance Replacement
DEMO	Demonstration	NH	National Highway
EB	Equity Bonus	oc	Open Container
EN	Enhancement	RO	Repeat Offender
F	Consolidated Primary	S	State
FR	Federal Reimbursement Grant Repayment	SRTS	Safe Routes to School
FHWA	Federal Highway Administration	STP	Surface Transportation Program
FTA	Federal Transit Administration	ТВ	Timber Bridge
HES	Hazard Elimination	TFRA	Toll Facilities Revolving Account
HPD	Highway Priority Demonstration	RRP	Rail Highway Protective Devices
HSIP	Highway Safety Improvement Program	RRS	Rail Highway Grade Separation
I	Interstate	VTA	Virginia Transportation Act of 2000

#### 4.2 Financial Assumptions

The TIP financial plan is federally required to include only committed and/or reasonably available transportation funding sources. The estimates on funding sources and costs are based on reasonable financial principles and recent information. The financial estimates for both revenues and costs are given in year of expenditure dollars, and reflect growth and inflation factors. VDOT costs estimates are from the VDOT Project Cost Estimating System. For projects not administered by the state, cost estimates are developed cooperatively through the MPO or responsible local government. Maintenance and construction program financial planning assumptions used for the FY 2015 – FY 2018 TIP are consistent with assumptions and distribution methodology used for the 2035 LRTP.

#### 4.3 Metropolitan Project Selection Overview

In metropolitan planning areas, transportation projects selected for federal funding in the TIP must be consistent with the approved Constrained Long-Range Transportation Plan (CLRTP). In addition, the State Transportation Improvement Program (STIP) submitted by the Commonwealth Transportation Board (CTB) to FTA and FHWA must be consistent with all the metropolitan TIPs.

Within this regulatory framework of metropolitan cooperation, the CTB has lead responsibility for selecting and programming federally funded Interstate Maintenance, Bridge, National Highway System, Statewide (non-metropolitan) STP, Safety, Enhancement, and certain FTA Section 5310 projects. Local governments have lead responsibility for selecting projects within the urban and secondary roadway systems. The CTB adopts the Six-Year Program on an annual basis. The Six-Year Program (SYP) includes the Six-Year Improvement Program (SYIP) and the Secondary Six-Year Program (SSYP). These programs are developed by evaluation of existing and future needs based upon statewide and regional plans and projections, priorities for implementation of the transportation plan, and public comment on transportation priorities. Projects listed in the Six-Year Program are updated to reflect the latest revenue estimates, project costs, changes in priorities, and federal and state laws. Criteria used in selecting proposed projects and in developing project priorities include:

- Conformance to the MPO adopted transportation plan and study area local governments/agencies plans and programs;
- MAP-21 planning factors;
- Provision of funding for previously programmed projects in need of additional funds;
- Comments received as part of the MPO Public Involvement Process.

# 5.0 Transit Projects

Funding for the Greater Roanoke Transit Company (GRTC/Valley Metro) and for RADAR (Unified Human Services Transportation Systems, Inc.) from federal and other sources for FY 2015-2018 is presented in the program of projects below.

# 5.1 Summary of Transit Funding

	Γ						
Greater Roanoke Transit Company	Previous Funding	FY 2015	FY 2016	FY 2017	FY 2018	Total FY 201	5-2018
FTA 5307	- I Tovious Fullaling	2.498	2.498	2.498	2.498	FTA 5307	9.992
FTA 5310		2,430	2,430	2,430	2,730	FTA 5310	3,332
FTA 5310		348	348	348	348	FTA 5311	1,392
FTA 5311		346	340	340	340	FTA 5311	1,392
FTA 5314		80	202	416	176	FTA 5314	874
JARC		- 00	202	410	- 170	JARC	0/4
							<del>-</del>
New Freedom	-	-	-	-	-	New Freedom	-
Flexible STP			-	-	-	Flexible STP	-
Other Federal			- 4 000	- 4.040	- 4 040	Other Federal	7 700
State	172	1,913	1,922	1,949	1,919	State	7,703
Local	-	2,513	2,534	2,561	2,531	Local	10,139
Revenues	-	2,373	2,373	2,373	2,373	Revenues	9,492
CMAQ	-	-	-	-		CMAQ	-
RSTP	688		-	-		RSTP	
Totals	860	9,725	9,877	10,145	9,845		39,592
RADAR -							
UHSTS, Inc.							
Roanoke County	Previous Funding	FY 2015	EV 2016	FY 2017	FY 2018	Total EV 201	E 2010
•	Previous Funding	FY 2015	FY 2016	F1 2017	FY 2018	Total FY 201	5-2018
FTA 5307		- 100	- 100	- 100	- 400	FTA 5307	
FTA 5310	-	189	189	189	189	FTA 5310	756
FTA 5311	-	-	-	-	-	FTA 5311	-
FTA 5314	-					FTA 5314	
FTA 5339	-					FTA 5339	
JARC	-	208	66		-	JARC	274
New Freedom		-	-		-	New Freedom	
Flexible STP	-					Flexible STP	-
Other Federal	-	-	-	-	-	Other Federal	
State	-	68	68	68	68	State	272
Local		250	109	43	43	Local	445
Revenues	-	24	24	9	9	Revenues	66
CMAQ	-	-	-	-	-	CMAQ	-
RSTP	-		-	-	-	RSTP	-
Totals	-	739	456	309	309		1,813
Roanoke Valley							
MPO	Previous Funding	FY 2015	FY 2016	FY 2017	FY 2018	Total FY 201	E 2010
	Previous Funding						
FTA 5307		2,498	2,498	2,498	2,498	FTA 5307	9,992
FTA 5310	-	189	189	189	189	FTA 5310	756
FTA 5311	-	348	348	348	348	FTA 5311	1,392
FTA 5314	-	-	-	- 110		FTA 5314	-
FTA 5339	-	80	202	416	176	FTA 5339	874
JARC		208	66			JARC	274
New Freedom	-	-			-	New Freedom	
Flexible STP	-			-	-	Flexible STP	-
Other Federal	-					Other Federal	-
State	172	1,981	1,990	2,017	1,987	State	7,975
Local	-	2,763	2,643	2,604	2,574	Local	10,584
Revenues	-	2,397	2,397	2,382	2,382	Revenues	9,558
CMAQ		-	-	-	-	CMAQ	
RSTP	688	-	-	-	-	RSTP	-
Totals	860	10,464	10,333	10,454	10,154	İ	41,405

	Previous Funding	FY 2015	FY 2016	FY 2017	FY 2018	Total FY 2015-	2018
	Y AREA METROPO GRT0001	DLITAN PLANNING Title: Operating Ass		Paciniont:	Greater Roanoke	Francit Company	
	GK10001	1					
FTA 5307		1,874	1,874	1,874	1,874	FTA 5307	7,49
FTA 5311		348	348	348	348	FTA 5311	1,39
State		1,892	1,892	1,892	1,892	State	7,56
Local		2,359	2,359	2,359	2,359	Local	9,43
Revenues		2,373	2,373	2,373	2,373	Revenues	9,49
Year Total:		8,846	8,846	8,846	8,846	Total Funds:	
	Includes Fixed-Route:	s, SmartWay and Sma	, ,	0,040	6,040	Total Fullus.	35,384
	GRT0002	Title: Preventative M			Greater Roanoke		
FTA 5307 State		599	599	599	599	FTA 5307 State	2,39
Local		149	149	149	149	Local	59
Year Total:	-	748	748	748	748	Total Funds:	2,99
Description:		•					
STIP ID:	GRT0003	Title: Assoc.Transit	Improvements	Recipient:	Greater Roanoke	Fransit Company	
FTA 5307		25	25	25	25	FTA 5307	100
State		5	5	5	5	State	20
Local		1	1	1_	1	Local	
Year Total: Description:	-	31	31	31	31	Total Funds:	124
	GRT0004	Title: Replacement I		Recipient:	Greater Roanoke	Fransit Company	
FTA 5339				288		FTA 5339	288
RSTP	448					RSTP	
State	112			36		State	36
Local				36		Local	36
Year Total: Description:	Replace STAR paratra	ansit vehicles. Previo	us funding to replace one	360 e SmartWay bus.	-	Total Funds:	360
	GRT0005	Title: Expansion Bus		Recipient:	Greater Roanoke Tr		
FTA 5339						FTA 5339	
State						State	
Local Year Total:		_	-	-		Local Total Funds:	-
Description:	-	-	-	-	-	Total Funds:	
	GRT0006	Title: Support Vehicl		Recipient:	Greater Roanoke		
FTA 5339 State			24			FTA 5339 State	24
Local			3			Local	3
Year Total:	-	-	30		-	Total Funds:	30
Description:						·	
c=:- :-		Title: Purchase Bus	Shelters	Recipient:	Greater Roanoke	Fransit Company	
STIP ID:	GRT0007		00	00	80	FTA 5339	240
<b>STIP ID:</b> FTA 5339	GRT0007		80	80		1 1A 3338	
	GRT0007		10	10	10	State	
FTA 5339 State Local	GRT0007		10 10	10 10	10	State Local	30 30
FTA 5339 State Local <b>Year Total:</b>	_	-	10	10		State	30 30
FTA 5339 State Local Year Total: Description:	_	-	10 10	10 10 100	10	State Local Total Funds:	30 30
FTA 5339 State Local Year Total: Description:	-	-	10 10 100	10 10 100	10 <b>100</b>	State Local Total Funds:	30 30
FTA 5339 State Local <b>Year Total:</b> Description:	-	- Title: Rehab/Renova	10 10 100	10 10 100	10 <b>100</b>	State Local Total Funds:	30 30 300
FTA 5339 State Local Year Total: Description: STIP ID:	-	- Title: Rehab/Renova	10 10 100	10 10 100	10 100 Greater Roanoke	State Local Total Funds:  Transit Company	30 30 300 80
STIP ID:  FTA 5339 State Local Year Total: Description: STIP ID:  FTA 5339 State Local	-	- Title: Rehab/Renova	10 10 100	10 10 100	10 100 Greater Roanoke	State Local Total Funds:  Fransit Company  FTA 5339	30 30 300 80 10
FTA 5339 State Local Year Total: Description: STIP ID: FTA 5339 State Local Year Total:	-	- Title: Rehab/Renova	10 10 100	10 10 100	10 100 Greater Roanoke 80 10	State Local Total Funds:  Fransit Company  FTA 5339 State	30 30 300 80 10
FTA 5339 State Local Year Total: Description: STIP ID: FTA 5339 State Local Year Total: Description:	- GRT0008	Title: Rehab/Renova Building	10 10 100 ation of Admin/Maint	10 10 100 Recipient:	10 100 Greater Roanoke 80 10 10	State Local Total Funds:  FTA 5339 State Local Total Funds:	30 30 300 80 10
FTA 5339 State Local Year Total: Description: STIP ID: FTA 5339 State Local Year Total: Description:	-	Title: Rehab/Renova Building  - Title: New Const./Re	ation of Admin/Maint  enovation of	10 10 100 Recipient:	10 100 Greater Roanoke 80 10	State Local Total Funds:  FTA 5339 State Local Total Funds:	30 300 300 80 10
FTA 5339 State Local Year Total: Description: STIP ID: FTA 5339 State Local Year Total: Description:	- GRT0008	Title: Rehab/Renova Building  - Title: New Const./Re	ation of Admin/Maint  enovation of	10 10 100 Recipient:	10 100 Greater Roanoke 80 10 10	State Local Total Funds:  FTA 5339 State Local Total Funds:	30 300 300 80 10
FTA 5339 State Local Year Total: Description: STIP ID: FTA 5339 State Local Year Total: Description: STIP ID: FTA 5339	GRT0008  GRT0009	Title: Rehab/Renova Building  - Title: New Const./Re	ation of Admin/Maint  enovation of	10 10 100 Recipient:	10 100 Greater Roanoke 80 10 10	State Local Total Funds:  FTA 5339 State Local Total Funds:  FTASTP  FTA 5339  FTA 5339  FTA 5339  FTA 5339	30 300 300 80 10
FTA 5339 State Local Year Total: Description: STIP ID: FTA 5339 State Local Year Total: Description: STIP ID:	GRT0008	Title: Rehab/Renova Building  - Title: New Const./Re	ation of Admin/Maint  enovation of	10 10 100 Recipient:	10 100 Greater Roanoke 80 10 10	State Local Total Funds:  FTA 5339 State Local Total Funds:  FTAS39 FTAS39 FTAS39 FTAS39 FTAS39 FTAS39 FTAS39	30 30 300 80 10
FTA 5339 State Local Year Total: Description: STIP ID: FTA 5339 State Local Year Total: Description: STIP ID:	GRT0009  240 60	Title: Rehab/Renova Building  - Title: New Const./Re	ation of Admin/Maint  enovation of	10 10 100 Recipient:	10 100 Greater Roanoke 80 10 10	State Local Total Funds:  FTA 5339 State Local Total Funds:  FTA 5339 STATE Local Total Funds:  FTA 5339 STATE Local FTA 5339 STATE STATE Local Local	300 300 300 80 100 100
FTA 5339 State Local Year Total: Description: STIP ID: FTA 5339 State Local Year Total: Description: STIP ID:	GRT0008  GRT0009  240 60 300	Title: Rehab/Renova Building  - Title: New Const./Re	ation of Admin/Maint  anount of Admin/Maint  anount of Multimodal	10 10 100 Recipient:	10 100 Greater Roanoke 80 10 10	State Local Total Funds:  FTA 5339 State Local Total Funds:  FTAS39 FTAS39 FTAS39 FTAS39 FTAS39 FTAS39 FTAS39	300 300 300 80 100 100
FTA 5339 State Local Year Total: Description: FTA 5339 State Local Year Total: Description: STIP ID: FTA 5339 RSTP State Local Year Total: Local	GRT0008  GRT0009  240 60 300	Title: Rehab/Renova Building  - Title: New Const./Re Downtown Roanoke Transfer Facility	ation of Admin/Maint  anount of Admin/Maint  anount of Multimodal	10 10 100 Recipient:	10 100 Greater Roanoke 80 10 10	State Local Total Funds:  FTA 5339 State Local Total Funds:  FTA 5339 STATE Local Total Funds:  FTA 5339 STATE Local FTA 5339 STATE STATE Local Local	30 300 300 80 10 10 100
FTA 5339 State Local Year Total: Description: FTA 5339 State Local Year Total: Description: STIP ID: FTA 5339 State Local Year Total: Description: FTA 5339 RSTIP State Local Year Total: Description: STIP ID:	GRT0008  GRT0009  240 60 300 Previous funding for A	Title: Rehab/Renova Building  - Title: New Const./Re Downtown Roanoke Transfer Facility	ation of Admin/Maint  ation of Admin/Maint  anovation of Multimodal  ansfer Facility Study.	10 100 100 Recipient:	10 100 Greater Roanoke 80 10 10	State Local Total Funds:  FTA 5339 State Local Total Funds:  FTA 5339 RSTP State Local Total Funds:  State Local Total Funds:  FTA 5339 RSTP State Local Total Funds:	300 300 300 80 100 100
FTA 5339 State Local Year Total: Description: STIP ID: FTA 5339 State Local Year Total: Description: STIP ID: FTA 5339 RSTP State Local Year Total: Description: STIP ID: FTA 5339	GRT0008  GRT0009  240 60 300 Previous funding for A	Title: Rehab/Renova Building  - Title: New Const./Re Downtown Roanoke Transfer Facility  - Amtrak Station/Bus Tra	ation of Admin/Maint  ation of Admin/Maint  anovation of Multimodal  ansfer Facility Study.	10 100 100 Recipient:	10 100 Greater Roanoke  80 10 10 100 Greater Roanoke	State Local Total Funds:  FTA 5339 State Local Total Funds:  FTA 5339 State Local Total Funds:  FTA 5339	300 300 300 80 100 100
FTA 5339 State Local Year Total: Description: FTA 5339 State Local Year Total: Description: STIP ID: FTA 5339 RSTP State Local Year Total: Description: STIP ID: FTA 5339 STIP ID: FTA 5339 State	GRT0008  GRT0009  240 60 300 Previous funding for A	Title: Rehab/Renova Building  - Title: New Const./Re Downtown Roanoke Transfer Facility  - Amtrak Station/Bus Tra	ation of Admin/Maint  ation of Admin/Maint  ation of Admin/Maint  and a serious of Multimodal  ansfer Facility Study.	10 100 100 Recipient:	10 100 Greater Roanoke  80 10 10 100 Greater Roanoke	State Local Total Funds:  FTA 5339 State Local Total Funds:  FTA 5339	300 300 300 80 100 100 100 72
FTA 5339 State Local Year Total: Description: STIP ID: FTA 5339 State Local Year Total: Description: STIP ID: FTA 5339 RSTP State Local Year Total: Description: STIP ID: FTA 5339	GRT0008  GRT0009  240 60 300 Previous funding for A	Title: Rehab/Renova Building  - Title: New Const./Re Downtown Roanoke Transfer Facility  - Amtrak Station/Bus Tra	ation of Admin/Maint  ation of Admin/Maint  anovation of Multimodal  ansfer Facility Study.	10 100 100 Recipient:	10 100 Greater Roanoke  80 10 10 100 Greater Roanoke	State Local Total Funds:  FTA 5339 State Local Total Funds:  FTA 5339 State Local Total Funds:  FTA 5339	30 30 300 300 80 10 100 100 

STIFID.	GRT0011	Title: ADP Software		Recipient:	Greater Roanoke	Fransit Company	
FTA 5339	Ì		16			FTA 5339	
State		† · · · · · · · · · · · · · · · · · · ·	2			State	
Local			2			Local	
Year Total:	_	-	20		-	Total Funds:	
Description:						100011011001	
	GRT0012	Title: Shop Equipmer		Recipient:	Greater Roanoke	Fransit Company	
FTA 5339		Title: Onep Equipmen	10	24	16	FTA 5339	
State			1	3	2	State	
Local			1	3	2	Local	
Year Total:	_		12	30	20	Total Funds:	
Description:			12	30	20	Total Tando.	
	GRT0013	Title: Durahasa Badi	00	Paginiant	Greater Roanoke	Francit Company	
FTA 5339		Title: Purchase Radio	08	Recipierit.	Greater Roalloke	FTA 5339	
		16					
State Local		4				State Local	
Year Total:	-	100	-		-	Total Funds:	
Description:	ODT0044	Title: Donahara Davit	- 0:	Desirient	O	F	
STIP ID:	GRT0014	Title: Purchase Rout	e Signage	Recipient:	Greater Roanoke	ransit Company	
FTA 5339	-			24		FTA 5339	
State	-			3		State	
Local	-	i i		3		Local	
Year Total:	-	-	-	30	-	Total Funds:	
Description:	I						
	RAD0001						
JARC		208	stance (Former 66	T COOLDION.	10.07.01	nc. Roanoke County  JARC	
State			66	Trooipioni.		JARC State	
State Local		207	66	rtooipionii.	Turistan Crioro,	JARC State Local	
State Local Revenues		207 15	66 66 15			JARC State Local Revenues	
State Local Revenues <b>Year Total:</b>	-	207 15 430	66	-	-	JARC State Local	
State Local Revenues	- CORTRAN operating	207 15 430	66 66 15		-	JARC State Local Revenues	
State Local Revenues <b>Year Total:</b>	-	207 15 430	66 66 15		-	JARC State Local Revenues	
State Local Revenues <b>Year Total:</b>	-	207 15 430 assistance	66 66 15 147		-	JARC State Local Revenues	
State Local Revenues <b>Year Total:</b> Description:	- CORTRAN operating	207 15 430 assistance	66 66 15 147 stance (Former	-		JARC State Local Revenues Total Funds:	
State Local Revenues Year Total: Description:	CORTRAN operating	207 15 430 assistance Title: Operating Assis	66 66 15 147 stance (Former am)	- Recipient:	- RADAR - UHSTS,	JARC State Local Revenues Total Funds:	
State Local Revenues Year Total: Description: STIP ID: FTA 5310	CORTRAN operating	207 15 430 assistance  Title: Operating Assis New Freedom Program 85	66 6 15 147 stance (Former am) 85	Recipient:	RADAR - UHSTS,	JARC State Local Revenues Total Funds:	
State Local Revenues Year Total: Description:  STIP ID: FTA 5310 State	CORTRAN operating	207 15 430 assistance  Title: Operating Assis New Freedom Program 85 68	66 66 15 147 147 stance (Former am) 85 68	Recipient: 85 68	RADAR - UHSTS, 85 68	JARC State Local Revenues Total Funds:	
State Local Revenues Year Total: Description:  STIP ID: FTA 5310 State Local	CORTRAN operating	207 15 430 assistance  Title: Operating Assis New Freedom Programs 85 68 17	66 66 15 147 stance (Former am) 85 68 17	Recipient: 85 68 17	RADAR - UHSTS, 85 68 17	JARC State Local Revenues Total Funds:  Inc. Roanoke County FTA 5310 State Local	
State Local Revenues Year Total: Description:  STIP ID: FTA 5310 State Local Revenues	CORTRAN operating	207 15 430 assistance  Title: Operating Assis New Freedom Program 85 68 177 9	66 65 15 147 stance (Former am) 85 68 17 9	Recipient:	RADAR - UHSTS, 85 68 177 9	JARC State Local Revenues Total Funds:  Inc. Roanoke County FTA 5310 State Local Revenues	
State Local Revenues Year Total: Description:  STIP ID: FTA 5310 State Local Revenues Year Total:	CORTRAN operating	207 15 430 assistance  Title: Operating Assis New Freedom Programs 85 68 17 9	66 66 15 147 stance (Former am) 85 68 17 9 179	Recipient:	RADAR - UHSTS, 85 68 17 9	JARC State Local Revenues Total Funds:  Inc. Roanoke County FTA 5310 State Local Revenues Total Funds:	
State Local Revenues Year Total: Description:  STIP ID: FTA 5310 State Local Revenues Year Total:	CORTRAN operating	207 15 430 assistance  Title: Operating Assis New Freedom Programs 85 68 17 9	66 66 15 147 stance (Former am) 85 68 17 9 179	Recipient:	RADAR - UHSTS, 85 68 17 9	JARC State Local Revenues Total Funds:  Inc. Roanoke County FTA 5310 State Local Revenues Total Funds:	
State Local Revenues Year Total: Description:  STIP ID: FTA 5310 State Local Revenues Year Total:	CORTRAN operating	207 15 430 assistance  Title: Operating Assis New Freedom Program 85 68 177 9	66 66 15 147 stance (Former am) 85 68 17 9 179	Recipient:	RADAR - UHSTS, 85 68 17 9	JARC State Local Revenues Total Funds:  Inc. Roanoke County FTA 5310 State Local Revenues Total Funds:	
State Local Revenues Year Total: Description:  STIP ID: FTA 5310 State Local Revenues Year Total:	CORTRAN operating	207 15 430 assistance  Title: Operating Assis New Freedom Programs 85 68 17 9	66 66 15 147 stance (Former am) 85 68 17 9 179	Recipient:	RADAR - UHSTS, 85 68 17 9	JARC State Local Revenues Total Funds:  Inc. Roanoke County FTA 5310 State Local Revenues Total Funds:	
State Local Revenues Year Total: Description:  STIP ID: FTA 5310 State Local Revenues Year Total:	CORTRAN operating	207 15 430 assistance  Title: Operating Assis New Freedom Programs 85 68 17 9	66 66 15 147 stance (Former am) 85 68 17 9 179	Recipient:	RADAR - UHSTS, 85 68 17 9	JARC State Local Revenues Total Funds:  Inc. Roanoke County FTA 5310 State Local Revenues Total Funds:	
State Local Revenues Year Total: Description:  STIP ID: FTA 5310 State Local Revenues Year Total: Description:	RAD0002  STAR (Valley Metro)	207 15 430 assistance  Title: Operating Assis New Freedom Progra 85 68 17 9 179 CORTRAN (Roanoke Company)	66 66 15 147 147 15 147 15 147 15 147 15 147 17 17 17 17 17 17 17 17 17 17 17 17 17	Recipient: 85 68 17 9 179 istance and Local Off	RADAR - UHSTS, 85 68 17 9 179 ice on Aging taxi vouc	JARC State Local Revenues Total Funds:  Inc. Roanoke County FTA 5310 State Local Revenues Total Funds: her assistance	
State Local Revenues Year Total: Description:  STIP ID: FTA 5310 State Local Revenues Year Total: Description:	CORTRAN operating  RAD0002  STAR (Valley Metro).	207 15 430 assistance  Title: Operating Assis New Freedom Programe State	66 66 15 147 147 15 147	Recipient: 85 68 17 9 179 istance and Local Off	RADAR - UHSTS, 85 68 17 9 179 ice on Aging taxi vouc	JARC State Local Revenues Total Funds:  Inc. Roanoke County FTA 5310 State Local Revenues Total Funds: her assistance	
State Local Revenues Year Total: Description:  STIP ID: FTA 5310 State Local Revenues Year Total: Description:	CORTRAN operating  RAD0002  STAR (Valley Metro).	207 15 430 assistance  Title: Operating Assis New Freedom Progra 85 68 17 9 179 CORTRAN (Roanoke Company)	66 66 15 147 147 15 147 15 147 15 147 15 147 17 17 17 17 17 17 17 17 17 17 17 17 17	Recipient: 85 68 17 9 179 istance and Local Off	RADAR - UHSTS, 85 68 17 9 179 ice on Aging taxi vouc	JARC State Local Revenues Total Funds:  Inc. Roanoke County FTA 5310 State Local Revenues Total Funds: her assistance	
State Local Revenues Year Total: Description:  STIP ID: FTA 5310 State Local Revenues Year Total: Description:  STIP ID: FTA 5310 State STIP ID: FTA 5310 State	CORTRAN operating  RAD0002  STAR (Valley Metro).	207 15 430 assistance  Title: Operating Assis New Freedom Programs 85 68 17 9 179 CORTRAN (Roanoke Control of	66 66 66 66 66 66 66 66 66 66 66 66 66	Recipient: 85 68 17 9 179 istance and Local Off	RADAR - UHSTS, 85 68 17 9 179 ice on Aging taxi vouc	JARC State Local Revenues Total Funds: Inc. Roanoke County FTA 5310 State Local Revenues Total Funds: her assistance	
State Local Revenues Year Total: Description:  STIP ID: FTA 5310 State Local Revenues Year Total: Description:	CORTRAN operating  RAD0002  STAR (Valley Metro).	207 15 430 assistance  Title: Operating Assis New Freedom Programe State	66 66 15 147 147 15 147	Recipient: 85 68 17 9 179 istance and Local Off	RADAR - UHSTS, 85 68 17 9 179 ice on Aging taxi vouc	JARC State Local Revenues Total Funds:  Inc. Roanoke County FTA 5310 State Local Revenues Total Funds: her assistance	

# 6.0 Roadway Projects

This section summarizes the TIP roadway projects. An overall map of the TIP projects is shown below. More detailed project information is provided in Appendices A and B.

#### MAP WILL BE INCLUDED IN SECOND DRAFT

The tables below list the TIP projects by locality. Note the following explanations for the project groupings:

Grouped (BR/R/R) = (Bridge Rehabilitation/Replacement/Reconstruction)

Grouped (S/ITS/OI) = (Safety/Intelligent Transportation Systems/Operational Improvements)

Grouped (TE/B/Non-T) = (Transportation Enhancement/Byway/Non-Traditional)

Grouped (Maint. & Syst. Pres.) = (Preventive Maintenance and System Preservation)

Grouped (Maint. Bridges) = (Preventive Maintenance for Bridges)

Grouped (Maint. Traf. & Safety Op) = (Maintenance of Traffic and Safety Operations)

#### 6.1 Bedford County

System	Jurisdiction	UPC	Project	Description	Total Cost	TIP 12-15	TIP 15-18
				FROM: At			
				Franklin/Bedford			
			Rte. 634 - Hardy Ford	County line TO: (Goes			
			Bridge Replacement	with IDS 58885 &			
Grouped (BR/R/R)-Secondary	Bedford	62650	(Smith Mtn. Lake)	58890)	\$8,913,977	no	yes

#### 6.2 Botetourt County

System	Jurisdiction	UPC	Project	Description	Total Cost	TIP 12-15	TIP 15-18
				Rte 81 - NBL Bridge Replace over Rte 11			
Grouped (BR/R/R)-Interstate	Botetourt	97577	Rt 11 Bridge STR# 3212	STR #3212	\$4,622,664	yes	yes
			Rt 11 - Replace structure			ĺ	ŕ
Grouped (BR/R/R)-Primary	Botetourt	77300	over Tinker Creek (STR#1012)	ROUTE 1039 (0.0700 MI)	\$4.666.06E		
Grouped (BIC/IC/IC)-1 Timary	Dotetourt	77300	Rt 11 - Replace structure	ivii)	\$4,666,065	yes	yes
			over Tinker Creek	Bridge Replacement			
Grouped (BR/R/R)-Primary	Botetourt	77302	(STR#1013)	w/o Added Capacity	\$3,992,457	yes	yes
			Rte. 11 - Bridge replacement over				
			Firestone Creek (STR	Bridge Replacement			
Grouped (BR/R/R)-Primary	Botetourt	78329	#1007)	w/o Added Capacity	\$3,341,324	no	yes
			ARRA-C Salem District	0.03 Mi. East of Route			
			Culvert Replacements - Botetourt Co. Child UPC	1532 TO: 0.03 Mi. West of Route 1534			
Grouped (BR/R/R)-Secondary	Botetourt	103930	linked to 103931	(0.0500 MI)	\$80,411	no	yes
			ARRA-C Salem District	0.03 Mi. East of Route	Ψου,	0	,00
			Culvert Replacements -	1532 TO: 0.03 Mi.			
Grouped (BR/R/R)-Secondary	Botetourt	400004	Botetourt Co. Parent UPC linked to 103930	West of Route 1534 (0.0500 MI)	<b>#</b> 4.04.000		
Grouped (BR/R/R)-Secondary	Bolelouri	103931	Rt 738 - Bridge	Bridge replacement	\$181,022	no	yes
			replacement (STR#6142	over Glade Creek w/o			
Grouped (BR/R/R)-Secondary	Botetourt	90086	and 6143)	added capacity	\$5,026,945	yes	yes
			Rt 779 (Catawba Road) - Intersection				
			improvements & Bridge	Reconstruction without			
Grouped (BR/R/R)-Secondary	Botetourt	52803	over Tinker Creek	added capacity	\$8,012,776	yes	yes
			ROUTE 11,220,220A				
			ACCESS MANAGEMENT				
			PROJECT AT I-81 EXIT				
Grouped (S/ITS/OI)-Interstate	Botetourt	75910	150	Relocation	\$46,749,850	yes	yes
			ADDA Datata unt I 04				
			ARRA Botetourt I-81 Undersealing/Paving/Gu	FROM: Rte. 779			
			ardrail Upgrades. Parent	Bridge TO: Rte. 640			
Grouped (S/ITS/OI)-Interstate	Botetourt	92691	UPC linked to 103847.	Bridge (9.6400 MI)	\$18,973,279	yes	yes
			Undersealing/Paving/Gu				
			ardrail upgrades. Child UPC linked to UPC				
			92691. All funding				
			obligated based on	FROM: Rte. 779			
Grouped (S/ITS/OI)-Interstate	Botetourt	103847	current allocations/estimate.	Bridge TO: Rte. 640 Bridge (9.6400 MI)	\$1,400,000	no	voc
Orouped (Orri Oroi)-interstate	Dotetourt	103047	FY13-14 VMS	FROM: NB at MM at	φ1,400,000	no	yes
Grouped (S/ITS/OI)-Interstate	Botetourt	104048	Installation: I-81	147.5 to MM 172.0	\$610,000	no	yes
. , , , , , , , , , , , , , , , , , , ,			-		, , , , , , , , , , , , , , , , , , , ,		,
			BOTETOURT AND				
			ROANOKE CO GREENWAY	FROM: AT AND RTE 76 TO: AT AND RTE			
Grouped (TE/B/Non-T)-Miscellaneous	Botetourt	105021	CONNECTIVITY STUDY		\$85,000	no	yes
		100021			Ψ00,000	110	yes

# 6.3 Montgomery County

No projects are currently listed in the TIP for the portion of Montgomery County in the Roanoke Valley urbanized area.

# 6.4 Roanoke County

System	Jurisdiction	UPC	Project	Description	Total Cost	TIP 12-15	TIP 15-18
Interstate	Roanoke Co.	90056	Pt 72 Partial PE only	I-73 - Roanoke County	\$400 40E 004	1/00	
		80056	Rte I-81 NBL Bridge Replace. over Rte 581 SW & NW	FROM: Route 81 NBL Bridge Replacement Str. #2018 TO: over Route	\$423,485,834	_	yes
Grouped (BR/R/R)-Interstate	Roanoke Co.	97560	RTE 81 SBL - Bridge Replace over Rte. 112 Wildwood	581 NW & SW Ramps FROM: south of Route 112 Wildwood Bridge TO: north of Route 112	\$10,497,749	yes	yes
Grouped (BR/R/R)-Interstate	Roanoke Co.	97576	STR#14865 I-81 NBL - Bridge Replacement over	Wildwood Bridge FROM: south of bridge over Rte 642 Alleghany Drive TO: north of bridge	\$6,256,011	yes	yes
Grouped (BR/R/R)-Interstate	Roanoke Co.	97578	Rte. 642 Alleghany STR# 14867 Rt 116 - Bridge	over Rte 642 Alleghany Drive	\$3,504,624	no	yes
Grouped (BR/R/R)-Primary	Roanoke Co.	77305	replacement over Back Creek Rt 220 - Bridge over Back Creek -	0.10 mile north Rt 939 (0.24 mi) FROM: 4.45 mi Rt 419 TO: 3.68 mi Franklin	\$5,895,838	yes	yes
Grouped (BR/R/R)-Primary	Roanoke Co.	82193	STR#1039	County Line	\$12,985,497	yes	yes
Grouped (BR/R/R)-Primary	Roanoke Co.	94726	Bridge Replacement - Route 221 over Martins Creek	0.01 mi. S Int. Rte. 696	\$3,726,138	no	yes
			Rte. 779 - Approaches & Bridge over branch of	FROM: 0.09 mi. West Rte. 320 TO: 0.08 mi.			
Grouped (BR/R/R)-Secondary	Roanoke Co.	17221	Catawba Creek I-81 Exit 140 Park 'N	East Rte. 320 (0.1670 mi.)	\$2,195,884	no	yes
Grouped (S/ITS/OI)-Interstate	Roanoke Co.	99542	Ride Facility Expansion	FROM: Exit 140 TO: off Rte. 1150 Edgebrook Rd.	\$1,608,244	no	yes
Grouped (S/ITS/OI)-Interstate	Roanoke Co.	104047	I-81 FY13-14 Fiber Redundancy Connection	FROM: Exit 140 TO: Exit 141 (1.0000 mi.)	\$46,679	no	yes
Grouped (S/ITS/OI)-Interstate	Roanoke Co.	100660	RTE 220A - Install Flashing Beacons on signs Rt 220 (Franklin	FROM: Alt Rte 220 (Cloverdale Rd) TO: US 460 (Challenger Avenue NE)	\$50,564	no	yes
Grouped (S/ITS/OI)-Primary	Roanoke Co.	98386	Road) Replace signal at Wal-mart	Intersection of Rt.220 and Wal-mart	\$332,336	yes	yes
Grouped (S/ITS/OI)-Primary	Roanoke Co.	98390	RTE 221 Signal Upgrade at RTE 682 Rt 1662 (McVitty Rd.)	FROM: Route 221 TO: Route 682	\$322,950	no	yes
Crouped (S/TS/OI) Secondary	Reanalta Ca	45407	- Rt. 1662 - Reconstruction & Replace bridge over	FROM: Int. of Rt 1663 TO: Intersection of Rt 419	044 007 000		
Grouped (S/ITS/OI)-Secondary	Roanoke Co.	15187	Mud Lick Creek  RTE 1663 -  RECONSTRUCT;  DRAINAGE  STRUCT/BRANCH	(0.468 mi)  FROM: SOUTH INT.  ROUTE 221 TO: INT. OF	\$14,207,299	yes	yes
Grouped (S/ITS/OI)-Secondary	Roanoke Co.	15188	MUD LICK CK  Rt 688 (Cotton Hill	ROUTE 1662 (0.283 MI) FROM: 0.09 mi south Rt 221 TO: 0.15 mi south Rt.	\$2,869,476	no	yes
Grouped (S/ITS/OI)-Secondary	Roanoke Co.	15190	Rd.) - Reconstruction	934 (0.61 mi)	\$7,128,818	yes	yes
Grouped (TE/B/Non-T)-Enhancement	Roanoke Co.	91191	RNKE RIVER GRNWY - CITY OF ROANOKE TO BLUE RIDGE PARKWAY	FROM: City of Roanoke Limit TO: Blue Ridge Parkway/Explore Park	\$6,824,090	yes	yes
Grouped (TE/B/Non-T)-Enhancement	Roanoke Co.	97171	ROANOKE CO, ROANOKE RIVER GRNWAY, GREEN HILLL PK TO MILL LN	Landscaping and Beautification	\$6,489,926	yes	yes
Grouped (TE/B/Non-T)-Enhancement	Roanoke Co.	103495	Low Water Bridge for HRB Trail. Child project linked to UPC 17578	Near Int. Rtes. 419 and 311.	\$287,977	no	yes
			Roanoke Co., Plantation Road Streetscape	FROM: Interstate 81 TO: Williamson Road (Route			
Grouped (TE/B/Non-T)-Enhancement	Roanoke Co.	103607	Roanoke River Parkway	11) (0.9500 MI) FROM: Blue Ridge Parkway (0.24 Mi N Rte. 618 Underpass) TO: 1.80	\$5,297,128	no	yes
Grouped (TE/B/Non-T)-Primary	Roanoke Co.	99143	Environmental Remediation	Mi. E. Blue Ridge Parkway (1.8000 MI)	\$150,000	no	yes

# 6.5 City of Roanoke

System	Jurisdiction	UPC	Project	Description	Total Cost	TIP 12-15	TIP 15-18
Interstate	City of Roanoke	16595	Rt 581 - Valley View Interchange Phase II	Reconstruction with added capacity	\$63,909,490	yes	yes
Urban	City of Roanoke	688	13th Street and Hollins Road	Reconstruction with added capacity FROM: Exit Ramps	\$56,523,233	yes	yes
Grouped (S/ITS/OI)-Interstate	City of Roanoke	94089	ARRA Rt 581 - at Elm Ave. (Design-Build) Parent UPC linked to UPC 97231	accessing Elm Ave. TO: 0.016 Mi.W. WilliamsonRd 0.045 Mi. E. 4TH ST., SE ON ELM AVE (0.2240 MI)	\$19,446,796	yes	yes
			ARRA Rt 581 - at Elm Ave. (Design-Build) Child	FROM: Exit Ramps accessing Elm Ave. TO: 0.016 Mi.W.WilliamsonRd	, ,, ,, ,,		
Grouped (S/ITS/OI)-Interstate	City of Roanoke	97231	UPC linked to UPC 94089 RTE 460 - Upgrade Traffic Signal at 13th	SE ON ELM AVE (0.2240 MI)	\$3,443,137	no	yes
Grouped (S/ITS/OI)-Primary	City of Roanoke	100659	•	TO: 13th Street	\$344,993	no	yes
			RTE. U000 - CORRIDOR IMPROVEMENTS ON				
Grouped (S/ITS/OI)-Urban	City of Roanoke	80558	HERSHBERGER ROAD	· · · · · · · · · · · · · · · · · · ·	\$1,175,425	yes	yes
Grouped (S/ITS/OI)-Urban	City of Roanoke	80561	Develop Orange Avenue to Urban 6 Lanes - PE Only US 460 (Orange Ave.) -	FROM: 0.006 MI. W. INT. 11TH ST., N.E. TO: 0.232 MI. E. INT. GUS W. NICKS BLVD., N.E. FROM: US460 @ Blue	\$49,527,479	yes	yes
Grouped (S/ITS/OI)-Urban	City of Roanoke	95178	US 460/Blue Hills E/WB LT lanes and signal	HillsDr & TO: Mexico Way (0.2500 MI) FROM: 0.021 Mi. West	\$438,900	yes	yes
Grouped (S/ITS/OI)-Urban	City of Roanoke	71741	Riverland Road - Intersection Improvement	of Int. with Garden City Blvd. TO: 0.161 Mi. East of Int. with	\$7,991,814	yes	yes
Crowned (C/ITC/Ol) Missellanesus	City of Donnals	400050	Garden City ES -	-Mountain Road TO: lvywood Street (0.4200 MI)	<b>A</b> 4 050 000		
Grouped (S/ITS/OI)-Miscellaneous  Grouped (S/ITS/OI)-Miscellaneous	City of Roanoke		Sidewalks, etc.  Downtown Roanoke Signal Coordination	FROM: Roanoke TO: Roanoke FROM: Various	\$1,050,000 \$1,500,000		yes
Grouped (S/ITS/OI)-Miscellaneous	City of Roanoke	105022	Street resurfacing in various vital arterials	TO: Various (4.4100 mi.)	\$3,500,000	no	yes
Crouned (TE/D/Non T) Enhancement	City of Rospoko	402245	RR Grnwy-Bike/Ped b/t Vic Thomas/Ghent Hill Parks. Child UPC linked		ΦO		
Grouped (TE/B/Non-T)-Enhancement	City of Roanoke	103345	to UPC 72180  Virginian Railway Station Restoration Phase 2. Child UPC linked to UPC	Park (0.2500 MI)	\$0	no	yes
Grouped (TE/B/Non-T)-Enhancement	City of Roanoke	103592	78217 City of Roanoke -	Historic Preservation WITHIN THE CITY OF	\$500,000	no	yes
Grouped (TE/B/Non-T)-Urban	City of Roanoke	72180	Roanoke River Greenway REHABILITATION OF	ROANOKE LIMITS (0.0000 MI)	\$2,953,449	yes	yes
Grouped (TE/B/Non-T)-Primary	City of Roanoke	78217	VIRGINIAN RAILWAY STATION. Parent UPC link to UPC 103592	Historic Preservation	\$760,000	no	yes
			ROANOKE RIVER GREENWAY (Aerial Way Dr to Salem) - FY13	FROM: Aerial Way Drive TO: SALEM CITY LIMITS (1.0000	. ,		
Grouped (TE/B/Non-T)-Miscellaneous	City of Roanoke	102769	RS Downtown Roanoke	MI)	\$5,863,800	no	yes
Grouped (TE/B/Non-T)-Miscellaneous	City of Roanoke	105015	Multimodal Transportation Study Tinker Creek Greenway	FROM: Roanoke TO: Roanoke FROM: Roanoke	\$300,000	no	yes
Grouped (TE/B/Non-T)-Miscellaneous	City of Roanoke	105020	Corridor Planning Study	TO: Roanoke	\$250,000	no	yes

# 6.6 City of Salem

System	Jurisdiction	UPC	Project	Description	<b>Total Cost</b>	TIP 12-15	TIP 15-18
Urban	City of Salem	52076	Rt 11 - Apperson Dr - Intersection Improvements	At Route 419 (Electric Road) 0.3000 mi.	\$36,569,924	ves	yes
Grouped (BR/R/R)-Urban	City of Salem	78751	Rt 11 (Colorado St.) Bridge replacement	Colorado Street over Roanoke River	\$4,657,075		yes
Grouped (S/ITS/OI)-Primary	City of Salem	100656	Construct sidewalk on west side of Route 419	FROM: Rotary Park TO: City Limits (0.4300 mi.)	\$543,201	no	yes
Grouped (S/ITS/OI)-Urban	City of Salem	8753	RTE 460 - WIDEN TO 3 LANES WITH CURB & SIDEWALK	Reconstruction without added capacity	\$38,217,193	yes	yes
Grouped (S/ITS/OI)-Urban	City of Salem	97199	Safe Routes to School Project - Lewis MS - Sidewalks	FROM: 4th and S. College Avenue TO: 4th and Delaware St. (0.1090 mi.)	\$56,989	yes	yes
Grouped (TE/B/Non-T)-Enhancement	City of Salem	101838	Bridge on Phase 3A_City of Salem Roanoke River Greenway. Child project linked to UPC 56409	FROM: approximately 1200' E. Mill Lane TO: Eddy St.	\$0	no	yes
Grouped (TE/B/Non-T)-Urban	City of Salem	56409	Construction of 7 mile bicycle/pedestrian. Parent UPC linked to Child UPCs 101838 & 105206.	FROM: Western limits of Green Hill Park, Roanoke County TO: Eastern corporate limits of City of Salem (7.0000 MI)	\$1,950,763	yes	yes
Grouped (TE/B/Non-T)-Urban	City of Salem	00.00	Mason Creek Greenway 5 mile bicycle/pedestrian trail	FROM: Roanoke Boulevard TO:	\$1,242,625		yes
Grouped (TE/B/Non-T)-Urban	City of Salem	105206	Apperson Dr Rte. 11 Bridge - Sidewalk Expansion (Ph 4 RRG). Child UPC linked to UPC 56409	FROM: East Riverside Drive TO: Electric	\$657,000		yes

# 6.7 Town of Vinton

System	Jurisdiction	UPC	Project	Description	<b>Total Cost</b>	TIP 12-15	TIP 15-18
			Danlaga Bridges and	FROM: 0.098 Miles			
			Replace Bridges and Approaches over Glade	West of 5th St. TO: 0.052 Miles East of 5th			
Grouped (BR/R/R)-Urban	Town of Vinton	76677	Creek	St.	\$3,428,077	yes	yes
			RTE. U000 - WALNUT				
			AVE. INT.	Walnut Avenue and 8th			
O = = = = = = (O/ITO/OI)	T	00400	IMPROVEMENT AT	Street Intersection	00 00 1 00 1		
Grouped (S/ITS/OI)-Urban	Town of Vinton	93160	8TH ST.	improvements	\$2,334,931	yes	yes
			Rte.U000 - Walnut Ave				
			Ph. I - SW, Stripe,				
			Xwalks & Landscape.				
			Child UPC linked to	FROM: 5th St. TO: W.			
Grouped (S/ITS/OI)-Urban	Town of Vinton	105213	93160.	Lee Ave.	\$100,000	no	yes
			Glade/Tinker Creek	From: Vinton			
Grouped (TE/B/Non-T)-Miscellaneous	Town of Vinton	105017	Greenway Bridge	To: Vinton	\$1,800,000	no	yes

# 6.8 Salem District-wide

System	Jurisdiction	UPC	Project	Description	<b>Total Cost</b>	TIP 12-15	TIP 15-18
				FROM: ROANOKE			
			RTE 73 - PROPOSED	TO: NORTH			
	Salem District-		CORRIDOR LOCATION				
Interstate	wide	16596	ALIGNMENT - PE ONLY	LINE	\$10,000,000	yes	yes
			ARRA Salem District				
			2009 Design Build-				
	Salem District-		Culverts (Waiting	FROM: District-wide			
Grouped (BR/R/R)-Secondary	wide	92700	financial closure)	TO: District-wide	\$103,357	yes	yes
				FROM: Interstate 81			
	0 1 5:		FY13 Marking Task #5 -	(MM 87.4 - 174.3) TO:			
O	Salem District-		Salem District I-81 & I-	Interstate 77 (MM 0 -			
Grouped (S/ITS/OI)-Interstate	wide	103689	//	24.3)	\$143,826	no	yes
	O-law District		LOA Deversed	FROM: Various			
Crowned (C/ITC/OI) Interested	Salem District-	400000	I-81 Pavement	TO: Various	<b>#0.040.040</b>		
Grouped (S/ITS/OI)-Interstate	wide	103828	Rehabilitation	(6.6600 mi.)	\$9,312,213	no	yes
	Salem District-			FROM: Interstate 77			
Grouped (S/ITS/OI)-Interstate	wide	104046	15 Replace Signs	TO: Interstate 81	\$792,587	no	yes
				FROM: various routes			
			VARIOUS RTES Install	districtwide TO:			
	Salem District-		Flashing Yellow Arrows	various routes			
Grouped (S/ITS/OI)-Miscellaneous	wide	104672	District-wide	districtwide	\$512,000	no	yes
			Impacts of Freight				
	Salem District-			FROM: Roanoke TO:			
Grouped (TE/B/Non-T)-Rail	wide	105014	& Econ-Study	Roanoke	\$200,000	no	yes

# 6.9 Statewide

No projects are currently listed in the TIP for Statewide projects located partially within the Roanoke Valley urbanized area.

# **APPENDIX A - Grouped Projects**

MPO TIP Report 4/4/2014 10:45:36 AM

# **Roanoke MPO**

**Project Groupings** 

ROUT	E/STREET				TOTAL COST	\$102,088,888
	FUND SOURCE	MATCH	FY15	FY16	FY17	FY18
PE	Federal - AC CONVER	SION \$0	\$479,766	\$0	\$0	\$0
	Federal - BR	\$5,484	\$21,934	\$0	\$0	\$0
	Federal - HSIP	\$0	\$164,037	\$0	\$0	\$0
PE TO	TAL	\$5,484	\$665,737	\$0	\$0	\$0
PE AC	Federal - AC	\$0	\$1,186,812	\$0	\$0	\$0
₹W	Federal - ARRA	\$0	(\$35,801)	\$0	\$0	\$0
	Federal - BR	\$7,257	\$942,358	\$0	\$0	\$0
	Federal - HSIP	\$0	\$417,473	\$0	\$0	\$0
	Federal - STP/F	\$81,907	\$185,231	\$0	\$0	\$0
RW TO	TAL	\$89,163	\$1,509,261	\$0	\$0	\$0
RW AG	Federal - AC	\$0	\$2,973	\$0	\$0	\$0
CN	Federal - AC CONVER	SION \$0	\$658,071	\$0	\$6,866,882	\$0
	Federal - BR	\$17,503	\$38,273	\$4,414,549	\$31,899	\$0
	Federal - EB	\$0	\$0	\$590,444	\$0	\$0
	Federal - HSIP		\$2,035,592	\$0	\$0	\$0
	Federal - NHPP	\$0	\$0	\$9,625,885	\$4,386,052	\$0
	Federal - STP/F	\$44,475	\$104,335	\$414,486	\$1,683,170	\$0
	Federal - STP/R	(\$127)	(\$509)	\$0	\$0	\$0
	Other	\$0	(\$113,959)	\$0	\$0	\$0
CN TO	TAL	\$61,851	\$2,721,803	\$15,045,364	\$12,968,003	\$0
CN AC	Federal - AC	\$45,317	\$9,462,383	\$29,058,770	\$0	\$(

# **Roanoke MPO**

**Project Groupings** 

ROUTE	E/STREET				TOTAL COST	\$187,981,12
	FUND SOURCE	MATCH	FY15	FY16	FY17	FY18
PE	Federal - AC CONVERSION	\$81,025	\$0	\$0	\$0	\$324,10
	Federal - HSIP	(\$7,753)	(\$69,777)	\$0	\$0	\$
	Federal - RSTP	\$60,000	\$0	\$0	\$240,000	\$
	Federal - STP/F	\$35,632	\$142,528	\$0	\$0	\$
	Federal - STP/HES	\$1,017	\$9,157	\$0	\$0	\$
	Federal - STP/SRS	\$0	\$277,829	\$0	\$0	\$
	Federal - STP/SU	(\$97,844)	(\$396,786)	\$0	\$0	\$
	Other	\$0	(\$103,596)	\$0	\$0	\$
PE TO	TAL	\$72,078	(\$140,645)	\$0	\$240,000	\$324,10
PE AC	Federal - AC	\$81,025	\$4,708,372	\$0	\$0	\$
RW	Federal - AC CONVERSION	\$145,420	\$0	\$154,710	\$193,244	\$233,72
	Federal - BR	(\$256)	(\$1,023)	\$0	\$0	\$
	Federal - EB	\$126,152	\$0	\$504,606	\$0	\$
	Federal - RSTP	\$104,400	\$0	\$0	\$417,600	\$
	Federal - STP/F	\$666,643	\$47,010	\$2,666,570	\$0	\$
	Federal - STP/SU	(\$8,099)	(\$32,396)	\$0	\$0	\$
RW TC	OTAL	\$1,034,259	\$13,591	\$3,325,886	\$610,844	\$233,72
RW AC	Federal - AC	\$145,420	\$6,163,509	\$0	\$0	\$
CN	Federal - AC CONVERSION	\$140,865	\$329,008	\$3,049,323	\$252,787	\$
	Federal - ARRA	\$0	(\$3,522,007)	\$0	\$0	\$
	Federal - EB	\$26,598	\$106,393	\$0	\$0	\$
	Federal - HSIP	\$45,531	\$893,105	\$0	\$0	\$
	Federal - IM	\$19,729	\$177,563	\$0	\$0	\$
	Federal - NH	\$70,542	\$282,166	\$0	\$0	\$
	Federal - NHPP	(\$16,141)	(\$64,562)	\$0	\$0	\$
	Federal - RSTP	\$1,570,310	\$0	\$80,000	\$1,157,936	\$5,043,30
	Federal - STP/F	\$217,022	\$868,086	\$0	\$0	\$
	Federal - STP/HES	\$31,296	\$281,664	\$0	\$0	\$
	Federal - STP/R	(\$100,686)	(\$402,742)	\$0	\$0	\$
	Federal - STP/SRS	\$0	\$167,073	\$0	\$0	\$
CN TO	TAL	\$2,005,066	(\$884,253)	\$3,129,323	\$1,410,723	\$5,043,30
CN AC	Federal - AC	\$126,394	\$3,745,715	\$0	\$0	\$

GROU	PING Construction : T	ransportation Enhanceme	nt/Byway/Non-Tradition	onal		
ROUTE	E/STREET				TOTAL COST	\$35,611,758
	FUND SOURCE	MATCH	FY15	FY16	FY17	FY18
PE	Federal - AC CONVERSION	\$73,000	\$292,000	\$0	\$0	\$0
	Federal - DEMO	(\$92,307)	(\$579,279)	\$0	\$0	\$0
	Federal - RSTP	\$155,500	\$274,000	\$80,000	\$0	\$268,000
	Federal - STP/EN	(\$120,310)	(\$481,240)	\$0	\$0	\$0
	Other	\$0	(\$333,558)	\$0	\$0	\$0
PE TO	ΓAL	\$15,883	(\$828,077)	\$80,000	\$0	\$268,000
PE AC	Federal - AC	\$0	\$345,000	\$0	\$0	\$0
RW	Federal - RSTP	\$209,560	\$718,240	\$0	\$120,000	\$0
	Federal - STP/F	\$3,000	\$12,000	\$0	\$0	\$0
	Federal - TAP/F	\$51,134	\$204,537	\$0	\$0	\$0
RW TO	TAL	\$263,694	\$934,777	\$0	\$120,000	\$0
CN	Federal - AC CONVERSION	\$219,133	\$876,531	\$0	\$0	\$0
	Federal - DEMO	\$92,307	\$369,227	\$0	\$0	\$0
	Federal - RSTP	\$2,758,721	\$1,690,608	\$5,813,235	\$3,531,040	\$0
	Federal - STP/EN	(\$22,595)	(\$90,379)	\$0	\$0	\$0
	Federal - TAP/F	\$169,106	\$76,000	\$600,425	\$0	\$0
CN TO	TAL	\$3,216,672	\$2,921,987	\$6,413,660	\$3,531,040	\$0
CN AC	Federal - AC	\$0	\$4,518,060	\$576,654	\$2,655,000	\$0
MPO N	ote					

MPO TIP Report 4/4/2014 10:45:36 AM

# **Roanoke MPO**

# **Project Groupings**

GROL	JPING	Maintenance : Preve	intenance : Preventive Maintenance and System Preservation						
PROG	RAM NOTE	Funding identified to	ng identified to be obligated districtwide as projects are identified.						
ROUT	E/STREET		TOTAL COST						
	FUND SOU	RCE	MATCH	FY15	FY16	FY17	FY18		
CN	Federal - ST	P/F		\$12,220,958	\$7,571,606	\$5,786,916		\$6,993,405	
MPO I	Note								

GRO	UPING	Maintenance : Preve	entive Maintenance for	r Bridges			
PROC	GRAM NOTE	Funding identified to	be obligated districtw	ide as projects are ide	entified.		
ROUT	TE/STREET				TOTAL COST		
	FUND SOU	RCE	MATCH	FY15	FY16	FY17	FY18
CN	Federal - BF	२		\$1,753,772	\$1,753,772	\$1,753,772	\$1,753,772
	Federal - ST	ΓP/F		\$2,289,791	\$5,332,575	\$4,747,767	\$5,064,173
CN TOTAL				\$4,043,563	\$7,086,347	\$6,501,539	\$6,817,945
MPO	Note						

GROU	JPING	Maintenance : Traffic	aintenance : Traffic and Safety Operations						
PROG	GRAM NOTE	Funding identified to	nding identified to be obligated districtwide as projects are identified.						
ROUT	TE/STREET		TOTAL COST						
	FUND SOU	RCE	MATCH	FY15	FY16	FY17	FY18		
CN	Federal - ST	P/F		\$2,332,126	\$2,909,645	\$2,669,524		\$2,799,440	
MPO	Note								

# Appendix A

# Projects by Grouping

System	UPC	Jurisdiction / Name / Description	Street (Route)	Estimate
Interstate	97577	Botetourt County	0081	\$4,622,664
		Rte 81 - NBL Bridge Replace over Rte	11 STR #3212	
		FROM: 4.11 Mi. Rte. 614 TO: 1.23 Mi.	Rockbridge Co. Line	
Interstate	97560	Roanoke County	0081	\$10,497,749
		Rte I-81 NBL Bridge Replace. over Rte	581 SW & NW Ramps	
		FROM: Route 81 NBL Bridge Replacer	ment Str. #2018 TO: over Route 581 NW & SW Ramps	
Interstate	97576	Roanoke County	0081	\$6,256,011
		RTE 81 SBL - Bridge Replace over Rte	e. 112 Wildwood STR#14865	
		FROM: south of Route 112 Wildwood E	Bridge TO: north of Route 112 Wildwood Bridge	
Interstate	97578	Roanoke County	0081	\$3,504,624
		RTE 81 NBL - Bridge Replace over Rte	e 642 Alleghany STR#14867	
		FROM: south of bridge over Rte 642 Al	lleghany Drive TO: north of bridge over Rte 642 Alleghany Drive	
Primary	77300	Botetourt County	0011	\$4,666,065
		RTE 11 - REPLACE STRUCTURE OV	ER TINKER CREEK (STR#1012)	
		0.15 MILE EAST ROUTE 1039 (0.070	0 MI)	
Primary	77302	Botetourt County	0011	\$3,992,457
		RTE 11 - REPLACE STRUCTURE OV	ER TINKER CREEK (STR# 1013)	
		0.38 MILE EAST ROUTE 822 (0.0800	MI)	
Primary	78329	Botetourt County	LEE HIGHWAY (0011)	\$3,341,324
		RTE. 11 - BRIDGE REPLACE. OVER	FIRESTONE CREEK (STR.#1007)	
		FROM: 4.41 Mi. North of Troutville TO:	(0.89 Mi. N. Rte. 640 North) (0.1370 MI)	
Primary	77305	Roanoke County	0116	\$5,895,838
		RTE 116 - BRIDGE REPLACEMENT C	OVER BACK CREEK	
		0.10 MILE NORTH ROUTE 939		
Primary	103210	Botetourt County	0220	\$10,000,997
		RTE. 220 Corridor - Replace 6 Narrow	Structures	
		FROM: Rte. 870 (north of Eagle Rock)	TO: Alleghany Co. Line (12.1000 MI)	

# Appendix A

#### Projects by Grouping

Primary	82193	Roanoke County 0220	\$12,985,497
		ROUTE 220 - BRIDGE OVER BACK CREEK - STRUCTURE #1039	
		FROM: 4.45 MI ROUTE 419 TO: 3.68 MI FRANKLIN COUNTY LINE	
Primary	94726	Roanoke County 0221	\$3,726,138
		BRIDGE REPLACEMENT - RTE. 221 OVER MARTINS CREEK	
		0.01 mi S. Int Rte 696	
Secondary	62650	Bedford County HARDY FORD BRIDGE (0634)	\$8,913,977
		RTE 634 - HARDY FORD BRDG REPLACEMENT (SMITH MOUNTAIN LAKE)	
		FROM: AT FRANKLIN/BEDFORD COUNTY LINE TO: (GOES WITH IDS 58885 & 58890)	
Secondary	103930	Botetourt County 1533	\$80,411
		ARRA-C Salem District Culvert Replacements - Botetourt Co.	
		FROM: 0.03 Mi. East of Route 1532 TO: 0.03 Mi. West of Route 1534 (0.0500 MI)	
		Child UPC linked to UPC 103931	
Secondary	103931	Botetourt County 1533	\$181,022
		ARRA Salem District Culvert Replacements - Botetourt Co.	
		FROM: 0.03 Mi. East of Rte. 1532 TO: 0.03 Mi. West of Rte. 1534 (0.0500 MI)	
		Parent UPC linked to 103930	
Secondary	52803	Botetourt County CATAWBA RD (0779)	\$8,012,776
		RTE 779 - INT IMPROVEMENTS & BRIDGE OVER AMSTERDAM CREEK	
		FROM: 0.169 MILE EAST ROUTE 672 EAST TO: 0.236 MILE WEST ROUTE 672 EAST (0.4213 MI)	
Secondary	90086	Botetourt County WEBSTER ROAD (0738)	\$5,026,945
		RTE. 738 - BRIDGE REPLACEMENT (STRS. 6142 & 6143)	
		FROM: Intersection Rte. 460 TO: 0.339 Mile East of Intersection 460 (0.3390 MI)	
Secondary	17221	Roanoke County CATAWBA CREEK RD (0779)	\$2,195,884
		RTE 779 - APPROACHES & BRIDGE OVER BRANCH OF CATAWBA CREEK	
		FROM: 0.09 MILE WEST ROUTE 320 TO: 0.08 MILE EAST ROUTE 320 (0.1670 MI)	
Secondary	92700	Salem District-wide 0000	\$103,357
		ARRA Salem District 2009 Design Build - Culverts	
		FROM: Districtwide TO: Districtwide	
		Waiting Financial Closure	

# Appendix A

# Projects by Grouping

Urban	78751	Salem	0011	\$4,657,075	
		RTE 11 (Colorado St.) Bridge Replacement over Roanoke River			
		COLORADO STREE	T OVER ROANOKE RIVER		
Urban	76677	Vinton	WALNUT AVENUE (U000)	\$3,428,077	
		replace bridge and approaches over Glade Creek			
		FROM: 0.098 Miles West of 5th St. TO: 0.052 Miles East of 5th St. (0.1500 MI)			

Construction : Bridge Rehabilitation/Replacement/Reconstruction Total

\$102,088,888

#### **Construction : Safety/ITS/Operational Improvements**

System	UPC	Jurisdiction / Name / Description	Street (Route)	Estimate
Interstate	92691	Botetourt County	0081	\$18,973,279
		ARRA Botetourt I-81 Undersealing/Pav	ring/Guardrail Upgrades	
		FROM: Rte. 779 Bridge TO: Rte. 640 E	Bridge (9.6400 MI)	
		Parent UPC linked to UPC 103847		
Interstate	103847	Botetourt County	0081	\$1,400,000
		ARRA-C Botetourt I-81 Undersealing/P	Paving/Guardrail Upgrades	
		FROM: Rte 779 Bridge TO: Rte 460 bri	idge (9.6400 MI)	
		Child UPC linked to UPC 92691. All fu	inding obligated based on current allocations/estimate	
Interstate	104048	Botetourt County	0081	\$610,000
		FY13-14 VMS Installation: Interstate 8	1	
		FROM: NB at MM 147.5 TO: SB at MM	1 172.0	
Interstate	99542	Roanoke County	0081	\$1,608,244
		RTE. 81 - EXIT 140 Park 'N Ride Facili	ity Expansion	
		FROM: Exit 140 TO: off Rte. 1150 Edg	ebrook Rd.	
Interstate	104047	Roanoke County	INTERSTATE 81 (0081)	\$46,679
		I81 FY13-14 FIBER REDUNDANCY C	ONNECTION	
		FROM: Exit 140 TO: Exit 141 (1.0000	MI)	
		All funding obligated based on current	allocations/estimate	
Interstate	103828	Salem District-wide	INTERSTATE 81 (0081)	\$9,312,213
		I81 Pavement Rehabilitation		
		FROM: VARIOUS TO: VARIOUS (6.66	600 MI)	

# Appendix A

#### Projects by Grouping

Interstate	104046	Salem District-wide INTERSTATE 77 (0081)	\$792,587
		RTES. 177 & 181 - FY14-15 REPLACE SIGNS	
		FROM: Interstate 77 TO: Interstate 81	
Interstate	94089	Roanoke 0581	\$19,446,796
		ARRA RTE. 581 - at Elm Ave. (Design-Build)	
		FROM: Exit Ramps accessing Elm Ave. TO: 0.016 Mi.W.WilliamsonRd0.045 Mi. E. 4TH ST., SE ON Parent UPC linked to UPC 97231	ELM AVE (0.2240 MI)
Interstate	97231	Roanoke 0581	\$3,443,137
		ARRA - C RTE. 581 - AT ELM AVE (DESIGN BUILD)	
		FROM: Exit Ramps accessing Elm Ave. TO: 0.016 Mi W WilliamsonRd0.045 MI. E 4th St., SE on Eln	n Ave. (0.2240 MI)
		Child UPC linked to 94089. All funding obligated based on current allocations/estimate	
Interstate	103689	Salem District-wide VARI	\$143,826
		FY13 Marking Task #5 - Salem District I81 & I77	
		FROM: Interstate 81 (MM 87.4 - 174.3) TO: Interstate 77 (MM 0 - 24.3)	
		All funding obligated based on current allocations/estimate	
Miscellaneous	102856	Roanoke GARDEN CITY BOULEVARD (0000)	\$1,050,000
		City of Roanoke - SRTS - Garden City ES - Sidewalks etc.	
		FROM: Yellow Mountain Road TO: Ivywood Street (0.4200 MI)	
Miscellaneous	105019	Roanoke VARIOUS (0000)	\$1,500,000
		Downtown Roanoke Signal Coordination	
		FROM: Roanoke TO: Roanoke	
Miscellaneous	105022	Roanoke VARIOUS (9999)	\$3,500,000
		STREET RESURFACING IN VARIOUS VITAL ARTERIALS	
		FROM: VARIOUS TO: VARIOUS (4.4100 MI)	
Miscellaneous	104672	Salem District-wide VARI	\$512,000
		VARI. RTES Install Flashing Yellow Arrows Districtiwde	
		FROM: various routes districtwide TO: various routes districtwide	
Primary	98386	Roanoke County FRANKLIN ROAD (0220)	\$332,336
		RTE. 220 - Replace Signal at Wal-mart	
		FROM: intersection of TO: Rte. 220 and Wal-mart	

# Appendix A

#### Projects by Grouping

Primary	100660	Roanoke County ALT RTE 220 (CLOVERDALE RD) (0220)	\$50,564
		RTE 220A - Install Flashing Beacons on signs	
		FROM: Alt Rte 220 (Cloverdale Rd) TO: US 460 (Challenger Avenue NE)	
Primary	98390	Roanoke County ROUTE 221 (0221)	\$322,950
		RTE 221 Signal Upgrade at RTE 682	
		FROM: Route 221 TO: Route 682	
Primary	100656	Salem ROUTE 419 (0419)	\$543,201
		Construct sidewalk on west side of Route 419	
		FROM: Rotary Park TO: City Limits (0.4300 MI)	
Primary	100659	Roanoke ROUTE 460 (0460)	\$344,993
		RTE 460 - Upgrade Traffic Signal at 13th Street	
		FROM: Route 460 TO: 13th Street	
Secondary	15190	Roanoke County COTTON HILL RD (0688)	\$7,128,818
		RTE 688 - RECONSTRUCTION	
		RTE 000 - RECONSTRUCTION	
		FROM: 0.056 MILE SOUTH ROUTE 221 TO: 0.105 MILE SOUTH ROUTE 934 (0.6566 MI)	
Secondary	15187		\$14,207,299
Secondary	15187	FROM: 0.056 MILE SOUTH ROUTE 221 TO: 0.105 MILE SOUTH ROUTE 934 (0.6566 MI)	\$14,207,299
Secondary	15187	FROM: 0.056 MILE SOUTH ROUTE 221 TO: 0.105 MILE SOUTH ROUTE 934 (0.6566 MI)  Roanoke County MCVITTY ROAD (1662)  RTE 1662 - RECONSTRUCTION & REPLACE BRIDGE OVER MUD LICK CK  FROM: INT. OF ROUTE 1663 TO: INT. OF ROUTE 419 (0.4680 MI)	\$14,207,299
·		FROM: 0.056 MILE SOUTH ROUTE 221 TO: 0.105 MILE SOUTH ROUTE 934 (0.6566 MI)  Roanoke County MCVITTY ROAD (1662)  RTE 1662 - RECONSTRUCTION & REPLACE BRIDGE OVER MUD LICK CK  FROM: INT. OF ROUTE 1663 TO: INT. OF ROUTE 419 (0.4680 MI)  All funding obligated based on current allocations/estimate	
Secondary	15187 15188	Roanoke County  MCVITTY ROAD (1662)  RTE 1662 - RECONSTRUCTION & REPLACE BRIDGE OVER MUD LICK CK  FROM: INT. OF ROUTE 1663 TO: INT. OF ROUTE 419 (0.4680 MI)  All funding obligated based on current allocations/estimate  Roanoke County  OLD CAVE SPR LN (1663)	\$14,207,299 \$2,869,476
·		FROM: 0.056 MILE SOUTH ROUTE 221 TO: 0.105 MILE SOUTH ROUTE 934 (0.6566 MI)  Roanoke County MCVITTY ROAD (1662)  RTE 1662 - RECONSTRUCTION & REPLACE BRIDGE OVER MUD LICK CK  FROM: INT. OF ROUTE 1663 TO: INT. OF ROUTE 419 (0.4680 MI)  All funding obligated based on current allocations/estimate  Roanoke County OLD CAVE SPR LN (1663)  RTE 1663 - RECONSTRUCT; DRAINAGE STRUCT/BRANCH MUD LICK CK	
·		Roanoke County  MCVITTY ROAD (1662)  RTE 1662 - RECONSTRUCTION & REPLACE BRIDGE OVER MUD LICK CK  FROM: INT. OF ROUTE 1663 TO: INT. OF ROUTE 419 (0.4680 MI)  All funding obligated based on current allocations/estimate  Roanoke County  OLD CAVE SPR LN (1663)  RTE 1663 - RECONSTRUCT; DRAINAGE STRUCT/BRANCH MUD LICK CK  FROM: SOUTH INT. ROUTE 221 TO: INT. OF ROUTE 1662 (0.2830 MI)	
Secondary	15188	Roanoke County MCVITTY ROAD (1662) RTE 1662 - RECONSTRUCTION & REPLACE BRIDGE OVER MUD LICK CK FROM: INT. OF ROUTE 1663 TO: INT. OF ROUTE 419 (0.4680 MI) All funding obligated based on current allocations/estimate Roanoke County OLD CAVE SPR LN (1663) RTE 1663 - RECONSTRUCT; DRAINAGE STRUCT/BRANCH MUD LICK CK FROM: SOUTH INT. ROUTE 221 TO: INT. OF ROUTE 1662 (0.2830 MI) All funding obligated based on current allocations/estimate	\$2,869,476
·		Roanoke County  MCVITTY ROAD (1662)  RTE 1662 - RECONSTRUCTION & REPLACE BRIDGE OVER MUD LICK CK  FROM: INT. OF ROUTE 1663 TO: INT. OF ROUTE 419 (0.4680 MI)  All funding obligated based on current allocations/estimate  Roanoke County  OLD CAVE SPR LN (1663)  RTE 1663 - RECONSTRUCT; DRAINAGE STRUCT/BRANCH MUD LICK CK  FROM: SOUTH INT. ROUTE 221 TO: INT. OF ROUTE 1662 (0.2830 MI)  All funding obligated based on current allocations/estimate  Roanoke  HERSHBERGER RD. (U000)	
Secondary	15188	Roanoke County  MCVITTY ROAD (1662)  RTE 1662 - RECONSTRUCTION & REPLACE BRIDGE OVER MUD LICK CK  FROM: INT. OF ROUTE 1663 TO: INT. OF ROUTE 419 (0.4680 MI)  All funding obligated based on current allocations/estimate  Roanoke County  OLD CAVE SPR LN (1663)  RTE 1663 - RECONSTRUCT; DRAINAGE STRUCT/BRANCH MUD LICK CK  FROM: SOUTH INT. ROUTE 221 TO: INT. OF ROUTE 1662 (0.2830 MI)  All funding obligated based on current allocations/estimate  Roanoke  HERSHBERGER RD. (U000)  RTE. U000 - CORRIDOR IMPROVEMENTS ON HERSHBERGER ROAD	\$2,869,476
Secondary Urban	15188 80558	Roanoke County  MCVITTY ROAD (1662)  RTE 1662 - RECONSTRUCTION & REPLACE BRIDGE OVER MUD LICK CK  FROM: INT. OF ROUTE 1663 TO: INT. OF ROUTE 419 (0.4680 MI)  All funding obligated based on current allocations/estimate  Roanoke County  OLD CAVE SPR LN (1663)  RTE 1663 - RECONSTRUCT; DRAINAGE STRUCT/BRANCH MUD LICK CK  FROM: SOUTH INT. ROUTE 221 TO: INT. OF ROUTE 1662 (0.2830 MI)  All funding obligated based on current allocations/estimate  Roanoke  HERSHBERGER RD. (U000)  RTE. U000 - CORRIDOR IMPROVEMENTS ON HERSHBERGER ROAD  FROM: Cove Road TO: Rutgers St.	\$2,869,476 \$1,175,425
Secondary	15188	Roanoke County  MCVITTY ROAD (1662)  RTE 1662 - RECONSTRUCTION & REPLACE BRIDGE OVER MUD LICK CK  FROM: INT. OF ROUTE 1663 TO: INT. OF ROUTE 419 (0.4680 MI)  All funding obligated based on current allocations/estimate  Roanoke County  OLD CAVE SPR LN (1663)  RTE 1663 - RECONSTRUCT; DRAINAGE STRUCT/BRANCH MUD LICK CK  FROM: SOUTH INT. ROUTE 221 TO: INT. OF ROUTE 1662 (0.2830 MI)  All funding obligated based on current allocations/estimate  Roanoke  HERSHBERGER RD. (U000)  RTE. U000 - CORRIDOR IMPROVEMENTS ON HERSHBERGER ROAD  FROM: Cove Road TO: Rutgers St.	\$2,869,476
Secondary Urban	15188 80558	Roanoke County  MCVITTY ROAD (1662)  RTE 1662 - RECONSTRUCTION & REPLACE BRIDGE OVER MUD LICK CK  FROM: INT. OF ROUTE 1663 TO: INT. OF ROUTE 419 (0.4680 MI)  All funding obligated based on current allocations/estimate  Roanoke County  OLD CAVE SPR LN (1663)  RTE 1663 - RECONSTRUCT; DRAINAGE STRUCT/BRANCH MUD LICK CK  FROM: SOUTH INT. ROUTE 221 TO: INT. OF ROUTE 1662 (0.2830 MI)  All funding obligated based on current allocations/estimate  Roanoke  HERSHBERGER RD. (U000)  RTE. U000 - CORRIDOR IMPROVEMENTS ON HERSHBERGER ROAD  FROM: Cove Road TO: Rutgers St.	\$2,869,476 \$1,175,425

# Appendix A

#### Projects by Grouping

Urban	95178	Roanoke	ORANGE AVE. (0460)	\$438,900
		US 460/ Blue Hills E/WB	` ,	, ,
		FROM: US460 @ Blue H	HillsDr & TO: Mexico Way (0.2500 MI)	
Urban	71741	Roanoke	RIVERLAND ROAD (0116)	\$7,991,814
		RIVERLAND ROAD - IN	TERSECTION IMPROVEMENT	
		FROM: 0.021 Mi. West of	of Int. with Garden City Blvd. TO: 0.161 Mi. East of Int. with Bennington Street (0	.3320 MI)
Urban	97199	Salem	4TH ST., 3RD ST, VIRGINIA AND WALNUT (0000)	\$56,989
		Salem - SRTS - Lewis M	S - Sidewalks	
		FROM: 4th and S Colleg	e Ave TO: 4th and Delaware St (0.1090 MI)	
		Child UPC linked to UPC	81509	
Urban	8753	Salem	EAST MAIN STREET (0460)	\$38,217,193
		RTE 460 - WIDEN TO 3	LANES WITH CURB & SIDEWALK	
		FROM: ROUTE 311 - TH	HOMPSON MEMORIAL BLVD TO: 0.05 MILE EAST INTERSECTION KESSLER	MILL ROAD (1.2300
		All funding obligated bas	ed on current allocations/estimate	
Urban	105213	Vinton	WALNUT AVE (U000)	\$100,000
		Rte.U000 - Walnut Ave F	Ph. I - SW, Stripe, Xwalks & Landscape	
		FROM: 5th St. TO: W. Le	ee Ave.	
		Chld UPC		
Urban	93160	Vinton	WALNUT AVE. (0000)	\$2,334,931
Orbari		Rte 11000 - Walnut Ave	Int. Improvement at 8th St.	
O.Daii		rtto. 0000 Vvairiat / tvo.		
o i sui i		FROM: at 8th TO: Stree	t	

Construction : Safety/ITS/Operational Improvements Total

\$187,981,129

# Appendix A

#### Projects by Grouping

System	UPC	Jurisdiction / Name / Description	Street (Route)	Estimate
Enhancement	105206	Salem	APPERSON DRIVE (0000)	\$657,000
		Apperson Dr Rte. 11 Bridge - Sidewalk	Expansion (Ph 4 RRG)	
		FROM: East Riverside Drive TO: Elect Child UPC	ric Road Rte. 419 (0.0600 MI)	
Enhancement	103345	Roanoke	MEMORIAL AVE (0003)	\$0
		RR Grnwy-Bike/Ped b/t Vic Thomas/G	hent Hill Parks	
		FROM: Vic Thomas Park TO: Ghent H Child UPC	Hill Park (0.2500 MI)	
Enhancement	103592	Roanoke	0500	\$500,000
		Virginian Railway Station Restoration F	Phase 2	
		FROM: Virginian Railway Station TO: Child UPC	Virginian Railway Station	
Enhancement	101838	Salem	ROANOKE RIVER GREENWAY (EN00)	\$0
		Bridge on Phase 3A_City of Salem Ro	anoke River Greenway	
		FROM: approximately 1200' E. Mill Lar Child project	ne TO: Eddy St.	
Enhancement	91191	Roanoke County	EN08	\$6,824,090
		Rnke River Grnwy - City of Roanoke to	b Blue Ridge Parkway	
Enhancement	97171	Roanoke County	EN08	\$6,489,926

EN97

PLANTATION ROAD (RT. 115) (EN12)

APPALACHIAN TRAIL AND US BIKE RTE 76 (0076)

Roanoke Co, Roanoke River Grnway, Green Hilll Pk to Mill Ln

Roanoke Co., Plantation Road Streetscape Improvements FROM: Interstate 81 TO: Williamson Road (Route 11) (0.9500 MI)

Low Water Bridge for HRB Trail near Int. Rtes. 419 and 311

FROM: AT AND RTE 76 TO: AT AND RTE 76 (10.0000 MI)

BOTETOURT AND ROANOKE CO GREENWAY CONNECTIVITY STUDY

Child project linked to UPC 17578

103607 Roanoke County

103495 Roanoke County

105021 Botetourt County

Enhancement

Enhancement

Miscellaneous

\$5,297,128

\$287,977

\$85,000

# Appendix A

# Projects by Grouping

Miscellaneous	105017		GLADE/TINKER CREEK (GNWY)	\$1,800,000
		Glade/Tinker Creek Greenway Bridge		
		FROM: Vinton TO: Vinton		
Miscellaneous	105015	Roanoke	ROANOKE CITY (MMTS)	\$300,000
		Downtown Roanoke Multimodal Transpo	ortation Study	
		FROM: Roanoke TO: Roanoke	Handling to the standard	
Miscellaneous	105020	All funding obligated based on current a Roanoke	TINKER CREEK GREENWAY (TCGW)	\$250,000
Miscellarieous	103020	Tinker Creek Greenway Corridor Planni	` ,	Ψ230,000
		FROM: Roanoke TO: Roanoke	ing olday	
Miscellaneous	102769	Roanoke	ROANOKE RIVER GREENWAY (U000)	\$5,863,800
		ROANOKE RIVER GREENWAY (Aeria	l Way Dr to Salem) - FY13 RS	
		FROM: Aerial Way Drive TO: SALEM C	CITY LIMITS (1.0000 MI)	
Primary	78217	Roanoke	EN05	\$760,000
		REHABILITATION OF VIRGINIAN RAIL	LWAY STATION	
		Parent UPC link to UPC 103592		
Primary	99143	Roanoke County	RRP0	\$150,000
		Roanoke River Parkway Environmental	Remediation	
		FROM: Blue Ridge Parkway (0.24 Mi N	Rte. 618 Underpass) TO: 1.80 Mi. E. Blue Ridge Parkway (1.8000 MI)	
Rail	105014	Salem District-wide	FREIGHT INTERMODAL STUDY (0081)	\$200,000
		Impacts of Freight Intermodal Center-Tr	rans & Econ-Study	
		FROM: Roanoke TO: Roanoke		
Urban	72180	Roanoke	EN03	\$2,953,449
		CITY OF ROANOKE - ROANOKE RIVE	ER GREENWAY	
		WITHIN THE CITY OF ROANOKE LIM	ITS	
		Parent UPC linked to UPC 103345		
Urban	72658	Roanoke County	SBVA	\$1,242,625
		Mason Creek Greenway - Phase 1 of a		
		FROM: Roanoke Boulevard TO: Lynch	burg Turnpike (0.9800 MI)	
Urban	56409	Salem	EN00	\$1,950,763
		CITY OF SALEM - CONSTRUCTION O		
		FROM: Western limits of Green Hill Par Parent UPC linked to Child UPCs 1018;	k, Roanoke County TO: Eastern corporate limits of City of Salem (7.0000 38 & 105206	MI)
	=	han a man ant/Drawns (Nam Traditional Tatal		<b>POF C44 7FO</b>

Construction: Transportation Enhancement/Byway/Non-Traditional Total

# Appendix A

Projects by Grouping

System	UPC	Jurisdiction / Name / Description	Street (Route)	Estimate
Miscellaneous	T14722	Salem District-wide	0000	\$0
		STIP-MN Salem: Preventive MN and St	vstem Preservation	

Maintenance : Preventive Maintenance and System Preservation Total

\$0

#### **Maintenance : Preventive Maintenance for Bridges**

System	UPC	Jurisdiction / Name / Description	Street (Route)	Estimate
Miscellaneous	T14721	Salem District-wide	0000	\$0
		STIP-MN Salem: Preventive MN for Bridges		

Maintenance: Preventive Maintenance for Bridges Total

\$0

#### **Maintenance : Traffic and Safety Operations**

System	UPC	Jurisdiction / Name / Description	Street (Route)	Estimate
Miscellaneous	T14720	Salem District-wide	0000	\$0
		STIP-MN Salem: Traffic and Safety Op	erations	

Maintenance : Traffic and Safety Operations Total

\$0

#### **Roanoke MPO Total**

\$325,681,775

# Appendix A

## Projects by Grouping

System	UPC	Jurisdiction / Name / Description	Street (Route)	Estimate
nterstate	97577	Botetourt County	0081	\$4,622,664
		Rte 81 - NBL Bridge Replace over Rte	11 STR #3212	
		FROM: 4.11 Mi. Rte. 614 TO: 1.23 Mi.	Rockbridge Co. Line	
nterstate	97560	Roanoke County	0081	\$10,497,749
		Rte I-81 NBL Bridge Replace. over Rte	581 SW & NW Ramps	
		FROM: Route 81 NBL Bridge Replacen	nent Str. #2018 TO: over Route 581 NW & SW Ramps	
nterstate	97576	Roanoke County	0081	\$6,256,011
		RTE 81 SBL - Bridge Replace over Rte	e. 112 Wildwood STR#14865	
		FROM: south of Route 112 Wildwood E	Bridge TO: north of Route 112 Wildwood Bridge	
Interstate	97578	Roanoke County	0081	\$3,504,624
		RTE 81 NBL - Bridge Replace over Rte	e 642 Alleghany STR#14867	
		FROM: south of bridge over Rte 642 Al	leghany Drive TO: north of bridge over Rte 642 Alleghany Drive	
Primary	77300	Botetourt County	0011	\$4,666,065
		RTE 11 - REPLACE STRUCTURE OV	ER TINKER CREEK (STR#1012)	
		0.15 MILE EAST ROUTE 1039 (0.070)	0 MI)	
Primary	77302	Botetourt County	0011	\$3,992,457
		RTE 11 - REPLACE STRUCTURE OV	ER TINKER CREEK (STR# 1013)	
		0.38 MILE EAST ROUTE 822 (0.0800	MI)	
Primary	78329	Botetourt County	LEE HIGHWAY (0011)	\$3,341,324
		RTE. 11 - BRIDGE REPLACE. OVER I	FIRESTONE CREEK (STR.#1007)	
		FROM: 4.41 Mi. North of Troutville TO:	(0.89 Mi. N. Rte. 640 North) (0.1370 MI)	
Primary	77305	Roanoke County	0116	\$5,895,838
		RTE 116 - BRIDGE REPLACEMENT C	OVER BACK CREEK	
		0.10 MILE NORTH ROUTE 939		
Primary	103210	Botetourt County	0220	\$10,000,997
		RTE. 220 Corridor - Replace 6 Narrow	Structures	
		FROM: Rte. 870 (north of Eagle Rock)	TO: Alleghany Co. Line (12.1000 MI)	

# **Appendix A**Projects by Grouping

Primary	82193	Roanoke County 0220	\$12,985,497
Піпагу	02193	ROUTE 220 - BRIDGE OVER BACK CREEK - STRUCTURE #1039	Ψ12,905,497
		FROM: 4.45 MI ROUTE 419 TO: 3.68 MI FRANKLIN COUNTY LINE	
	0.4700		00 700 100
Primary	94726	Roanoke County 0221	\$3,726,138
		BRIDGE REPLACEMENT - RTE. 221 OVER MARTINS CREEK	
		0.01 mi S. Int Rte 696	
Secondary	62650	Bedford County HARDY FORD BRIDGE (0634)	\$8,913,977
		RTE 634 - HARDY FORD BRDG REPLACEMENT (SMITH MOUNTAIN LAKE)	
		FROM: AT FRANKLIN/BEDFORD COUNTY LINE TO: (GOES WITH IDS 58885 & 58890)	
Secondary	103930	Botetourt County 1533	\$80,411
		ARRA-C Salem District Culvert Replacements - Botetourt Co.	
		FROM: 0.03 Mi. East of Route 1532 TO: 0.03 Mi. West of Route 1534 (0.0500 MI)	
		Child UPC linked to UPC 103931	
Secondary	103931	Botetourt County 1533	\$181,022
		ARRA Salem District Culvert Replacements - Botetourt Co.	
		FROM: 0.03 Mi. East of Rte. 1532 TO: 0.03 Mi. West of Rte. 1534 (0.0500 MI)	
		Parent UPC linked to 103930	
Secondary	52803	Botetourt County CATAWBA RD (0779)	\$8,012,776
		RTE 779 - INT IMPROVEMENTS & BRIDGE OVER AMSTERDAM CREEK	
		FROM: 0.169 MILE EAST ROUTE 672 EAST TO: 0.236 MILE WEST ROUTE 672 EAST (0.4213 MI)	
Secondary	90086	Botetourt County WEBSTER ROAD (0738)	\$5,026,945
		RTE. 738 - BRIDGE REPLACEMENT (STRS. 6142 & 6143)	
		FROM: Intersection Rte. 460 TO: 0.339 Mile East of Intersection 460 (0.3390 MI)	
Secondary	17221	Roanoke County CATAWBA CREEK RD (0779)	\$2,195,884
		RTE 779 - APPROACHES & BRIDGE OVER BRANCH OF CATAWBA CREEK	
		FROM: 0.09 MILE WEST ROUTE 320 TO: 0.08 MILE EAST ROUTE 320 (0.1670 MI)	
Secondary	92700	Salem District-wide 0000	\$103,357
		ARRA Salem District 2009 Design Build - Culverts	
		FROM: Districtwide TO: Districtwide	
		Waiting Financial Closure	

# **Appendix A**Projects by Grouping

Urban	78751	Salem	0011	\$4,657,075	
		RTE 11 (Colorado St.) E	RTE 11 (Colorado St.) Bridge Replacement over Roanoke River		
		COLORADO STREET (	OVER ROANOKE RIVER		
Urban	76677	Vinton	WALNUT AVENUE (U000)	\$3,428,077	
		replace bridge and appr	oaches over Glade Creek		
			st of 5th St. TO: 0.052 Miles East of 5th St. (0.1500 MI)		

Construction : Bridge Rehabilitation/Replacement/Reconstruction Total

\$102,088,888

#### **Construction : Safety/ITS/Operational Improvements**

System	UPC	Jurisdiction / Name / Description	Street (Route)	Estimate
Interstate	92691	Botetourt County	0081	\$18,973,279
		ARRA Botetourt I-81 Undersealing/Pav	ring/Guardrail Upgrades	
		FROM: Rte. 779 Bridge TO: Rte. 640 E	Bridge (9.6400 MI)	
		Parent UPC linked to UPC 103847		
Interstate	103847	Botetourt County	0081	\$1,400,000
		ARRA-C Botetourt I-81 Undersealing/P	Paving/Guardrail Upgrades	
		FROM: Rte 779 Bridge TO: Rte 460 bri	idge (9.6400 MI)	
		Child UPC linked to UPC 92691. All fu	inding obligated based on current allocations/estimate	
Interstate	104048	Botetourt County	0081	\$610,000
		FY13-14 VMS Installation: Interstate 8	1	
		FROM: NB at MM 147.5 TO: SB at MM	1 172.0	
Interstate	99542	Roanoke County	0081	\$1,608,244
		RTE. 81 - EXIT 140 Park 'N Ride Facili	ity Expansion	
		FROM: Exit 140 TO: off Rte. 1150 Edg	ebrook Rd.	
nterstate	104047	Roanoke County	INTERSTATE 81 (0081)	\$46,679
		I81 FY13-14 FIBER REDUNDANCY C	ONNECTION	
		FROM: Exit 140 TO: Exit 141 (1.0000	MI)	
		All funding obligated based on current	allocations/estimate	
Interstate	103828	Salem District-wide	INTERSTATE 81 (0081)	\$9,312,213
		I81 Pavement Rehabilitation		
		FROM: VARIOUS TO: VARIOUS (6.66	600 MI)	

# **Appendix A**Projects by Grouping

Interstate	104046	Salem District-wide INTERSTATE 77 (0081)	\$792,587
		RTES. 177 & 181 - FY14-15 REPLACE SIGNS	
		FROM: Interstate 77 TO: Interstate 81	
Interstate	94089	Roanoke 0581	\$19,446,796
		ARRA RTE. 581 - at Elm Ave. (Design-Build)	
		FROM: Exit Ramps accessing Elm Ave. TO: 0.016 Mi.W.WilliamsonRd0.045 Mi. E. 4TH ST., SE ON Parent UPC linked to UPC 97231	ELM AVE (0.2240 MI)
Interstate	97231	Roanoke 0581	\$3,443,137
		ARRA - C RTE. 581 - AT ELM AVE (DESIGN BUILD)	
		FROM: Exit Ramps accessing Elm Ave. TO: 0.016 Mi W WilliamsonRd0.045 MI. E 4th St., SE on Eln	n Ave. (0.2240 MI)
		Child UPC linked to 94089. All funding obligated based on current allocations/estimate	
Interstate	103689	Salem District-wide VARI	\$143,826
		FY13 Marking Task #5 - Salem District I81 & I77	
		FROM: Interstate 81 (MM 87.4 - 174.3) TO: Interstate 77 (MM 0 - 24.3)	
		All funding obligated based on current allocations/estimate	
Miscellaneous	102856	Roanoke GARDEN CITY BOULEVARD (0000)	\$1,050,000
		City of Roanoke - SRTS - Garden City ES - Sidewalks etc.	
		FROM: Yellow Mountain Road TO: Ivywood Street (0.4200 MI)	
Miscellaneous	105019	Roanoke VARIOUS (0000)	\$1,500,000
		Downtown Roanoke Signal Coordination	
		FROM: Roanoke TO: Roanoke	
Miscellaneous	105022	Roanoke VARIOUS (9999)	\$3,500,000
		STREET RESURFACING IN VARIOUS VITAL ARTERIALS	
		FROM: VARIOUS TO: VARIOUS (4.4100 MI)	
Miscellaneous	104672	Salem District-wide VARI	\$512,000
		VARI. RTES Install Flashing Yellow Arrows Districtiwde	
		FROM: various routes districtwide TO: various routes districtwide	
Primary	98386	Roanoke County FRANKLIN ROAD (0220)	\$332,336
		RTE. 220 - Replace Signal at Wal-mart	
		FROM: intersection of TO: Rte. 220 and Wal-mart	

# **Appendix A**Projects by Grouping

Primary	100660	Roanoke County ALT RTE 220 (CLOVERDALE RD) (0220)	\$50,564
		RTE 220A - Install Flashing Beacons on signs	
		FROM: Alt Rte 220 (Cloverdale Rd) TO: US 460 (Challenger Avenue NE)	
Primary	98390	Roanoke County ROUTE 221 (0221)	\$322,950
		RTE 221 Signal Upgrade at RTE 682	
		FROM: Route 221 TO: Route 682	
Primary	100656	Salem ROUTE 419 (0419)	\$543,201
		Construct sidewalk on west side of Route 419	
		FROM: Rotary Park TO: City Limits (0.4300 MI)	
Primary	100659	Roanoke ROUTE 460 (0460)	\$344,993
		RTE 460 - Upgrade Traffic Signal at 13th Street	
		FROM: Route 460 TO: 13th Street	
Secondary	15190	Roanoke County COTTON HILL RD (0688)	\$7,128,818
		RTE 688 - RECONSTRUCTION	
		FROM: 0.056 MILE SOUTH ROUTE 221 TO: 0.105 MILE SOUTH ROUTE 934 (0.6566 MI)	
Secondary	15187	Roanoke County MCVITTY ROAD (1662)	\$14,207,299
		RTE 1662 - RECONSTRUCTION & REPLACE BRIDGE OVER MUD LICK CK	
		FROM: INT. OF ROUTE 1663 TO: INT. OF ROUTE 419 (0.4680 MI)	
		All funding obligated based on current allocations/estimate	
Secondary	15188	Roanoke County OLD CAVE SPR LN (1663)	\$2,869,476
		RTE 1663 - RECONSTRUCT; DRAINAGE STRUCT/BRANCH MUD LICK CK	
		FROM: SOUTH INT. ROUTE 221 TO: INT. OF ROUTE 1662 (0.2830 MI)	
		All funding obligated based on current allocations/estimate	
Urban	80558	Roanoke HERSHBERGER RD. (U000)	\$1,175,425
		RTE. U000 - CORRIDOR IMPROVEMENTS ON HERSHBERGER ROAD	
		FROM: Cove Road TO: Rutgers St.	
Urban	80561	Roanoke ORANGE AVE. (U000)	\$49,527,479
		DEVELOP ORANGE AVENUE TO URBAN 6 LANES - PE ONLY	
		FROM: 0.006 MI. W. INT. 11TH ST., N.E. TO: 0.232 MI. E. INT. GUS W. NICKS BLVD., N.E. (1.1150 MI)	
		All funding obligated based on current allocations/estimate	

# Appendix A

#### Projects by Grouping

Urban	95178	Roanoke	ORANGE AVE. (0460)	\$438,900
		US 460/ Blue Hills E/WB I	LT Lanes and signal	
		FROM: US460 @ Blue Hi	llsDr & TO: Mexico Way (0.2500 MI)	
Urban	71741	Roanoke	RIVERLAND ROAD (0116)	\$7,991,814
		RIVERLAND ROAD - INT	ERSECTION IMPROVEMENT	
		FROM: 0.021 Mi. West of	Int. with Garden City Blvd. TO: 0.161 Mi. East of Int. with Bennington Street (0.161 Mi. East of Int. with Bennington Street)	).3320 MI)
Urban	97199	Salem	4TH ST., 3RD ST, VIRGINIA AND WALNUT (0000)	\$56,989
		Salem - SRTS - Lewis MS	S - Sidewalks	
		FROM: 4th and S College	Ave TO: 4th and Delaware St (0.1090 MI)	
		Child UPC linked to UPC	81509	
Urban	8753	Salem	EAST MAIN STREET (0460)	\$38,217,193
		RTE 460 - WIDEN TO 3 L	ANES WITH CURB & SIDEWALK	
		FROM: ROUTE 311 - THO	OMPSON MEMORIAL BLVD TO: 0.05 MILE EAST INTERSECTION KESSLEF	R MILL ROAD (1.2300
		All funding obligated base	d on current allocations/estimate	
Urban	105213	Vinton	WALNUT AVE (U000)	\$100,000
		Rte.U000 - Walnut Ave Ph	n. I - SW, Stripe, Xwalks & Landscape	
		FROM: 5th St. TO: W. Lee	e Ave.	
		Chld UPC		
Urban	93160	Vinton	WALNUT AVE. (0000)	\$2,334,931
		Rte. U000 - Walnut Ave. I	nt. Improvement at 8th St.	
		FROM: at 8th TO: Street		
		Parent UPC linked to 105	0.40	

Construction : Safety/ITS/Operational Improvements Total

\$187,981,129

## Appendix A

## Projects by Grouping

Construction	: Transportation	Enhancement/By	Byway/Non-Traditional
--------------	------------------	----------------	-----------------------

System	UPC	Jurisdiction / Name / Description	Street (Route)	Estimate
Enhancement	105206	Salem	APPERSON DRIVE (0000)	\$657,000
		Apperson Dr Rte. 11 Bridge - Sidewalk	Expansion (Ph 4 RRG)	
		FROM: East Riverside Drive TO: Elect Child UPC	ric Road Rte. 419 (0.0600 MI)	
Enhancement	103345	Roanoke	MEMORIAL AVE (0003)	\$0
		RR Grnwy-Bike/Ped b/t Vic Thomas/G	hent Hill Parks	
		FROM: Vic Thomas Park TO: Ghent H Child UPC	lill Park (0.2500 MI)	
Enhancement	103592	Roanoke	0500	\$500,000
		Virginian Railway Station Restoration F	Phase 2	
		FROM: Virginian Railway Station TO: Child UPC	Virginian Railway Station	
Enhancement	101838	Salem	ROANOKE RIVER GREENWAY (EN00)	\$0
		Bridge on Phase 3A_City of Salem Roa	anoke River Greenway	
		FROM: approximately 1200' E. Mill Lar Child project	ne TO: Eddy St.	
Enhancement	91191	Roanoke County	EN08	\$6,824,090
		Rnke River Grnwy - City of Roanoke to	Blue Ridge Parkway	
Enhancement	97171	Roanoke County	EN08	\$6,489,926
		Roanoke Co, Roanoke River Grnway,	Green Hilll Pk to Mill Ln	
Enhancement	103607	Roanoke County	PLANTATION ROAD (RT. 115) (EN12)	\$5,297,128
		Roanoke Co., Plantation Road Streets	cape Improvements	
		FROM: Interstate 81 TO: Williamson R	Road (Route 11) (0.9500 MI)	
Enhancement	103495	Roanoke County	EN97	\$287,977
		Low Water Bridge for HRB Trail near Ir	nt. Rtes. 419 and 311	
		Child project linked to UPC 17578		
Miscellaneous	105021	Botetourt County	APPALACHIAN TRAIL AND US BIKE RTE 76 (0076)	\$85,000
		BOTETOURT AND ROANOKE CO GF	REENWAY CONNECTIVITY STUDY	
		FROM: AT AND RTE 76 TO: AT AND	RTE 76 (10.0000 MI)	

# Appendix A

#### Projects by Grouping

Miscellaneous	105017	Vinton Glade/Tinker Creek Greenway Bridge	GLADE/TINKER CREEK (GNWY)	\$1,800,000
		FROM: Vinton TO: Vinton		
Miscellaneous	105015	Roanoke	ROANOKE CITY (MMTS)	\$300,000
		Downtown Roanoke Multimodal Transpo	ortation Study	
		FROM: Roanoke TO: Roanoke		
Missellenseus	105020	All funding obligated based on current a Roanoke	TINKER CREEK GREENWAY (TCGW)	\$250,000
Miscellaneous	103020	Tinker Creek Greenway Corridor Plannin	,	\$250,000
		FROM: Roanoke TO: Roanoke	ig Study	
Miscellaneous	102769	Roanoke	ROANOKE RIVER GREENWAY (U000)	\$5,863,800
		ROANOKE RIVER GREENWAY (Aerial	Way Dr to Salem) - FY13 RS	
		FROM: Aerial Way Drive TO: SALEM C	ITY LIMITS (1.0000 MI)	
Primary	78217	Roanoke	EN05	\$760,000
		REHABILITATION OF VIRGINIAN RAIL	LWAY STATION	
		Parent UPC link to UPC 103592		
Primary	99143	Roanoke County	RRP0	\$150,000
		Roanoke River Parkway Environmental	Remediation	
		FROM: Blue Ridge Parkway (0.24 Mi N	Rte. 618 Underpass) TO: 1.80 Mi. E. Blue Ridge Parkway (1.8000 MI)	
Rail	105014	Salem District-wide	FREIGHT INTERMODAL STUDY (0081)	\$200,000
		Impacts of Freight Intermodal Center-Tr	ans & Econ-Study	
		FROM: Roanoke TO: Roanoke		
Urban	72180	Roanoke	EN03	\$2,953,449
		CITY OF ROANOKE - ROANOKE RIVE	R GREENWAY	
		WITHIN THE CITY OF ROANOKE LIMI	TS	
		Parent UPC linked to UPC 103345		
Urban	72658	Roanoke County	SBVA	\$1,242,625
		Mason Creek Greenway - Phase 1 of a		
		FROM: Roanoke Boulevard TO: Lynchi	burg Turnpike (0.9800 MI)	
Urban	56409	Salem	EN00	\$1,950,763
		CITY OF SALEM - CONSTRUCTION O	F 7 MILE BICYCLE/PEDESTRIAN	
		FROM: Western limits of Green Hill Part	k, Roanoke County TO: Eastern corporate limits of City of Salem (7.0000	MI)
		Parent UPC linked to Child UPCs 10183	38 & 105206	

## Appendix A

#### Projects by Grouping

Maintenance:	<b>Preventive</b>	Maintenance and	System	Preservation
manitonano.	1 1040111140	maniferialise and	Cystelli	i i coci vationi

System	UPC	Jurisdiction / Name / Description	Street (Route)	Estimate		
Miscellaneous	T14722	Salem District-wide	0000	\$0		
	STIP-MN Salem: Preventive MN and System Preservation					

Maintenance : Preventive Maintenance and System Preservation Total

\$0

#### **Maintenance : Preventive Maintenance for Bridges**

System	UPC	Jurisdiction / Name / Description	Street (Route)	Estimate
Miscellaneous	T14721	Salem District-wide	0000	\$0
		STIP-MN Salem: Preventive MN for Bridg	es	

Maintenance : Preventive Maintenance for Bridges Total

\$0

#### **Maintenance : Traffic and Safety Operations**


System	UPC	Jurisdiction / Name / Description	Street (Route)	Estimate
Miscellaneous	T14720	Salem District-wide	0000	\$0
		STIP-MN Salem: Traffic and Safety Opera	ations	

Maintenance: Traffic and Safety Operations Total

\$0

#### Roanoke MPO Total

\$325,681,775



MPO TIP Report 4/4/2014 10:45:36 AM

### **Roanoke MPO**

## Interstate Projects

UPC N	0	80056	SCOPE	Preliminary Engineering				
SYSTE	M	Interstate	JURISDICTION	Roanoke County		OVERSIGHT	NFO	
PROJE	CT	RTE 73 - ROANOKE	COUNTY - PARTIAL	PE ONLY	ADMIN BY	VDOT		
DESCF	RIPTION	I-73 - ROANOKE COUNTY						
PROGI	RAM NOTE	All funding obligated based on current allocations/estimate						
ROUTE	E/STREET	0073				TOTAL COST	\$423,485,834	
	FUND SOURCE		MATCH	FY15	FY16	FY17	FY18	
PE	Federal - SA	eral - SAFETEA-LU \$492,560		\$0	\$0	\$0	\$1,970,239	
MPO N	lote							

UPC NO	)	16596	SCOPE	Preliminary Engineering				
SYSTE	M	Interstate	JURISDICTION Salem District-wide		OVERSIGHT	FO		
PROJE(	CT	RTE 73 - PROPOSE	TE 73 - PROPOSED CORRIDOR LOCATION ALIGNMENT - PE ONLY ADMIN BY VDOT					
DESCR	IPTION	FROM: ROANOKE TO: NORTH CAROLINA STATE LINE						
ROUTE	/STREET	0073				TOTAL COST	\$10,000,000	
	FUND SOUR	RCE	MATCH	FY15	FY16	FY17	FY18	
PE	Federal - HF	ederal - HPD (\$5		(\$200,796)	\$0	\$0	\$0	
MPO Note								

UPC NO	)	75910	SCOPE	Relocation			
SYSTE	М	Interstate	JURISDICTION	Botetourt County		OVERSIGHT	FO
PROJE	СТ	Route 11,220,220A A	ccess Management F	Project at I-81 Exit 150	1	ADMIN BY	VDOT
DESCR	RIPTION	FROM: 0.30 MILE SO	OUTH OF ROUTE 22	0 TO: 0.60 MILE NOR	TH OF ROUTE 220 (	0.9000 MI)	
ROUTE	STREET	0081				TOTAL COST	\$46,749,850
	FUND SOU	RCE	MATCH	FY15	FY16	FY17	FY18
PE	Federal - Nh	ł	(\$901,800)	(\$3,607,200)	\$0	\$0	\$0
RW	Federal - AC	CONVERSION	\$0	\$4,387,306	\$0	\$0	\$0
CN	Federal - Nh	ł	\$896,796	\$3,587,185	\$0	\$0	\$0
	Federal - Nh	IPP	\$0	\$1,533,788	\$0	\$0	\$0
	Federal - ST	P/F	\$204,939	\$819,754	\$0	\$0	\$0
CN TO	CN TOTAL \$1,101,735			\$5,940,727	\$0	\$0	\$0
CN AC	CN AC Federal - AC		\$0	\$12,141,314	\$0	\$0	\$0
MPO N	ote			·	•		

UPC NO	)	16595	SCOPE	Reconstruction w/ Added Capacity				
SYSTEM	M	Interstate	JURISDICTION	Roanoke		OVERSIGHT	FO	
PROJEC	CT	RTE 581 - VALLEY \	IEW INTERCHANGE	PHASE II		ADMIN BY	VDOT	
DESCR	IPTION	FROM: 0.300 MI. S. I	ROUTE 101 (HERSHI	BERGER ROAD) TO:	1.560 MI. S. ROUTE	101 (HERSHBERGER	R ROAD) (1.2600 MI)	
ROUTE	/STREET	0581				TOTAL COST	\$63,909,490	
	FUND SOUP	RCE	MATCH	FY15	FY16	FY17	FY18	
PE	Federal - AC	CONVERSION	\$0	\$0	\$0	\$4,794,514	\$0	
PE AC	Federal - AC	,	\$0	\$4,794,514	\$0	\$0	\$0	
RW	Federal - AC	CONVERSION	\$0	\$0	\$396,861	\$0	\$0	
RW AC	AC Federal - AC		\$0	\$707,750	\$0	\$0	\$0	
CN	CN Federal - AC CONVERSION \$0		\$19,690,179	\$0	\$0	\$0		
MPO No	ote							

MPO TIP Report 4/4/2014 10:45:36 AM

### **Roanoke MPO**

## Primary Projects

UPC NO	)	17698	SCOPE	Reconstruction w/ Ad	lded Capacity		
SYSTE	М	Primary	JURISDICTION	Roanoke County		OVERSIGHT	NFO
PROJE	CT	RTE 11/460 - Widen	to 4-LN w/curb, gutter	r, and raised median		ADMIN BY	VDOT
DESCR	IPTION	FROM: .055 MI. E. O	F WCL SALEM TO: 0	JTE 830 (2.1880 MI)			
ROUTE	/STREET	W.MAIN ST. (0011)				TOTAL COST	\$43,632,785
	FUND SOURCE M		MATCH	FY15	FY16	FY17	FY18
PE	Federal - RS	STP	\$35,591	\$142,365	\$0	\$0	\$0
PE AC	Federal - AC	)	\$0	\$51,879	\$0	\$0	\$0
RW AC	Federal - AC		\$0	\$917,566	\$0	\$0	\$0
CN AC	C Federal - AC \$0		\$3,856,144	\$0	\$0	\$0	
MPO No	MPO Note				-		

UPC NO	)	98220	SCOPE	Preliminary Engineering				
SYSTEM	M	Primary	JURISDICTION	Roanoke County		OVERSIGHT	NFO	
PROJEC	CT	RTE. 115, Plantation	Rd Corridor Improver	nents	ADMIN BY	Locally		
DESCR	IPTION	FROM: I81 TO: Rte.1	1 (Williamson Road)	(0.9500 MI)				
ROUTE	/STREET	PLANTATION ROAD	(0115)			TOTAL COST	\$1,566,835	
	FUND SOUP	RCE	MATCH	FY15	FY16	FY17	FY18	
PE AC	Federal - AC	;	\$0	\$329,851	\$0	\$0	\$0	
CN AC Federal - AC \$			\$0	\$0	\$1,236,984	\$0	\$0	
MPO Note								

UPC NO	)	50006	SCOPE	Reconstruction w/ Ad	ded Capacity		
SYSTE	М	Primary	JURISDICTION	Roanoke County		OVERSIGHT	NFO
PROJE	СТ	RTE 221 - RECONS	TRUCT TO 4 LANES	- RW		ADMIN BY	VDOT
DESCR	RIPTION	FROM: 0.035 KILOM	ETER SOUTH ROUT	E 688 TO: 1.478 KILO	OMETER NORTH RO	OUTE 688 (1.5120 KM	)
ROUTE	STREET	0221				TOTAL COST	\$3,532,946
	FUND SOU	RCE	MATCH	FY15	FY16	FY17	FY18
RW	Federal - BF	2	\$14,379	\$57,516	\$0	\$0	\$0
	Federal - ST	P/F	\$4,246	\$16,983	\$0	\$0	\$0
RW TO	TAL		\$18,625	\$74,499	\$0	\$0	\$0
RW AC	/ AC Federal - AC		\$0	\$3,439,822	\$0	\$0	\$0
MPO N	ote						

UPC NO	95812	SCOPE	New Construction Roadway				
SYSTEM	Primary	JURISDICTION	Roanoke County		OVERSIGHT	NFO	
PROJECT	ARRA - Roanoke 221	Roanoke 221 Reconstruct to 4 Lanes (CN Phase only)  ADMIN BY					
DESCRIPTION	CRIPTION FROM: 0.035 Km. S. Rte. 688 TO: 1.478 Km. N. Rte. 688 (1.5120 KM)						
PROGRAM NOTE	All funding obligated l	based on current alloc	cations/estimate: Parei	nt UPC linked to UPC	96139		
ROUTE/STREET	0221				TOTAL COST	\$25,364,476	
FUND SOUR	RCE	MATCH	FY15	FY16	FY17	FY18	
		\$0	\$0	\$0	\$0	\$0	
MPO Note							

UPC N	0	96139	SCOPE	New Construction Ro	adway		
SYSTE	M	Primary	JURISDICTION	Roanoke County OVERSIGHT NFO			NFO
PROJE	CT	ARRA-C Roanoke 22	21 Reconstruct to 4 La	anes (CN Phase Only)	ADMIN BY	VDOT	
DESCF	RIPTION	FROM: 0.035 km. S. Rte. 688 TO: 1.478 km N. Rte. 688 (1.5120 KM)					
PROGR	RAM NOTE	Child UPC linked to UPC 95812					
ROUTE	E/STREET	0221				TOTAL COST	\$1,312,524
	FUND SOU	RCE	MATCH	FY15	FY16	FY17	FY18
CN	Other		\$0	(\$1,103,051)	\$0	\$0	\$0
MPO N	lote			=	-		

MPO TIP Report 4/4/2014 10:45:36 AM

### **Roanoke MPO**

#### Urban Projects

UPC NO		688	SCOPE	Reconstruction w/ Added Capacity						
SYSTEM		Urban	JURISDICTION	Roanoke		OVERSIGHT	NFO			
PROJECT		13TH STREET AND	HOLLINS ROAD			ADMIN BY	VDOT			
DESCRIPTION		FROM: JAMISON AVE TO: .08 MILE NORTH INT. ORANGE AVENUE (0.9790 MI)								
PROGRAM NOTE		All funding obligated based on current allocations/estimate								
ROUTE/STREET		13TH ST/ HOLLINS I	RD (U000)	TOTAL COST	\$56,523,233					
	FUND SOU	RCE	MATCH	FY15	FY16	FY17	FY18			
RW	Federal - EE	3	\$152,753	\$611,013	\$0	\$0	\$0			
MPO N	MPO Note									

UPC NO		52076	SCOPE	Reconstruction w/o Added Capacity					
SYSTEM		Urban	JURISDICTION	Salem		OVERSIGHT	NFO		
PROJECT		RTE 11 - APPERSOI	N DR - INTERSECTIO	ON IMPROVEMENTS	ADMIN BY	VDOT			
DESCRIPTION		AT ROUTE 419 (ELECTRIC ROAD) (0.3000 MI)							
ROUTE/STREET		APPERSON DRIVE (	(0011)	TOTAL COST	\$36,569,924				
	FUND SOUR	RCE	MATCH	FY15	FY16	FY17	FY18		
PE	Federal - BR		\$392,558	\$1,570,232	\$0	\$0	\$0		
PE AC	Federal - AC		\$0	\$1,158,016	\$0	\$0	\$0		
MPO No	ote								