

November 30, 2023

MEMORANDUM

TO: Members, Transportation Technical Committee

FROM: Tori Williams, Secretary to the Transportation Technical Committee

SUBJ: December 7, 2023 TTC Meeting/Agenda

The December meeting of the Transportation Technical Committee (TTC) will be held Thursday, December 7, 2023 at 1:30 p.m. at the Roanoke Valley-Alleghany Regional Commission office (Top Floor Conference Room), 313 Luck Avenue, SW, Roanoke, VA.

Please Note: RVARC's elevator is under maintenance and currently not in operation. Please contact Bryan Hill, RVARC's ADA Coordinator, at bhill@rvarc.org to request remote participation if you need ADA accommodations. We apologize for the inconvenience!

TTC AGENDA

| 1. | Welcome, Call to Order |
|----|---|
| 2. | Roll Call (including consideration of remote participation) |
| 3. | Action Requested: Approval of the Consent Agenda items: |
| 4. | Chair's Remarks |
| 5. | Development of Draft FY25-29/30 Surface Transportation Block |
| 6. | Recommendation on 2024 MAP-21 Safety Performance Measure Targets, p. 27 <i>Bryan Hill</i> ACTION REQUESTED: Action; voice vote |

TPO POLICY BOARD: Cities of Roanoke and Salem; Counties of Bedford, Botetourt, Montgomery and Roanoke; Town of Vinton; Greater Roanoke Transit Company (Valley Metro); Roanoke-Blacksburg Regional Airport; Virginia Department of Rail & Public Transportation; Virginia Department of Transportation



- 7. Other Business
- 8. Comments by TTC Members and/or Citizens
- 9. Adjournment (by 2:30 p.m.)



MINUTES

The November meeting of the Transportation Technical Committee was held on Thursday, November 9, 2023, at 1:30 p.m. at the Roanoke Valley-Alleghany Regional Commission, 313 Luck Avenue, SW, Roanoke, VA.

1. WELCOME, CALL TO ORDER

Chair Sexton called the meeting to order at 1:30 p.m.

2. ROLL CALL (including consideration of remote participation)

Interim Secretary Bryan Hill called the roll and stated a guorum was present.

VOTING MEMBERS PRESENT

Mariel Fowler County of Bedford Jonathan McCoy (via zoom) County of Botetourt County of Montgomery Brea Hopkins (via zoom) Megan Cronise County of Roanoke Nathan Grim County of Roanoke Wayne Leftwich City of Roanoke Dwayne D'Ardenne City of Roanoke Crystal Williams City of Salem Josh Pratt City of Salem Cody Sexton, Chair Town of Vinton

William Long Greater Roanoke Transit Company
Frank Maguire, Vice Chair Roanoke Valley Greenway Commission
Michael Gray Virginia Dept. of Transp. - Salem District
Witch Huber Virginia Dept. of Rail and Public Transp.

VOTING MEMBERS ABSENT

Nick Baker

Anita McMillan

Kyle Kotchou

Nathan Sanford

County of Botetourt

Town of Vinton

Roanoke-Blacksburg Regional Airport

Unified Human Serv. Transp. System

Others Present: Luke Pugh, City of Roanoke.

RVARC Staff Present: Bryan Hill, Alison Stinnette, Jonathan Stanton, Tori Williams, Elizabeth Elmore, and Virginia Mullen.

Chair Sexton reported that Mr. Jonathan McCoy, representing Botetourt County and Ms. Brea Hopkins, representing Montgomery County, requested to participate remotely in today's

TPO POLICY BOARD: Cities of Roanoke and Salem; Counties of Bedford, Botetourt, Montgomery and Roanoke; Town of Vinton; Greater Roanoke Transit Company (*Valley Metro*); Roanoke-Blacksburg Regional Airport; Virginia Department of Rail & Public Transportation; Virginia Department of Transportation

meeting of the Transportation Technical Committee under the "RVTPO Written Policy for Electronic Meeting Participation," allowing for remote participation under certain circumstances and a physical quorum is present. Both requests are due to personal matters: Mr. McCoy is traveling, and Ms. Hopkins has to attend another meeting after the TTC meeting.

<u>Motion</u>: by Michael Gray to approve both requests for remote participation; seconded by Wayne Leftwich.

TTC Action: Motion carried unanimously.

3. ACTION REQUESTED: APPROVAL OF CONSENT AGENDA ITEMS

The following consent agenda items were distributed:

- A. November 9, 2023 TTC Meeting Agenda
- B. Action on the October 12, 2023 TTC Minutes

<u>Motion</u>: by Crystal Williams to approve consent agenda items (A) and (B), as presented; seconded by Frank Maguire.

TTC Action: Motion carried unanimously.

4. CHAIR REMARKS

- Chair Sexton announced that the December TTC meeting will be held on December 7th at 1:30pm. at the Roanoke Valley-Alleghany Regional Commission office (Top Floor Conference Room), 313 Luck Avenue SW., Roanoke VA.
- Chair Sexton welcomed Mr. Mitch Huber, newest voting member, representing the Virginia Department of Rail and Public Transportation.

5. APPOINTMENT OF A NEW TTC SECRETARY

<u>Motion</u>: by Cody Sexton to appoint Mr. Tori Williams as Secretary of the Transportation Technical Committee; seconded by Frank Maguire.

TTC Action: Motion carried unanimously.

6. REVIEW OF EXISTING PROJECTS FOR THE SURFACE TRANSPORTATION BLOCK GRANT AND CARBON REDUCTION PROGRAM

- A. Background
- B. Project Sponsor Presentation of Additional STBG Funding Requests
- C. Staff Recommendation of Preliminary Priority List of Investments for Existing Projects

Ms. Stinnette reported that in fall 2023 staff initiated the process for receiving candidate project updates, funding requests, and updates to existing projects funded through the Surface Transportation Block Grant (STBG) and Carbon Reduction Program (CRP). A spreadsheet of current funding availability for the STBG and CRP programs and project updates was distributed with the agenda packet (pages 8 through 10). Ms. Stinnette also gave a PowerPoint presentation (included with the Minutes).

Five existing project sponsors have requested additional funding through the Surface Transportation Block Grant (STBG) and Carbon Reduction Program (CRP):

- Botetourt County Route 220 Superstreet and Access Management
- Requesting \$5,000,000 STBG funds for SMART SCALE leverage in Round 6.
- City of Roanoke Roanoke River Greenway Underhill
- Requesting \$11,758,000 STBG funds for construction funding.
- City of Roanoke Greenway Connection Riverland Road
- Requesting \$1,180,500 CRP funds for unforeseen utility relocations and increased construction prices.
- Roanoke County Roanoke River Greenway through Explore Park
- Requesting \$500,000 STBG or CRP funds based on recent bids for other greenway projects and anticipating a potential deficit in available funding for the project.
- Roanoke County Orange Market and Parking Lot Improvements
- Requesting \$1,500,000 STBG or CRP funds to complete the multimodal improvements that were removed from an adjacent SMART SCALE project.

Mr. Jonathan McCoy, Botetourt County; Mr. Luke Pugh, City of Roanoke and Ms. Megan Cronise, Roanoke County presented further details and information on the projects requesting additional funding.

Ms. Stinnette asked TTC members to come to a consensus and develop a priority funding scenario for the existing projects requesting additional funding. Ms. Stinnette noted that there are approximately \$19 million dollars in adjustment requests and roughly \$17mil - \$18 mil in new project requests compared to \$18 million in available funding.

Ms. Megan Cronise noted that one strategy is to first fund projects that are closer to construction. Mr. Gray commented that other things to consider are commitment to existing projects, TPO board priorities, and the use of funds as leverage for SMART SCALE.

Ms. Cronise ranked Roanoke County's projects to help with the prioritization process in the following order: Roanoke River Greenway through Explore Park; Route 419 Electric Road Safety and Streetscape Improvements, Grandin Road Extension to Keagy Road; Route 11/460/West Main Street at Dow Hollow Road Intersection Safety Improvements; Peters Creek Road at Williamson Road Intersection Improvements; Orange Market Parking Lot Improvements. Mr. Pratt noted the City of Salem has the Roanoke River Greenway – Apperson to Cook Connector Project. Mr. Pugh ranked the City of Roanoke's projects in the following order: Greenway Connection – Riverland Road; Roanoke River Greenway – Underhill.

Mr. Wayne Leftwich noted that folks may have a better idea after ranking the new projects. Mr. Williams asked for any suggestions on funding scenarios to be emailed to staff by the close business on November 27th.

7. <u>RECOMMENDATION ON AN AMENDMENT TO THE 2045 ROANOKE VALLEY</u> TRANSPORTATION PLAN

- A. Background
- B. Staff Recommendation of Draft Amendment

Mr. Hill presented the staff recommendation on an Amendment to the 2045 Roanoke Valley Transportation Plan (the PowerPoint presentation is included with the Minutes). The amendment is also described in detail in the previously distributed staff report (pages 11 through 12 of the agenda packet).

<u>Motion</u>: by Cody Sexton to recommend to the Policy Board the approval of the Amendment to the 2045 Roanoke Valley Transportation Plan, as presented; seconded by Megan Cronise.

TTC Action: Motion carried unanimously.

A 14-day public comment period began on Thursday, November 9th and will conclude on Wednesday, November 22nd. A public hearing on this amendment has been advertised and scheduled for the RVTPO Policy Board Meeting on December 14th.

8. RECOMMENDATION ON AN AMENDMENT TO THE FFY 2024-2027 TRANSPORTATION IMPROVEMENT PRGRAM

- A. Background
- B. Staff Recommendation of Draft Amendment

Mr. Hill presented the staff recommendation on an Amendment to the FFY2024-2027 Transportation Improvement Program (the PowerPoint presentation is included with the Minutes).

Mr. Hill clarified that the amendment includes the addition of a new rail project from the Virginia Public Rail Authority to the Funded Project list and the removal of a Paratransit Vehicle Project from Radar.

<u>Motion</u>: by Dwayne D'Ardenne to recommend to the Policy Board the approval of the Amendment to the FFY2024-2027 Transportation Improvement Program, as presented; seconded by Megan Cronise.

TTC Action: Motion carried unanimously.

9. OTHER BUSINESS

Mr. Williams commented that in light of the proposed changes to SMART SCALE that may create a new limit on the submission of applications, staff has started to review the prioritization process for RVARC and RVTPO submitted applications.

10. COMMENTS BY MEMBERS AND / OR CITIZENS

Chair Sexton wished everyone a happy Thanksgiving holiday.

11. ADJOURNMENT

The meeting was adjourned at 3:04 p.m.

Tori Williams

Secretary, Transportation Technical Committee



STBG and CRP Existing Project Updates and Requests

TTC Meeting November 9, 2023

Introduction

STBG and CRP Program Background (FHWA, VDOT)

TTC Process

- "During the bi-annual application process, a decision will be made regarding additional funding requests for existing projects before committing unallocated funds to new projects." Page 10
- "TTC Members will score all projects including their own applications; staff will administer the process and not score projects. The TTC will review scoring results and recommend multi-year project allocations." Page 11

Source: Project Development and Selection Procedures for Roanoke Valley Urbanized Area Suballocation Funding: STBG, CRP and TA Programs, Section 3.1 #7 and 4.1,

Timeline

November TTC Meeting

- Review of Available Funding
- Project Updates
- Projects Requesting
 Additional Funding
- Preliminary List of Project
 Recommendations
- Preview of New
 Candidate Projects

December TTC Meeting

- Review of New Candidate Projects
- Rankings of
 New Candidate
 Projects
- Recommendation
 of Existing and
 New Candidate
 Project Requests

December TPO Meeting

- Review of Available
 Funding
- Existing Project Updates and Requests for Additional Funding
- Rankings of New
 Candidate Projects
- Projects Requests

Current Funding Availability

| | Previous Allocation | FY25 | FY26 | FY27 | FY28 | FY29 | FY30 | Total |
|-------|------------------------|-----------|-----------|-------------|-------------|-------------|-------------|--------------|
| STBG | \$66,017 | \$278,319 | \$320,147 | \$1,458,817 | \$722,654 | \$5,611,078 | \$6,535,078 | \$14,992,110 |
| CRP | \$88,226 | \$572,462 | \$583,911 | \$595,589 | \$607,501 | \$619,651 | | \$3,067,340 |
| Total | \$154,243 | \$850,781 | \$904,058 | \$2,054,406 | \$1,330,155 | \$6,230,729 | \$6,535,078 | \$18,059,450 |

Existing Projects Requesting Additional Funding

| Locality | Project | Request |
|------------------|--|--|
| Botetourt County | Route 220 Superstreet and Access Management | STBG; \$5,000,000 Leverage for Round 6 SMART SCALE |
| City of Roanoke | Roanoke River Greenway – Underhill | STBG; \$11,758,000 |
| City of Roanoke | Greenway Connection – Riverland Road | CRP; \$1,180,500 |
| Roanoke County | Roanoke River Greenway through Explore Park | STBG or CRP; \$500,000 |
| Roanoke County | Orange Market Parking Lot Improvements | STBG or CRP; \$1,500,000 |

Existing Projects Requesting Additional Funding



Existing Projects Requesting Additional Funding



Existing Projects Requesting Additional Funding



East Roanoke River Greenway through Explore Park (UPC 113567)

Scope: 1.4-milelong greenway segment (10-footwide asphalt) through Explore Park to Rutrough Point.

East Roanoke River Greenway Segments Proposed Features //// National Park Service UPC 91191. Complete Existing Features Land Ownership UPC 113356. Construction 2023-2024 P Parking Western Virginia Water Authority UPC 110155, Construction 2023-2024 U.S. Department of the Interior UPC 113567, Construction 2023-2024 Roanoke Valley Resource Author 2018 UPC 91191 Alignment Waterbodies 2022 East Roanoke River Greenway Gap Jurisdiction Boundary East Roanoke River Greenway Overview Map

2

11/10/20

East Roanoke River Greenway through Explore Park

- **Project Status:** Roanoke County requested federal authorization to advertise the project for construction on October 19, 2023. It is anticipated that bids will be received in January 2024.
- Funding Status:
 - March 2018: RVTPO designated \$3,020,308 in STBG funding for the project.
 - April 2023: RVTPO designated an additional \$1,275,000 in CRP funding.
- Current Request: The Engineer's Estimate and available project funding are very close. Based upon recent construction bids obtained for neighboring greenway projects, Roanoke County would appreciate consideration of additional STBG or CRP funding to satisfy a potential project deficit to be able to award the project. If bids come in within the available project funds, the request will be withdrawn.

11

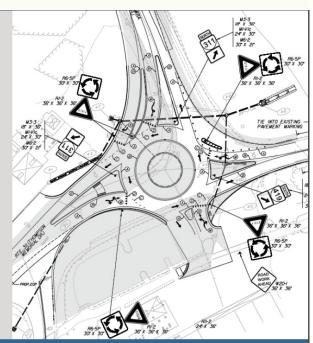
ROANOKE Virginia COUNTY

3

Orange Market Park and Ride/ Parking Lot Improvements

Route 311/419 Roundabout:

- Awarded \$1,957,000 in HB2 funding in 2016
- Insufficiently estimated and could not include:
 - · Park and Ride paving/striping
 - Creekside parking lot paving/striping
 - Pedestrian crosswalk across Thompson Memorial Drive





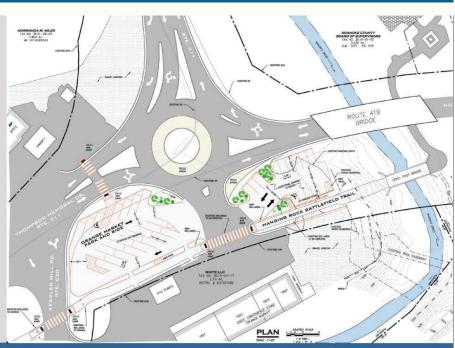
4

11/10/20

Orange Market Park and Ride/Parking Lot Improvements

Orange Market Park and Ride/Parking Lot:

- Awarded \$344,000 in STBG funding in 2020
- Intended to add on to the existing roundabout project to complete missing improvements, but later learned funding sources could not be mixed
- Must be a stand-alone project, which increases costs



ROANOKE Virginia Est. 1838

5

12

Orange Market Park and Ride/Parking Lot Improvements

Roundabout Construction:

- Completed Fall 2022
- Park and Ride remains an unimproved gravel surface with undefined access on two sides
- Creekside parking lot remains gravel
- Pedestrian crosswalk across Thompson Memorial Drive is unfinished





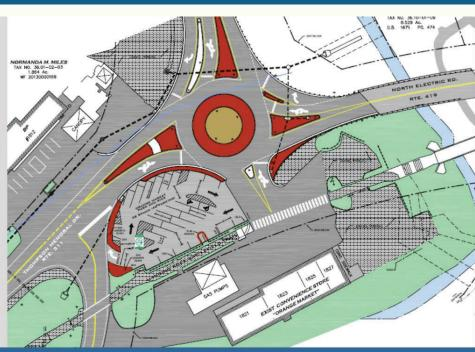
6

11/10/20

Orange Market Park and Ride/Parking Lot Improvements

Shuttle Stop:

- Awarded DRPT funding in 2023 to expand the McAfee Knob Trailhead Shuttle
- New stop at the Orange Market Park and Ride
- VDOT Salem Residency will add curbing to delineate a right-out only onto Kessler Mill Road to allow safe shuttle circulation through the lot



ROANOKE VIRGINIA COUNTY EST. 1838

7

13

Orange Market Park and Ride/Parking Lot Improvements

Request: VDOT estimates that an additional **\$1.5 million** will be needed to complete the standalone project with Preliminary Engineering and Construction phases. All improvements are proposed within the existing VDOT right-of-way.

History: Roanoke County has requested additional STBG funding in four update rounds since the initial project funding was awarded in 2020.

8



11/10/20

Discussion of Priorities

Staff is requesting the committee to come to a consensus and develop priority funding scenario for the existing projects requesting additional funding.

Review of Candidate Project Requests

| Locality | Project | Request |
|---------------------------------------|---|--|
| Roanoke County, City of Roanoke | Route 419/Electric Road Safety and Streetscape Improvements, Grandin Road Extension to Keagy Road | STBG or CRP; \$2,000,000 - \$5,000,000 |
| Roanoke County | Peters Creek Road at Williamson Road Intersection Improvements | STBG or CRP; \$2,000,000 - \$5,000,000 |
| Roanoke County | Route 11/460/West Main Street at Dow Hollow Road Intersection Safety Improvements | STBG or CRP; \$2,000,000 - \$5,000,000 |
| City of Salem | Roanoke River Greenway – Apperson to Cook Connector | STBG or CRP; \$1,615,259 |
| Town of Vinton | Vinyard Road Pedestrian Safety Improvement Project (PE Phase) | STBG; \$1,226,000 |

Questions?



astinnette@rvarc.org | (540) 343-4417



Recommendation on an Amendment to the 2045 Roanoke Valley Transportation Plan

November 9, 2023 TTC Meeting

Background

- 23 CFR 450.324 requires all MPOs to create a Metropolitan Transportation Plan (RVTP).
- 23 CFR 450.104 defines an amendment to a MTP as a revision that involves a major change to a project, to include
 - Addition or deletion of a project
 - · A major change in project cost
 - · A major change in project/project phase initiation dates
 - · A major change in design concept or design scope

Additional Items for Inclusion in Draft RVTP Amendment

| UPC | Project Name | Project Description |
|---------|--------------------------|---|
| GRT0001 | Operating Assistance | Operating assistance for all Valley Metro fixed route, SmartWay, |
| | | Express, Connector, and trolley services. |
| GRT0002 | Preventative Maintenance | Maintenance to keep vehicles/equipment running smoothly. |
| GRT0003 | Replacement Bus | Fixed-route buses and paratransit service vehicles utilized by RADAR |
| | | under contract to Valley Metro. |
| GRT0004 | Support Vehicles | These are vehicles used by supervisors, dispatch, maintenance, |
| | | admin, etc. that support the service but don't carry passengers. |
| GRT0005 | Bus Stop Enhancements | Bus stop amenities may include trashcans, lights, benches, or |
| | | shelters. The specific stops have not been identified. |
| GRT0006 | Construction Maintenance | A construction maintenance service lot designed for vehicles, |
| | Service Lot | equipment, and other maintenance related activities at Valley Metro. |
| GRT0007 | ADP Hardware | Purchase of Automated Data Processing software of administrative |
| | | purposes at Valley Metro. |
| GRT0008 | Shop Equipment | Equipment used to maintain buses and non-bus support vehicles. |
| GRT0009 | Electric Charging | Electric charging stations and equipment designed to accommodate |
| | Infrastructure | future electric bus purchases. |
| ROA0001 | Capital Assistance | Operating assistance for Via Transportation, Inc. under contract with |
| | | Roanoke County to provide on-demand transit services for Roanoke |
| | | County residents 70+ or of any age with a disability. |

Additional Item for Inclusion in Draft RVTP Amendment

Removal of RADAR Paratransit Vehicles Project from Priority Projects to Pursue and Funded Projects Lists

| UPC | Project Name | Project Description |
|---------|----------------------|---|
| RAD0001 | Paratransit Vehicles | Capital assistance to support transportation for people with disabilities in the City of Roanoke, City of Salem, and the Town of Vinton beyond the 3/4-mile area around fixed routes to destinations within those localities. |

Questions?



bhill@rvarc.org | (540) 343-4417



Recommendation on an Amendment to the FFY2024-2027 Transportation Improvement Program

November 9, 2023 TTC Meeting

Background

- 23 CFR 450.324 requires all MPOs to create a Transportation Improvement Program (TIP).
- 23 CFR 450.104 defines an amendment to a TIP as a revision that involves a major change to a project, to include
 - · Addition or deletion of a project
 - A major change in project cost
 - A major change in project/project phase initiation dates
 - · A major change in design concept or design scope

Additional Item for Inclusion in Draft TIP Amendment

Removal of Ungrouped Transit Project - RAD0001, Paratransit Vehicles

| UPC | Project Name | Project Description |
|---------|----------------------|---|
| RAD0001 | Paratransit Vehicles | Capital assistance to support transportation for people with disabilities in the City of Roanoke, City of Salem, and the Town of Vinton beyond the 3/4-mile area around fixed routes to destinations within those localities. |

Questions?



bhill@rvarc.org | (540) 343-4417



2024 Meeting Schedule of the Roanoke Valley Transportation Planning Organization Technical Committee (TTC)

Meetings of the Transportation Technical Committee are held on the 2nd Thursday of each month at 1:30 pm, unless otherwise notified. TTC meetings are held at the Roanoke Valley-Alleghany Regional Commission office (Top Floor Conference Room) located at 313 Luck Avenue, SW in downtown Roanoke.

2024 MEETING DATES

January 11, 2024

February 8, 2024

March 14, 2024

April 11, 2024

May 9, 2024

June 13, 2024

July 11, 2024

August 8, 2024

September 12, 2024

October 10, 2024

November 14, 2024

December 5, 2024 (rescheduled from December 12, 2024)

NOTES:

• TTC meeting information and agendas are available on the Roanoke Valley-Alleghany Regional Commission's website at <u>Full Calendar | RVARC</u>.



STAFF REPORT

TTC Meeting December 07, 2023

SUBJ: Development of Draft FY25-29/30 Surface Transportation Block Grant & Carbon Reduction Program Financial Plans

The information is a follow-up from the November TTC Meeting to facilitate discussion on the development of the Draft FY25-29/30 Surface Transportation Block Grant & Carbon Reduction Program Financial Plans.

a. Current Funding Availability

| | Previous | FY25 | FY26 | FY27 | FY28 | FY29 | FY30 | Total |
|-------|-----------|-----------|-----------|-------------|-------------|-------------|-------------|--------------|
| STBG | \$66,017 | \$278,319 | \$320,147 | \$1,458,817 | \$722,654 | \$5,611,078 | \$6,535,078 | \$14,992,110 |
| CRP | \$88,226 | \$572,462 | \$583,911 | \$595,589 | \$607,501 | \$619,651 | | \$3,067,340 |
| Total | \$154,243 | \$850,781 | \$904,058 | \$2,054,406 | \$1,330,155 | \$6,230,729 | \$6,535,078 | \$18,059,450 |

b. Additional Funding Requests for Existing Projects

| Project Name | Estimated Cost Requested | Funding Type |
|---|-----------------------------|--------------|
| Route 220 Superstreet and Access Management | \$5,000,000 for SMART SCALE | STBG |
| | Leverage | |
| Roanoke River Greenway – Underhill | \$11,758,000 | STBG |
| Greenway Connection – Riverland Road | \$1,180,500 | CRP |
| Roanoke River Greenway through Explore Park | \$500,000 | STBG or CRP |
| Orange Market and Parking Lot Improvements | \$1,500,000 | STBG or CRP |

c. Project Readiness

| Project Name | Status of Vendor/PE Consultant Acq. | Expected PE Initiated Date | Status of Design | Status of Environme ntal | Status of Right-of- Way | Expected Construct ion Ad Date | Expected Construction Completion Date |
|--|--|----------------------------|---------------------|--------------------------------|-------------------------------------|---|---------------------------------------|
| Route 220 Superstreet and Access Management | N/A | N/A | N/A | N/A | N/A | N/A | N/A |
| Roanoke River Greenway – Underhill | Under contract | 8/1/23 | Preparing Plans | Preparing NEPA Document | Begin ROW acquisition in 3+ months. | N/A | N/A |
| Greenway Connection – Riverland Road | Under contract | 3/1/23 | 60% Plans | NEPA Document Approved | Begin ROW acquisition in | | N/A |

| | | | | | the next 3 months | | |
|---|--|-----|--------------------|------------------------------|---------------------------------|----------|--------|
| Roanoke River Greenway through Explore Park | Under contract | N/A | Design complete | NEPA Document Approved | RW Certification Received | 11/20/23 | 1/1/26 |
| Orange Market Park and Ride/ Parking Lot Improvement | Awaiting additional funding to progress | N/A | N/A | N/A | N/A | N/A | N/A |

d. New Candidate Project Requests

| Project Name | Estimated Cost Requested | Funding Type | Overall Ranking |
|--|---|--------------|----------------------|
| Route 419/Electric Road | \$2,000,000-\$5,000,000 for | STBG or CRP | 1 (Both funding) |
| Safety and Streetscape | SMART SCALE Leverage | | |
| Improvements, Grandin Road | | | |
| Extension to Keagy Road | | | |
| Peters Creek Road at Williamson Road Intersection | \$2,000,000-\$5,000,000 for SMART SCALE Leverage | STBG or CRP | 3 (Both funding) |
| Improvements Roanoke River Greenway – Apperson to Cook Connector | \$1,615,259 | STBG or CRP | 2 (Both funding) |
| Vinyard Road Pedestrian Safety Improvement Project (PE Phase) | \$356,000 | STBG | 4 (STBG) |
| Route 11/460/West Main Street at Dow Hollow Road Intersection Safety Improvements | \$2,000,000-\$5,000,000 for SMART SCALE Leverage | STBG or CRP | 4 (CRP), 5 (STBG) |

e. New STBG and CRP Candidate Project Ranking Summary

| Application #1 - Route 419/Electric Road Safety and Streetscape Improvements, | | |
|--|-------------|-------|
| Grandin Road Extension to Keagy Road (\$2,000,000-\$5,000,000 | <u>STBG</u> | CRP |
| A. Regional Project Consideration | 9.4 | 6.975 |
| B. Support the Economic Vitality of the Metropolitan Area by Enabling Global Competitiveness, Productivity, and Efficiency | 4.5 | |
| C. Increase the Safety and Security of the Transportation System for Motorized and Non-motorized Users | 4.5 | 3.65 |
| D. Increase the Accessibility and Mobility of People and Freight | 4.6 | 3.65 |
| E. Protect and Enhance the Environment, Promote Energy Conservation, Improve Quality of Life, and Promote Consistency between Transportation Improvements and State/Local Planned Growth and Economic Development Patterns | 4.2 | 3.65 |
| F. Promote Efficient System Management and Operation | 4.1 | 3.05 |
| G. Emphasize the Preservation of the Existing Transportation System | 4.4 | 4.25 |
| H. Improve the Resiliency and Reliability of the Transportation System and Reduce or Mitigate Stormwater Impacts of Surface Transportation | 4.1 | 3.5 |
| I. Enhance Travel and Tourism | 3.5 | |
| J. Enhance Land Use Coordination | 4.8 | 3.95 |
| K. Demonstrate Project Readiness | 4.4 | 4.25 |
| L. Project Included in Previous Plans that had a Public Input Process Associated with the Plan | 4.45 | 4.05 |
| tio i idii | 7.70 | 1.00 |



| Total | 56.95 | 40.975 |
|----------|-------|--------|
| Rankings | • | 1 |

| Application #2 - Peters Creek Road at Williamson Road Intersection Improvements | | |
|--|-------------|--------|
| (\$2,000,000-\$5,000,000) | <u>STBG</u> | CRP |
| A. Regional Project Consideration | 8.3 | 6.275 |
| B. Support the Economic Vitality of the Metropolitan Area by Enabling Global | | |
| Competitiveness, Productivity, and Efficiency | 3.9 | |
| C. Increase the Safety and Security of the Transportation System for Motorized and | | |
| Non-motorized Users | 3.6 | 3.05 |
| D. Increase the Accessibility and Mobility of People and Freight | 3.7 | 3.25 |
| E. Protect and Enhance the Environment, Promote Energy Conservation, Improve | | |
| Quality of Life, and Promote Consistency between Transportation Improvements and | | |
| State/Local Planned Growth and Economic Development Patterns | 2.9 | 2.75 |
| F. Promote Efficient System Management and Operation | 5 | 3.75 |
| G. Emphasize the Preservation of the Existing Transportation System | 3.7 | 3.05 |
| H. Improve the Resiliency and Reliability of the Transportation System and Reduce or Mitigate Stormwater Impacts of Surface Transportation | 3.8 | 3.3 |
| I. Enhance Travel and Tourism | 2.8 | |
| J. Enhance Land Use Coordination | 2.9 | 2.35 |
| K. Demonstrate Project Readiness | 3.2 | 3.15 |
| L. Project Included in Previous Plans that had a Public Input Process Associated with | | |
| the Plan | 3.55 | 2.75 |
| Total | 47.35 | 33.675 |
| Rankings | | 3 |

| Application #3 - Roanoke River Greenway - Apperson to Cook Connector (\$1,615,259) | STBG | CRP |
|--|------|--------|
| A. Regional Project Consideration | 9 | 7.175 |
| B. Support the Economic Vitality of the Metropolitan Area by Enabling Global Competitiveness, Productivity, and Efficiency | 2.9 | |
| C. Increase the Safety and Security of the Transportation System for Motorized and | | |
| Non-motorized Users | 3.9 | 3.35 |
| D. Increase the Accessibility and Mobility of People and Freight | 3.8 | 3.25 |
| E. Protect and Enhance the Environment, Promote Energy Conservation, Improve Quality of Life, and Promote Consistency between Transportation Improvements and State/Local Planned Growth and Economic Development Patterns | 5.4 | 4.45 |
| F. Promote Efficient System Management and Operation | 2.8 | 2.55 |
| G. Emphasize the Preservation of the Existing Transportation System | 3.6 | 3.15 |
| H. Improve the Resiliency and Reliability of the Transportation System and Reduce or Mitigate Stormwater Impacts of Surface Transportation | 3.5 | 3 |
| I. Enhance Travel and Tourism | 5 | |
| J. Enhance Land Use Coordination | 4.6 | 4.05 |
| K. Demonstrate Project Readiness | 4.2 | 3.35 |
| L. Project Included in Previous Plans that had a Public Input Process Associated with | | |
| the Plan | 4.6 | 3.95 |
| Total | 53.3 | 38.275 |
| Rankings | | 2 |

| Application #4 -Vinyard Road Pedestrian Safety Improvement Project (PE Phase) | | |
|---|-------------|------------|
| (\$356,000) | <u>STBG</u> | <u>CRP</u> |
| A. Regional Project Consideration | 4.4 | |
| B. Support the Economic Vitality of the Metropolitan Area by Enabling Global Competitiveness, Productivity, and Efficiency | 2.7 | |
| C. Increase the Safety and Security of the Transportation System for Motorized and Non-motorized Users | 3.3 | |
| D. Increase the Accessibility and Mobility of People and Freight | 3.8 | |
| E. Protect and Enhance the Environment, Promote Energy Conservation, Improve Quality of Life, and Promote Consistency between Transportation Improvements and | | |
| State/Local Planned Growth and Economic Development Patterns | 4.2 | |
| F. Promote Efficient System Management and Operation | 2.5 | |
| G. Emphasize the Preservation of the Existing Transportation System | 4.2 | |
| H. Improve the Resiliency and Reliability of the Transportation System and Reduce or | | |
| Mitigate Stormwater Impacts of Surface Transportation | 3.8 | |
| I. Enhance Travel and Tourism | 4.3 | |
| J. Enhance Land Use Coordination | 3.8 | |
| K. Demonstrate Project Readiness | 4.9 | |
| L. Project Included in Previous Plans that had a Public Input Process Associated with | | |
| the Plan | 3.25 | |
| Total | 45.15 | |
| Rankings | 4 | |

| Application #5 - Route 11/460/West Main Street at Dow Hollow Road Intersection | | |
|---|-------------|--------|
| Safety Improvements (\$2,000,000-\$5,000,000) | <u>STBG</u> | CRP |
| A. Regional Project Consideration | 7.2 | 5.475 |
| B. Support the Economic Vitality of the Metropolitan Area by Enabling Global | | |
| Competitiveness, Productivity, and Efficiency | 3.5 | |
| C. Increase the Safety and Security of the Transportation System for Motorized and | | |
| Non-motorized Users | 3.7 | 2.95 |
| D. Increase the Accessibility and Mobility of People and Freight | 3.1 | 2.85 |
| E. Protect and Enhance the Environment, Promote Energy Conservation, Improve | | |
| Quality of Life, and Promote Consistency between Transportation Improvements and | | |
| State/Local Planned Growth and Economic Development Patterns | 2.3 | 2.15 |
| F. Promote Efficient System Management and Operation | 4.6 | 3.65 |
| G. Emphasize the Preservation of the Existing Transportation System | 2.8 | 2.55 |
| H. Improve the Resiliency and Reliability of the Transportation System and Reduce or | | |
| Mitigate Stormwater Impacts of Surface Transportation | 3.5 | 3.2 |
| I. Enhance Travel and Tourism | 3.4 | |
| J. Enhance Land Use Coordination | 2.9 | 2.65 |
| K. Demonstrate Project Readiness | 2.3 | 2.25 |
| L. Project Included in Previous Plans that had a Public Input Process Associated with | | |
| the Plan | 3.15 | 2.15 |
| Total | 42.45 | 29.875 |
| Rankings | 5 | 4 |

rvtpo.org

f. New and Existing STBG and CRP Project Funding Scenario Summary

| Sponsor | Project | Request | Scen | ario A | Scenario B | | Scenario B | | Scenario C | | Scenario D | | Scenario F | | cenario E Scenario F Scenario G | | | Scenario F | | Scenario G | | Ov | erall |
|--------------------------------------|--|--------------|-------------|-------------|-------------|-------------|-------------|-------------|-------------|-------------|-------------|-------------|-------------|-------------|---------------------------------|-------------|------|------------|--|------------|--|----|-------|
| эропзот | Project | Request | Scen | ano A | Scen | | Jeen | 1100 | Jeen | | Scen | 110 E | Scen | | Sceni | 11100 | | T | | | | | |
| Existing Projects | | | STBG | CRP | STBG | CRP | STBG | CRP | | | | | |
| Botetourt | Route 220 Superstreet/Access Management | \$5,000,000 | \$5,000,000 | | \$2,500,000 | | 5,000,000 | | | | | | \$5,000,000 | | \$5,000,000 | | 5 | | | | | | |
| City of Roanoke | Roanoke River Greenway - Underhill | \$11,758,000 | | | \$9,000,000 | | | | \$11,758,00 | | | | \$4,000,000 | | | | 3 | | | | | | |
| City of Roanoke | Greenway Connection - Riverland Road | \$1,180,500 | | \$1,180,500 | | \$1,000,000 | | \$1,180,500 | | \$1,180,500 | | \$1,180,500 | | \$1,180,500 | | \$1,180,500 | | 7 | | | | | |
| Roanoke County | Roanoke River Greenway through Explore Park | \$500,000 | | \$500,000 | \$500,000 | | \$500,000 | | \$500,000 | | \$500,000 | | \$500,000 | | \$500,000 | | 6 | 1 | | | | | |
| Roanoke County | Orange Market Parking Lot Improvements | \$1,500,000 | \$1,500,000 | | | \$1,500,000 | | \$1,500,000 | | | \$1,500,000 | | | \$500,000 | \$1,500,000 | | 3 | 3 | | | | | |
| New Projects | | | | | | | | | | | | | | | | | | | | | | | |
| City of Salem | Roanoke River Greenway - Apperson to Cook Connector | \$1,615,259 | \$1,615,259 | | \$1,615,259 | | | | | \$1,615,259 | | \$1,615,259 | | \$1,386,840 | | \$1,615,259 | 2 | 4 | | | | | |
| Town of Vinton | Vinyard Road Pedestrian Safety Improvement Project (PE Phase)* | \$356,000 | \$356,000 | | \$356,000 | | | \$356,000 | \$356,000 | | \$356,000 | | \$250,000 | | \$356,000 | | 6 | 1 | | | | | |
| Roanoke County/City of Roanoke | Route 419/Electric Road and Safety and Streetscape Improvements, Grandin Rd. Ext. to Keagy Rd. | \$2M to \$5M | \$2,000,000 | | | \$500,000 | \$3,150,000 | | \$2,378,110 | | \$5,000,000 | | \$1,000,000 | | \$2,500,000 | | 6 | 1 | | | | | |
| Roanoke County | Peters Creek Road at Williamson Road Intersection Improvements | \$2M to \$5M | \$2,000,000 | | \$500,000 | | \$3,150,000 | | | | \$5,000,000 | | \$3,242,110 | | | | 5 | | | | | | |
| Roanoke County | Route 11/460/West Main Street at Dow Hollow Road Intersection Safety Improvements | \$2M to \$5M | | \$1,386,840 | \$500,000 | | \$3,150,000 | | | | | | \$1,000,000 | | \$2,500,000 | | 4 | 1 | | | | | |
| | | Balance | \$2,52 | 0,851 | \$88 | ,191 | \$72 | ,950 | \$27: | 1,581 | \$2,90 | 7,691 | | | \$2,90 | 7,691 | 40 | 18 | | | | | |
| | | Subtotal | \$15,5 | 38,599 | \$17,9 | 71,259 | \$17,9 | 86,500 | \$17,7 | 87,869 | \$15,1 | 51,759 | \$18,0 | 59,450 | \$15,1 | 51,759 | | | | | | | |

TTC Action: No Action



rvtpo.org

STAFF REPORT

TTC Meeting December 7, 2023SUBJ: 2024 Safety Performance Measure Targets

At the January 25, 2018 RVTPO Policy Board meeting, five MAP-21 Safety Performance Measure Targets were first adopted and have been updated yearly since that time. The RVTPO Policy Board has historically chosen to adopt the same statewide (VDOT) annual goal percent reductions to set safety targets. Those targets relate to:

- number of fatalities;
- fatality rate;
- number of serious injuries
- serious injury rate; and
- the number of bicycle and pedestrian fatalities and serious injuries.

The proposed 2024 safety performance targets are based on the average five-year period of 2018 to 2022. Annual adoption is necessary given the need to include the next "out year" in the target range. Staff continues to support adoption of VDOT-established safety performance measure targets.

Future Target Annual Percent Reductions

| Target Description | *Statewide Annual Goal Percent Change |
|---|--|
| Number of Fatalities | 4.01% |
| Number of Serious Injuries | -0.48% |
| Number of Non-Motorized Fatalities and Serious Injuries | 2.21% |
| Vehicle Miles Traveled (VMT) | -0.32% |

^{*}A positive value represents an increase, and a negative value represents a reduction in five-year averages each year from 2022 to 2024.

Although a positive value represents an increase in the target and a negative value represents a decrease in the target, because targets are based on five-year averages, proposed targets may fluctuate in the opposite or counterintuitive direction.

2024 Safety Performance Targets

The following 2023 target values were calculated using the target annual percent reductions:

| Target Description | 2022 Actual Values* | Previous 2023 Target Value | Proposed 2024 Target Value |
|---|------------------------|-------------------------------|-------------------------------|
| Number of Fatalities | | 21 | 24 |
| Fatality Rate (per 100 million VMT) | | 0.973 | 1.226 |
| Number of Serious Injuries | 195 | 189 | 199 |
| Serious Injury Rate (per 100 million VMT) | 9.559 | 8.785 | 10.153 |
| Number of Non-Motorized Fatalities and Serious Injuries | | 19 | 22 |

^{*2022} Actual Values obtained from VDOT as available.

Staff recommends the continued adoption of VDOT Safety Performance Targets

TTC Action: Consideration of the VDOT 2024 Safety Performance Measure Targets.